# FOR E2CRE, LY, ED JAN 0 2 2020

### S3820 STATE OF IDAHO DEPARTMENT OF WATER RESOURCES

Ident, No. 91-8044

### **APPLICATION FOR PERMIT**

IDWR / NORTH

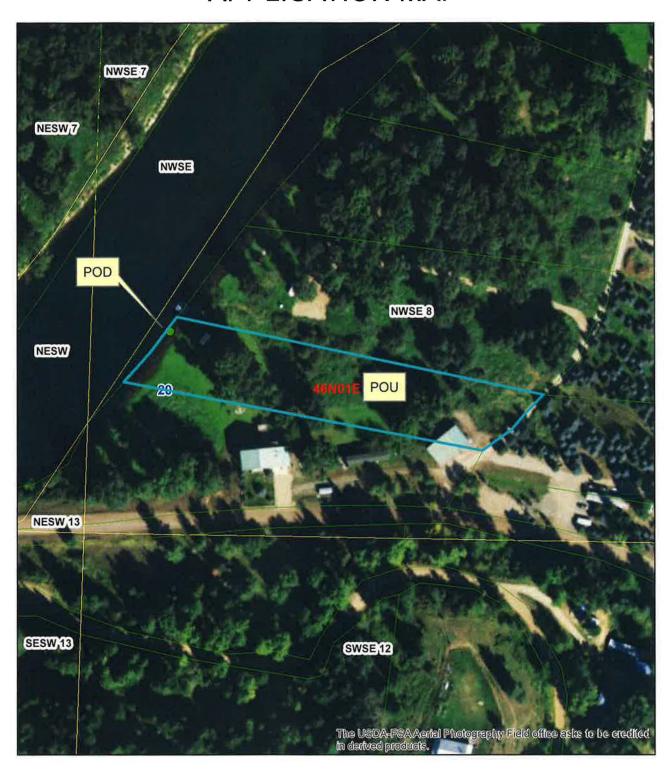
To appropriate the public waters of the State of Idaho

1.	Name of	f applic	ant(s)	Phone 208-790-1060											
	Mailing a	address	3665	Nam EVER	e connec	tor (chec	k one):	☐ and ☐ or ✓ a	nd/or	City COEUR D ALENE					
	State ID				ZIP	33815		Email	KLRUDDELL@YA	AHOO.COM					
2.	Name of	f repres	sentati	ve, if a	ny					Phone	one				
	Mailing a	address	S	_ City											
	State				ZIP			Email_	Email						
								on to the representa cant and copies to the		applicant C	)R				
								n for the applicant b r the applicant. Atta							
3.	Source	of wate	r supp	OEUR D	ALENE LAKE										
4.	Location	of poi	nt(s) of												
	Twp	Rge	Sec	Govt	1/4	1/4 1/4		County	Source		Local name or tag #				
	46N	01E	20	8		NW SE		BENEWAH	ST JOE RIV	/ER					
5.	Water will be used for the following purposes:  Amount 0.04 CFS for DOMESTIC purposes from 3/15 to 10/31 (both dates inclusting for purposes from purposes from to														
	Amount			_ to	o (both dates inclusive)										
	(cfs or acre-feet per year)  Amount for purposes from to (both dates inclusion (cfs or acre-feet per year)														
6.	Total qu	antity to	o be a	opropri	ated is	s (a) _	0.04	_ cubic feet per sec	cond (cfs) and/or (l	o)	_ acre-feet per year (af).				
7.	Proposed diverting works:														
	a. Describe type and size of devices used to divert water from the source.   1 HP ELECTRIC WATER PUMP														
	b. Height of storage dam feet; active reservoir capacity acre-feet; total reservoir capacity														
	acre-feet. If the reservoir will be filled more than once each year, describe the refill plan in item 12. For dams 10 feet or more in height AND having a storage capacity of 50 acre-feet or more, submit a separate Application														
	for Construction or Enlargement of a New or Existing Dam. Application required?  Yes  No														
	c. Proposed well diameter is inches; proposed depth of well is feet.														
	d. Is ground water with a temperature of greater than 85°F being sought?   Yes  No														
	e. If well is already drilled, when?; drilling firm														
				ng Permit No											
							F	For Department Use							
	ceived by	~ (VD				Date		Tim	e Pre	iminary che	1 1 0 0				
Fee	\$ 100	)	Red	ceipted	by 👠	100		Receipt No.	NOSS BOO	_ D	ate 1-2-20				


8.	Description of proposed uses (if irrigation only, go to item 9):																			
	a. Hydropower; show total feet of head and proposed capacity in kW.																			
	b. Stockwatering; list number and kind of livestock.																			
	c. Municipal; must complete and attach the Municipal Water Right Application Checklist.																			
	d. Domestic; show number of households 1 CAMPSITE																			
	e. Other; describe fully. DOMESTIC USE IS FOR EXTERNAL USE IRRIGATION UP TO 1/2 ACRE																			
	Description of allows of the second																			
9.	Description of place of use:																			
	<ul><li>a. If water is for irrigation, indicate acreage in each subdivision in the tabulation below.</li><li>b. If water is used for other purposes, place a symbol of the use (example: D for Domestic) in the corresponding place</li></ul>																			
	of use below. See instructions for standard symbols.															ing place				
	-			V 11100	uotio	10 101	Otani	adia o	<b>J</b> 11100											V
	TWP	RGE	SEC	NE				NW				SW			SE				TOTALS	
	46N	01E	20	NE	NW	SW	SE	NE	NW	SW	SE	NE	NW	SW	SE	NE	D	SW	SE	
	4011	UIE	20					-		-		-	-			-				
	_							-	_	-		-	-				GL8			
	Tota	al num	ber of	acres	to be	irriga	ted:													
	another source, or both, to irrigate your lawn, garden, and/or landscaping?																			
11.	a. Wh	o owns	s the p	ropert	y at th	ne poi	nt of o	diversi	on? A	PPLI	CAN									
	<ul> <li>a. Who owns the property at the point of diversion? APPLICANT</li> <li>b. Who owns the land to be irrigated or place of use? APPLICANT</li> </ul>																			
	c. If the property is owned by a person other than the applicant, describe the arrangement enabling the applicant to make this filing:																			
12	Descri	be vou	r propo	sal in	narra	tive fo	orm a	and pro	ovide	additi	onal e	explan	ation	for an	v of th	e iten	ns abo	ve A	ttach :	additional
-	pages			ADE				TO P												
	IRRIG				ACRE	Ξ,														
13.	Time r	equire	d for co	omple	tion o	f work	ks and	d appli	catior	of w	ater t	o prop	osed	benef	icial u	ıse is	_5	/ears (	minim	um 1 year).
14.																				ed point of
	diversi mile.	on, pla	ce of u	se, se	ection	#, tov	vnship	& rar	ige. T	he m	ap sc	ale sh	all not	be le	ss tha	in two	(2) in	ches e	equal	to one (1)
																				ny willful
mis	repres	entati	ens m	ade ir	1 this	appli	catio	n may	resu	lt in r	ejecti	on of	the a	pplica	tion	or ca	ncella	tion o	of an a	pproval.
4	5	K	416	td.	10	0														
Sigr	nature of	f Applic	ant	00							Sig	nature	of Ap	plican	t					
K	err	1	Lud	del	)															
Prin	t Name	(and tit	le, if ap	plicab	le)						Pri	nt Nan	ne (an	d title,	if appl	icable	)			


1 "

## **APPLICATION MAP**



### Legend









## State of Idaho DEPARTMENT OF WATER RESOURCES

Northern Region • 7600 N Mineral Drive, Suite 100 • Coeur D'Alene ID 83815-7763 Phone: (208) 762-2800 • Fax: (208) 762-2819

Website: idwr.idaho.gov . Email: northerninfo@idwr.idaho.gov

BRAD LITTLE
Governor

GARY SPACKMAN Director

January 7, 2020

BRENT RUDDELL KERRI RUDDELL 3665 EVERGREEN DR COEUR D ALENE, ID 83815-9018

Application For Permit No. 91-8044

### Dear Applicants:

The Department of Water Resources has received your water right application. Please refer to the number referenced above in all future correspondence regarding this application.

A legal notice of the application has been prepared and is scheduled for publication in the ST MARIES GAZETTE RECORD on 1/15/2020 and 1/22/2020. Protests to this application may be submitted for a period ending ten (10) days after the second publication.

If the application is protested, you will be sent a copy of each protest. All protests must be resolved before the application can be considered for approval. If the protest(s) cannot be resolved voluntarily, the Department will conduct a conference and/or hearing on the matter.

If the application is not protested, the Department will process your application and notify you of any action taken on the application. If your application is approved, the Department will send you a copy of the permit.

Please contact this office if you have any questions regarding the application.

Sincerely,

Tammy Alleman

Administrative Assistant

### Alleman, Tammy

From:

Alleman, Tammy

Sent:

Tuesday, January 7, 2020 1:26 PM

To:

'Chantilly.Higbee@deq.idaho.gov'; 'Anna.Moody@deq.idaho.gov'; 'Horsmon,Merritt';

'Mike Ahmer'; Skoro, Emily; Golden, Kala

Subject:

Request for Comments on Application for Permit 91-8044

**Attachments:** 

91-8044 Application for Permit.pdf

#### Dear Interested Agencies:

The Department of Water Resources is seeking written comment and/or recommendations from your agency regarding the above referenced Water Right application. You can find copies of the application attached to the email and also at: <a href="http://www.idwr.idaho.gov/apps/ExtSearch/WRAJSearch/WRADJSearch.aspx">http://www.idwr.idaho.gov/apps/ExtSearch/WRAJSearch/WRADJSearch.aspx</a>.

This office can publish notice of the application as soon as the initial review is completed; therefore, your prompt response to this request is appreciated. If your agency desires to formally protest the approval of the application, you may do so after the notice is published by filing a written protest along with a \$25.00 filing fee within 10 days after final publication. The deadline for comments on the application is February 3, 2020.

Please contact the Northern Region Office at (208) 762-2800 if you have any questions regarding the application.

Thank you,

Tammy

Tammy Alleman
Administrative Assistant
Idaho Department of Water Resources
Email: Tammy.Alleman@idwr.idaho.gov

Phone: (208) 762-2800 Fax (208) 762-2819

### **Alleman, Tammy**

From:

Alleman, Tammy

Sent:

Tuesday, January 7, 2020 1:11 PM

To:

'Jamie'

Subject:

Legal Notice for 91-8041 & 91-8044

Attachments:

Legal Notice for 91-8041 & 91-8044.doc

Please publish the enclosed legal notice in the <u>St. Maries Gazette Record</u> on the dates indicated <u>January 15<sup>th</sup> and January 22<sup>nd</sup>, 2020</u> (once a week for two consecutive weekly issues). If you cannot publish the notice on the proposed dates, please contact us immediately. Please send a proof once you have the article ready for print for our review.

An affidavit of publication must be submitted to the Department along with the publication bill. Please send the affidavit and bill to this office before **February 3, 2020**. Your cooperation is appreciated.

Thank you,

Tammy

Tammy Alleman Administrative Assistant Idaho Department of Water Resources Email: <u>Tammy.Alleman@idwr.idaho.gov</u>

Phone: (208) 762-2800 Fax (208) 762-2819 The following application(s) have been filed to appropriate the public waters of the State of Idaho:

91-8041

JACK M MC CALMANT

RAMONA J MC CALMANT

38576 FITNESS LN E

DAVENPORT, WA 99122-8564

Point of Diversion L7(NWNE)

S6 T46N R02W BENEWAH County

Source UNNAMED STREAM

Tributary SINKS

Use: FIRE PROTECTION STORAGE

01/01 to 12/31 1.6 AF

Use: RECREATION STORAGE

01/01 to 12/31 1.6 AF

Use: STOCKWATER FROM STORAGE

01/01 to 12/31 0.2 AF

Use: STOCKWATER STORAGE

01/01 to 12/31 0.2 AF

Use: WILDLIFE STORAGE

01/01 to 12/31 1.6 AF Total Diversion: 1.8 AF Date Filed: 11/29/2019

Place Of Use: FIRE PROTECTION STORAGE

T46N R02W S6 L7(NWNE)

Place Of Use: RECREATION STORAGE

T46N R02W S6

L7(NWNE)

Place Of Use: STOCKWATER STORAGE

T46N R02W S6 L7(NWNE)

Place Of Use: WILDLIFE STORAGE

T46N R02W S6 L7(NWNE)

Place Of Use: STOCKWATER FROM STORAGE

T46N R02W S6 L8(NENE) L7(NWNE) 91-8044 BRENT RUDDELL

KERRI RUDDELL

3665 EVERGREEN DR

**COEUR D ALENE, ID 83815-9018** 

Point of Diversion L8(NWSE)

S20 T46N R01E BENEWAH County Source ST JOE RIVER

Tributary COEUR D ALENE LAKE

Use: DOMESTIC
03/15 to 10/31 0.04 CFS
Total Diversion: 0.04 CFS
Date Filed: 1/2/2020
Place Of Use: DOMESTIC

T46N R01E S20 L8(NWSE)

Permits will be subject to all prior water rights. For additional information concerning the property location, contact Northern Region office at (208) 762-2800. Protests may be submitted based on the criteria of Idaho Code § 42-203A. Any protest against the approval of this application must be filed with the Director, Dept. of Water Resources, Northern Region, 7600 N MINERAL DR STE 100, COEUR D ALENE ID 83815-7763 together with a protest fee of \$25.00 for each application on or before 2/3/2020. The protestant must also send a copy of the protest to the applicant.

GARY SPACKMAN, Director

Published on 1/15/2020 and 1/22/2020