BEFORE THE DEPARTMENT OF WATER RESOURCES OF THE STATE OF IDAHO

FOR TEMPORARY	
WATER RIGHTS	34-20C & 34-2421A

ORDER AUTHORIZING TEMPORARY CHANGE

TC-34-96



WHEREAS, a drought emergency has been declared for Butte and Custer Counties to allow administrative actions to lessen the severe impacts of the drought conditions in the county; and

WHEREAS, section 42-222A, Idaho Code, provides that upon declaration of a drought emergency, the director of the Department of Water Resources ("Department") is authorized to allow temporary changes in the point of diversion, the place of use, and the purposes of use for valid existing water rights or temporary exchanges of water authorized under water rights when the director determines that such changes can be accomplished in accordance with the provisions of section 42-222A, Idaho Code; and

WHEREAS, on July 1, 2013, Lynn Metcalf submitted the attached Temporary Change Application TC-34-96 to the Department; and

WHEREAS, the Department has reviewed the application and has determined the application can be approved with certain conditions;

ORDER

IT IS HEREBY ORDERED that the application is APPROVED subject to the following conditions:

- 1. Diversion and use of the changed portion of right no(s). 34-20C and 34-2421A is authorized only at the points of diversion and place of use described on the application.
- 2. This temporary Change approval does not authorize construction of a new well as a point of diversion.
- 3. The applicant assumes all risk of curtailment or mitigation should the diversion and use of water under the temporary change approval cause injury to other water rights, constitute an enlargement in use of the original right, be inconsistent with the conservation of water resources within the state of Idaho, or not be in the local public interest.
- 4. This temporary change approval may only be used to provide a replacement water supply to lands or other uses that normally have a full water supply, except for the drought conditions. This temporary change approval may not be used to provide water for new development or to allow expansion of the use of water under existing water rights.

ORDER AUTHORIZING TEMPORARY CHANGE

TC-34-96

- 5. Right(s) 34-20C and 34-2421A are limited to a total combined diversion rate of 1.60 cfs and to the irrigation of a combined total of 77 acres in a single irrigation season. Right no. 34-2421A is limited to the irrigation of 76 acres in a single irrigation season.
- This temporary approval does not authorize the use of diversion works or a delivery system owned by or managed by a corporation or an irrigation district without the written consent of such corporation or irrigation district.
- 7. The applicants agree to hold the director and the state of Idaho harmless from all liability on account of the diversion and use of water under this temporary change approval.
- 8. This temporary change does not grant any right-of-way or easement to use the diversion works or conveyance works of another person or entity.
- 9. The applicant shall measure the amount of water diverted and shall report the amount of water diverted under this approval.
- 10. The Watermaster of Water District No. 34 is authorized to administer the temporary change approval.
- 11. This Temporary change approval expires on October 31, 2013 unless rescinded or extended by the director. Thereafter, the water right shall revert to the point of diversion, place of use, and nature of use existing prior to the temporary change approval.

DATED this 5+h day of 7u/y, 2013.

Lyle Swank

Eastern Regional Manager

STATE OF IDAHO DEPARTMENT OF WATER RESOURCES

JUL 0 1 2013

Department of Water Resources
Eastern Region

TC-34-96

TEMPORARY CHANGE APPLICATION

(To change point of diversion, place of use, or purpose of use of a water right upon declaration of a drought emergency in accordance with Section 42-222A, Idaho Code.)

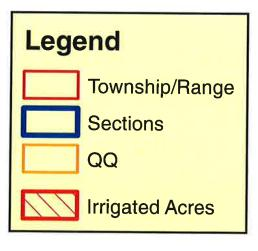
ivan	ne of A	pplicar	nt <u>Lynn</u>	Meto	alf					_					Phon	e <u>588</u> -	3362		
Mai	Mailing Address 3816 West 4050 North, Moore, ID 83255										Email gary@ wight farr								
A. F	PURPO	SE OF	TRAI	NSFE	R											5 .	<i>J</i> ~		•
1		hange hange				[Add		sion p	oint(s)		⊠c	hange	place	of us	е			
2	. Desc	Describe the proposed change(s) and explain the reason(s) they are needed																	
	Points of diversion (well and Burnett Ditch) will not change. 12 acres will be moved 1/4 mile north to cover a																		
																			Only 64
		s have																	
ВГ		IPTION																	
1				iiGiii										ED C	HANG				
	. 110	. <u>Right Number</u>				<u>riority</u>			\moun		iva	ture of	Use		Period of Use				
	34-20	OC (cur	tailed)	_ 6	/1/188	9		1.6	0 cfs		Irrigat	ion			511	7/5	to 10	0/15	
	34-24	421A		<u>6</u>	6/6/1961 1.52 / 266 Irrigation								411	7/5	to 10	0/31			
	-																_ to		
																	to		(V
2.	Total a	amouni	of wa	ter be	ing tra	nsferr	ed <u>0.2</u>	24	cu	bic fee									
		amount e of wa									t per s	second	d and/	or <u>42</u>		ac	re-fee	t per a	nnum.
3.	Source		ter <u>Gr</u>	ound '							t per s	second	d and/	or <u>42</u>		ac	re-fee	t per a	
3. 4.	Source	e of wa	ter <u>Gr</u>	ound '	Water					tr	t per s	second	d and/	or <u>42</u>		ac	re-fee	t per a	nnum.
3. 4.	Source Point(s	e of wa s) of di	ter <u>Gro</u> version	ound '	Water		.		ounty	tr	t per s	second	d and/o	or <u>42</u>		ac	re-fee	t per a	nnum.
3. 4.	Source Point(s	e of wa s) of di	ter <u>Gro</u> version	ound '	Water		.	C	ounty	tr	t per s	second	d and/o	or <u>42</u>		ac	re-fee	t per a	nnum.
3. 4.	Source Point(s	e of wa s) of di	ter <u>Gro</u> version	ound '	Water		.	C	ounty	tr	t per s	second	d and/o	or <u>42</u>		ac	re-fee	t per a	nnum.
3.	Source Point(s	e of wa s) of di	ter <u>Gro</u> version	ound '	Water		.	C	ounty	tr	t per s	second	d and/o	or <u>42</u>		ac	re-fee	t per a	nnum.
3. 4. Twp	Source Point(s	e of wa s) of di	version Govi	ound in:	Water 1/4	1/2	.	C	ounty	tr	t per s	second	d and/o	or <u>42</u>		ac	re-fee	t per a	nnum.
3. 4. Twp	Source Point(s Rge	e of wass) of di	version Govi	ound in:	Water 1/4 of use:	1/2	.	C Chan	ounty	tr	t per s	y to	d and/o	or <u>42</u>		ac	Loc tag	t per a	nnum.
3. 4. Twp 5.	Source Point(s	e of wass) of di	version Govi	ound 'n: 1/4	Water 1/4 of use:	1/2	.	C Chan	County ge	tr	t per s	y to	Sou	or <u>42</u>		ac	re-fee	t per a	nnum.
3. 4. Twp 5.	Source Point(s Rge	e of wass) of di	version Govi	ound to	Water 1/4 of use:	7/.	No	Chang	county ge	tr	t per s	second y to	Soul	rce		ac	Loc tag	t per a	nnum.
3. 4. Twp	Rge Lands	e of was) of di	version Govi	ound to	Water 1/4 of use:	7/.	No	Chang	county ge	tr	t per s	second y to	Soul	rce		ac	Loc tag	t per a	e or oer Acre
3. 4. Twp 5.	Rge Lands	e of was) of di	version Govi	ound to	Water 1/4 of use:	7/.	No	Chang	county ge	tr	t per s	second y to	Soul	rce		ac	Loc tag	t per a	e or oer Acre
3. 4. Twp 5.	Rge Lands	e of was) of di	version Govi	ound to	Water 1/4 of use:	7/.	No	Chang	county ge	tr	t per s	second y to	Soul	rce		ac	Loc tag	t per a	e or oer Acre

b. G	eneral information:
а	. Who owns the water right to be changed? <u>Applicant - Lynn Metcalf</u>
b	Describe the arrangement allowing use of the right. I am moving a portion of my water rights, that have not
	been used in 2013 to cover a potential violation. Proposed POU is irrigated from the same gw well.
C.	Describe the affect on the land now irrigated if the change is approved pursuant to this application:
	12 acres being moved are corners which have not been irrigated this year. Pivot was installed in 2012.
d.	Has the water right sought to be transferred been used this year? ☐ Yes ☒ No If yes, explain,
e.	Absent the changes, how would the right be used for the remainder of the year? Rights 34-20C and 34-2421A
	will continue to be used to irrigate 64 acres under the pivot installed in 2012.
f.	Describe other water rights used for the same purpose
g.	Remarks: This drought emergency transfer is being filed in conjuction with another transfer. These two are
	intended to address a 39-acre potential violation identified by IDWR earlier this year. Rights 34-20C and
	34-2421A are overlapping. Right 34-20C is shown on this application because of the overlap.
applicati	lication is true to the best of my knowledge. I understand that any willful misrepresentations made in this on may result in voiding its approval. One of Applicant Date
	FOR DEPARTMENT USE ONLY by MHOLLIDAY Date 7/1/13 \$50 fee receipted by Receipt No. E032243 end: approve deny Watermaster recommendation
	ACTION OF THE DIRECTOR, DEPARTMENT OF WATER RESOURCES This is to certify that I have examined Temporary Change Application No. 12-39-96, and said on is hereby, subject to the following limitations and conditions:
Tempora	ry Change Expiriation Date
S	Signed this day of

For the Director

Acres Irrigated under 34-20C and 34-2421A (64 Acres)





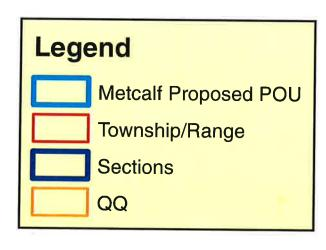





2011 Aerial Photography

Proposed POU for Metcalf Drought Emergency Transfers







STATE OF IDAHO DEPARTMENT OF WATER RESOURCES

RECOMMENDATION OF WATERMASTER

Application No:	TC-34-96
Applicant's Name:	LYNN METCALF
Watermaster's Rec	ommendation:
a)	do not oppose approval of this application.
b)	do not oppose approval of this application if it is conditioned as
	follows:
е .	
ži.	
c)	I oppose approval of this application for the following reasons:
×	
ā!	
d)	Additional Comment:
	Dated this 31d day of July 2013.
Water Distric	ot No: 34 Ros totta Watermaster's Signature
Use reverse sid	de of page if you need more space.