STATE OF IDAHO DEPARTMENT OF WATER RESOURCES BENEFICIAL USE FIELD REPORT

A. GENERAL INFORMAT	TION		Permit No: Exam Date:	15-7435
Current Owner: PETE NIPKO 6207 KATTIE NIPKO 620	W 1900 N OGDEN UT 84 07 W 1900 N OGDEN UT	1404-8575 AND/OR 84404-8575		
2 Accompanied by: Unacc	ompanied			
3. <u>SOURCE:</u> SPRINGS		<u>Tributary</u> SINKS		
Method of Determination: _	Site visit			
B. OVERLAP REVIEW				
Other water rights with the state of th	ne same place of use:	No Overlap		
Water Right No.	Source	Purpose of Use	Basis	
Comments:	No overlapping rights)
2. Other water rights with the	ne same point-of-diversion:	NO Overlap		
Water Right No.	Source	Purpose of Use	Basis	
Comments:	No overlapping rights			=
C. DIVERSION AND DELIVI	ERY SYSTEM			
LOCATION OF POINT(S)				
SPRINGS NW1/4 NW1/4 SE1/4, S	Sec. 33, Twp 12S, Rge 36E, E	B.M. ONEIDA County		

Method of Determination: GPS and site visit.

PLACE OF USE: STOCKWATER

Twp Rng		Sec		1/1	ΙE		NW			SW			SE			Totals			
·wp	Titing	OCC	NE	NW	SW	SE	NE	NW	SW	SE	NE	NW	SW	SE	NE	NW	SW	SE	
128	36E	33			Х											Х			

PLACE OF USE: DOMESTIC

Twn	Rng	Sec	NE			NW				SW			SE				Totals		
, wp	Turig	Oec	NE	NW	SW	SE	NE	NW	SW	SE	NE	NW	SW	SE	NE	NW	SW	SE	
12S	36E	33			Х											Х			

3.:	
	Delivery System Diagram Attached (required). Indicate all major components and distances between components Indicate weir size/pipe as applicable.
	Map Attached Showing Location(s) of point(s) of diversion and place(s) of use (required). Scale must be 1:24,000 or greater.
	Aerial Photo Attached (required for irrigation of 10+ acres).
	Photo of Diversion and System Attached
4. Dive wildflow	rsion Information: A spring subs up on the western end of the property and subs back into the ground in a field of rers west of the eastern-portion of the property's circle road.
D. FI	LOW MEASUREMENTS
1.8	Per Rule 35.01.r (IDAPA 37.03.02), no measurement was required.
E. VO	DLUME CALCULATIONS
Volume	for standard domestic, in-home use only: 0.6 AF for standard domestic half-acre irrigation: 0.6 AF r domestic use: 1.2 AF
13 mixe	d stock are allotted 0.4 AF by an Administers Memorandum titled "Annual Use of Water for Stockwater Purposes"
	lume = 1.6 AF
F. NA	ARRATIVE/REMARKS/COMMENTS
use as [The spri	garage has been developed on the property, which a field visit revealed housed a motor home, thus qualifying the Domestic under Idaho Code 42-111 In grises on the eastern part of the property and flows in various channels throughout the western portion of the before subbing back into the ground on the eastern portion of the property. Livestock troughs were observed ed.
Have	conditions of permit approval been met? X Yes No

1.6 AF

G. RECOMMENDATIONS

1. Recommended Amounts

Beneficial Use	Period of Use	Rate of Diversion	Annual Volume
STOCKWATER	01/01 to 12/31	0.04 CFS	0.4 AF
DOMESTIC	01/01 to 12/31	0.04 CFS	1.2 AF

0.04 CFS

Totals:

2. Recommended Amendments	
Change P.D. as reflected above	Add P.D. as reflected above X None
Change P.U. as reflected above	Add P.U. as reflected above X None
H. AUTHENTICATION Cooper Fritz - Easte	ern Region: Water Resource Agent, Senior
Field Examiner's Name	Date
Reviewer James Cefalo	Date 1/28/2020

State of Idaho Department of Water Resources

Water Right License


Pete Nipko and/or Kattie Nipko

36E SWNE NWSE The USDA-FSA Aerial Photography Field office asks to be credited in derived products. Point of Diversion 800 Feet 200 400 Place Of Use Boundary Townships

PLS Sections

Quarter Quarters






https://mail.google.com/mail/u/0/#inbox?projector=1

Garage on Proporty



Spring discharging from POD



20190606_120104.jpg


https://mail.google.com/mail/u/0/#inbox?projector=1

Spring

meandering through pooperty 1/1



Developed troogh and livestock pen



Spring subbing buck into ground