RECEIVED FORM 202 Rev. 09/16 FEB 2 0 2020

\$3434 STATE OF IDAHO DEPARTMENT OF WATER RESOURCES

Ident. No. 97 - 75 74

IDWR / NORTH

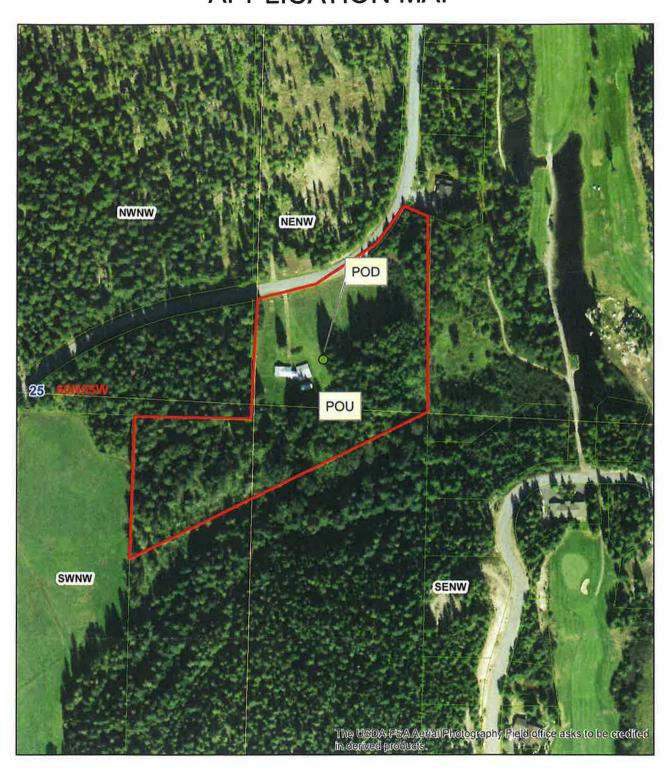
APPLICATION FOR PERMIT To appropriate the public waters of the State of Idaho

1. Name of applicant(s) MILO ALLEN LLC Phone 208-691-2881 Name connector (check one): and or and/or City PRIEST LAKE Mailing address 4777 W LAKESHORE RD ZIP 83856 Email SLHCLIMB@YAHOO.COM State ID Name of representative, if any ______ Mailing address _____ ___ City _____ State _____ ZIP ____ Email a.
Send all correspondence for this application to the representative and not to the applicant OR ☐ Send original correspondence to the applicant and copies to the representative. b.


The representative may submit information for the applicant but is not authorized to sign for the applicant OR ☐ The representative is authorized to sign for the applicant. Attach a Power of Attorney or other documentation. 3. Source of water supply GROUND WATER which is a tributary of Location of point(s) of diversion: Govt Twp Sec 1/4 Rge 1/4 County Source Local name or tag # Lot 60N 05W NE NW BONNER GROUNDWATER 5. Water will be used for the following purposes: 0.08 CFS purposes from 1/1 to 12/31 (both dates inclusive) Amount (cfs or acre-feet per year) _____ purposes from _____ to ____ (both dates inclusive) Amount for ___ (cfs or acre-feet per year) for ______ to _____ (both dates inclusive) Amount (cfs or acre-feet per year) Amount for ______ to _____ to ____ (both dates inclusive) (cfs or acre-feet per year) 6. Total quantity to be appropriated is (a) _____ cubic feet per second (cfs) and/or (b) _____ acre-feet per year (af). 7. Proposed diverting works: a. Describe type and size of devices used to divert water from the source. APPLICANT HAS WELL AND PUMP FOR DOMESTIC USES. b. Height of storage dam ______ feet; active reservoir capacity _____ acre-feet; total reservoir capacity acre-feet. If the reservoir will be filled more than once each year, describe the refill plan in item 12. For dams 10 feet or more in height AND having a storage capacity of 50 acre-feet or more, submit a separate Application c. Proposed well diameter is ______ inches; proposed depth of well is _____ feet. d. Is ground water with a temperature of greater than 85°F being sought? ☐ Yes ☐ No 2/16/77 ; drilling firm CARL PITTS AND SONS e. If well is already drilled, when? well was drilled for (well owner) MILO ALLEN ; Drilling Permit No. 97-77-N-23 For Department Use Preliminary check by Received by Receipt No. N035929 Date 2/20/2020


8.	Description of proposed uses (if irrigation only, go to item 9):																			
	a. Hydropower; show total feet of head and proposed capacity in kW.																			
	b. Stockwatering, list number and kind of livestock.																			
	c. Mu	nicipal:	must	amoo	lete ai	nd att	ach th	ne Mu	nicipa	l Wat	er Ric	ht Ap	plicati	on Ch	necklis	st.				
	 d. Domestic; show number of households 3 HOMES 																			
	e. Other; describe fully. DOMESTIC USE FOR 3 HOMES WITH IRRIGATION UP TO 1/2 ACRE PER HOME.																			
	e. Other, describe fully.																			
	_																_	-		
9.	Descri																			
	a. If w			_			_													
											e use	(exar	nple:	D for	Dome	stic) i	n the	corres	pond	ing place
	- OI C	of use below. See instructions for standard symbols.																		
	TWP	RGE	SEC	NE			NW			SW				S	E		TOTALS			
				NE	NW	SW	SE	NE	NW	sw	SE	NE	NW	SW	SE	NE	NW	SW	SE	TOTALO
	60N	05W	25					D		D	D									
							-													
	L													-	-				-	
	I ota	Total number of acres to be irrigated:																		
10.	Descri	Describe any other water rights used for the same purposes as described above. Include water delivered by a municipality,																		
	canal company, or irrigation district. If this application is for domestic purposes, do you intend to use this water, water from																			
	another source, or both, to irrigate your lawn, garden, and/or landscaping?																			
					_															
11.	a. Wh	. Who owns the property at the point of diversion? APPLICANT																		
	b. Wh	. Who owns the land to be irrigated or place of use? APPLICANT																		
		c. If the property is owned by a person other than the applicant, describe the arrangement enabling the applicant to make																		
		this filing:																		
40		25													- 5 11			A.1		1.1717 1
12.		Describe your proposal in narrative form, and provide additional explanation for any of the items above. Attach additional													additional ES					
	pages if necessary. APPLICANT HAS WELL AND 1 HOME AND PLANS TO ADD TWO ADDITIONAL HOMES																			
	WITH IRRIGATION UP TO 1/2 ACRE PER HOME.																			
13	Time re	anired	for co	mnlet	ion of	work	e and	l annli	cation	of wa	eter to	nron	osed i	henef	icial u	se is	5 v	ears (n	ninimi	um 1 year).
								, ,										-		
																				d point of
	mile.	on, piac	e or u	se, se	CLION	+, lOw	nsnip	o ran	ige. i	ne ma	ap sca	ile Sin	all MOL	be ie:	ss ma	II LWO	(2) 1110	nese	quali	o one (1)
						1														
The	inforn	nation	conta	ined	in thi	slap	plicat	ion is	true	to th	e be	st of	my k	nowle	edge.	I und	iersta	nd th	at ar	y willful
mis	repres	entatio	ns ma	ide in	this	pplie	cation	may	resul	lt in re	ejectio	on of	the ap	plica	tion c	rcan	cellat	ion of	f an a	pproval.
4.	1			1		/W	111													
Sign	ature of	Applies		b.	/	111	11/1				Sici	naturo	of App	nlicant						
_					. 94	11	1.	D	1		Sigi	iature	oi Abt	Jiicarit						
Print	ARIC Name (and title	if and	nlicable	e) (9.22	3.25	10	- 1100	1	Prin	t Nam	e (and	l title	fannli	cable)				
i nitil	. Ivallic (and title	o, ii ap	JIICADI	-						1-111	, ivaiii	c (and	uue,	ι αργιι	Jabie)				

APPLICATION MAP



Legend













STATE OF IDAHO Office of the secretary of state, Lawerence Denney ANNUAL REPORT

Idaho Secretary of State PO Box 83720 Boise, ID 83720-0080 (208) 334-2301 Filing Fee: \$0.00 For Office Use Only

-FILED-

File #: 0003557901

Date Filed: 7/2/2019 2:24:50 PM

Entity Name and Mailing Address: MILO ALLEN, LLC.							
The file number of this entity on the records of the Idaho Secretary of State is:	ry 0000619599						
Address	PO BOX 846						
	PRIEST RIVER, ID 83856-0846						
Entity Details:							
Entity Status	Active-Existin	ng					
This entity is organized under the laws of:	IDAHO						
If applicable, the old file number of this entity on the records of the Idaho Secretary of State was:	W205600						
The registered agent on record is:							
Registered Agent	SELKIRK, SELKIRK BUSINESS SOLUTIONS LLC Registered Agent						
	Physical Addres	s					
	6507 HIGHWAY 2 SUITE C PRIEST RIVER, ID 83856 Mailing Address						
	Mailing Address						
Agent or Address Change							
Select if you are appointing a new agent.							
Limited Liability Company Managers and Members							
Name	Title	Address					
CARLOS FRANCISCO LANDA	Member	2910 E 13TH					
		SPOKANE, WA 99210					
The annual report must be signed by an authorized signer of the entity.							
Heather M Wagoner		07/02/2019					
Sign Here		Date					
Signer's Title: Accountant							
Olgrior o Titlo. Moodificant							



State of Idaho Department of Water Resources



NA

WELL DRILLER'S REPORT

State law requires that this report be filed with the Director, Department of Water Resources within 30 days after the completion or abandonment of the well.

1. WELLOWNER Milo Allen Name Address Priest Lake, Idaho Owner's Permit No. 97-77-N-23	7. WATER LEVEL Static water level feet below land surface Flowing? □ Yes □ No G.P.M. flow Temperature ° F. Quality Artesian closed-in pressure p.s.i, Controlled by □ Valve □ Cap □ Plug							
2. NATURE OF WORK	8. WELL TEST DATA							
New well □ Deepened □ Replacement	☐ Pump A Bailer ☐ Other							
☐ Abandoned (describe method of abandoning)	D	ischarge	G.P.M.	Draw Down	Hours P	s Pumped		
**************************************		15		3				
3. PROPOSED USE								
Domestic Irrigation Test Other (specify type)	9. 1	LITHOI	LOGIC L	.og				
Municipal Industrial Stock Waste Disposal or Injection	Hole Depth Diam. From To			Material	Water Yes No			
4. METHOD DRILLED	6	0	3	Sandas Soil	0	-		
x⊡ Cable □ Rotory □ Dug □ Other		7	10	1.8				
5. WELL CONSTRUCTION			10.	Janx -				
		10	21	Dirty San	<u>d</u>			
Diameter of hole 6 inches Total depth 34 feet Casing schedule: 2 Steel □ Concrete	-	21	211	Sand Car	. 0	-		
Thickness Diameter From To		×/	7	_Clayo Coak				
inches feetfeet								
inches inches feet feet feet inches feet feet								
inches inches feet feet Was casing drive shoe used? XXI Yes No								
Was cosing drive shoe used? XØ Yes □ No Was a packer or seal used? □ Yes ゼ No Perforated? □ Yes ゼ No					- I Kovenie ve			
How perforated? ☐ Factory ☐ Knife ☐ Torch				4 () 4 (0) (5)				
Size of perforation inches by inches Number From To				101787				
perforations feet feet		-						
perforations feet feet feet feet								
Well screen installed? 35 Yes □ No			120	and the second				
Manufacturer's nameJohnson				DERFIN	E IN			
Type teleoscope Model No Diameter Slot size Set from 29 feet to 34 feet				W = a a a a				
Diameter Slot size Set from feet to feet				DEC 16 19	77			
Gravel packed? ☐ Yes 🖾 No Size of gravel				Department of Water F				
				Northern District (
Surface sect depth 18 Material used in seal Cement grout 12 Puddling clay Well cuttings				4				
Seating procedure used Sterry pit Temporary surface cosing				(_)				
6. LOCATION OF WELL	10.			$\sqrt{3-22}$ finished	1/2 4	127		
Sketch map location must agree with written location.	W	ork star	ted Z.Z.	CU 9 // tinished 2	100/			
()	Firm NameCarl Pitts & Sons Firm Noles Rt.2 Newport, Wa. Address Signed by (Firm Official) and (Operator) Address The Sons Firm Noles							
Subdivision Name								
W 25 E								
Lot No Block No								
County Bonner								
SW 45W 4 Sec. 25, T. 60 NS, R. 5 EM								

Alleman, Tammy

From:

Alleman, Tammy

Sent:

Thursday, March 12, 2020 10:35 AM

To:

kkolberg@phd1.idaho.gov

Subject:

FW: Request for Comments for 97-7574

Good Morning Ms. Kolberg.

Chantilly asked for us to send you Applications for Permit for water rights. I am forwarding this Request for Comments to you for your review.

Thank you,

Tammy

From: Alleman, Tammy

Sent: Tuesday, March 10, 2020 2:44 PM

To: 'Anna.Moody@deq.idaho.gov' <Anna.Moody@deq.idaho.gov>; 'Chantilly.Higbee@deq.idaho.gov'

<Chantilly.Higbee@deg.idaho.gov>

Subject: Request for Comments for 97-7574

Dear Interested Agencies:

The Department of Water Resources is seeking written comment and/or recommendations from your agency regarding the above referenced Water Right application. You can find copies of the application attached to the email and also at: http://www.idwr.idaho.gov/apps/ExtSearch/WRAJSearch/WRADJSearch.aspx.

This office can publish notice of the application as soon as the initial review is completed; therefore, your prompt response to this request is appreciated. If your agency desires to formally protest the approval of the application, you may do so after the notice is published by filing a written protest along with a \$25.00 filing fee within 10 days after final publication. The deadline for comments on the application is April 6, 2020.

Please contact the Northern Region Office at (208) 762-2800 if you have any questions regarding the application.

Thank you,

Tammy

Tammy Alleman Administrative Assistant Idaho Department of Water Resources 7600 N Mineral Drive, Suite 100 Coeur d'Alene, ID 83815-7763 Phone: (208) 762-2800

Fax (208) 762-2819



State of Idaho DEPARTMENT OF WATER RESOURCES

NORTHERN Region • 7600 N MINERAL DR STE 100 • COEUR D ALENE, ID 83815-7763 Phone: (208)762-2800 • Fax: (208)769-2819 • Website: www.idwr.idaho.gov

Gary Spackman Director

March 10, 2020

MILO ALLEN LLC 4777 W LAKESHORE RD PRIEST LAKE, ID 83856-9683

RE: Application for Permit No. 97-7574

Dear Applicant(s):

The Department of Water Resources has received your water right application. Please refer to the number referenced above in all future correspondence regarding this application.

A legal notice of the application has been prepared and is scheduled for publication in the BONNER COUNTY DAILY BEE, PRIEST RIVER VERSION on 3/18/2020 and 3/25/2020. Protests to this application may be submitted for a period ending ten (10) days after the second publication.

If the application is protested, you will be sent a copy of each protest. All protests must be resolved before the application can be considered for approval. If the protest(s) cannot be resolved voluntarily, the Department will conduct a conference and/or hearing on the matter.

If the application is not protested, the Department will process your application and notify you of any action taken on the application. If your application is approved, the Department will send you a copy of the permit.

Please contact this office if you have any questions regarding the application.

Sincerely,

Tammy Alleman

Administrative Assistant

Alleman, Tammy

From:

Alleman, Tammy

Sent:

Tuesday, March 10, 2020 2:44 PM

To:

'Anna.Moody@deq.idaho.gov'; 'Chantilly.Higbee@deq.idaho.gov'

Subject:

Request for Comments for 97-7574

Dear Interested Agencies:

The Department of Water Resources is seeking written comment and/or recommendations from your agency regarding the above referenced Water Right application. You can find copies of the application attached to the email and also at: http://www.idwr.idaho.gov/apps/ExtSearch/WRADJSearch.aspx.

This office can publish notice of the application as soon as the initial review is completed; therefore, your prompt response to this request is appreciated. If your agency desires to formally protest the approval of the application, you may do so after the notice is published by filing a written protest along with a \$25.00 filing fee within 10 days after final publication. The deadline for comments on the application is April 6, 2020.

Please contact the Northern Region Office at (208) 762-2800 if you have any questions regarding the application.

Thank you,

Tammy

Tammy Alleman
Administrative Assistant
Idaho Department of Water Resources
7600 N Mineral Drive, Suite 100
Coeur d'Alene, ID 83815-7763
Phone: (208) 762-2800
Fax (208) 762-2819

Alleman, Tammy

From:

Alleman, Tammy

Sent:

Tuesday, March 10, 2020 2:38 PM

To:

'bcdblegals@cdapress.com'

Subject:

Legal Notice

Attachments:

Legal Notice for 97-7574.docx

Please publish the enclosed legal notice in the <u>Bonner County Daily Bee, Priest River Version</u> on the dates indicated <u>March 18th & March 25th, 2020</u> (once a week for two consecutive weekly issues). If you cannot publish the notice on the proposed dates, please contact us immediately. Please send a proof once you have the article ready for print for our review.

An affidavit of publication must be submitted to the Department along with the publication bill. Please send the affidavit and bill to this office before **April 6, 2020**. Your cooperation is appreciated.

Thank you,

Tammy

Tammy Alleman Administrative Assistant Idaho Department of Water Resources 7600 N Mineral Dr., Ste 100 Coeur d'Alene, ID 83815

Email: Tammy. Alleman@idwr.idaho.gov

Phone: (208) 762-2800 Fax (208) 762-2819 The following application(s) have been filed to appropriate the public waters of the State of Idaho:

97-7574 MILO ALLEN LLC 4777 W LAKESHORE RD PRIEST LAKE, ID 83856-9683 Point of Diversion NENW S25 T60N R05W **BONNER County** Source GROUND WATER Use: DOMESTIC 01/01 to 12/31 Total Diversion: 0.08 CFS

Date Filed: 02-20-2020 Place Of Use: DOMESTIC T60N R05W S25 NENW,SWNW,SENW

Permits will be subject to all prior water rights. For additional information concerning the property location, contact the Northern office at (208)762-2800; or for a full description of the right(s), please see

https://idwr.idaho.gov/apps/ExtSearch/WRApplicationResults/. Protests may be submitted based on the criteria of Idaho Code § 42-203A. Any protest against the approval of this application must be filed with the Director, Dept. of Water Resources, Northern Region, 7600 N MINERAL DR STE 100, COEUR D ALENE ID 83815-7763 together with a protest fee of \$25.00 for each application on or before 4/6/2020. The protestant must also send a copy of the protest to the applicant. Published on 3/18/2020 and 3/25/2020

GARY SPACKMAN, Director