WATER SUPPLY BANK LEASE CONTRACT No. 1113

| This Lease C | ontract (" Lease ") is betw | veen the Idaho Water Resource Boa | rd ("Board"), and |
|--------------|--|------------------------------------|---|
| LESSOR: | JIMMY D KRAMER 478 E 400 S FAIRFIELD, ID 83327 | SUPPORT DATA IN FILE # 37-22231 | RECEIVED JAN 28 2020 DEPARTMENT OF WATER RESOURCES |

RECITALS

- 1. The Board is authorized under chapter 17, title 42, Idaho Code to operate a water supply bank and to contract with lessors to act as an intermediary in facilitating the rental of water.
- 2. The Lessor has filed a completed application to lease water rights described below into the Water Supply Bank on forms supplied by the Idaho Department of Water Resources and received by the Department on December 17, 2019.
- 3. The Director of the Idaho Department of Water Resources has reviewed the application for compliance with the Water Supply Bank rules and has approved the Lease subject to conditions listed below.

NOW, THEREFORE, in consideration of the mutual covenants and contracts herein contained, and other good and valuable consideration, the receipt of which is hereby acknowledged, the parties hereto agree as follows:

1. **WATER RIGHTS**: The Lessor shall lease and the Board shall accept into the Bank the Applicant's water rights described as follows:

| Water Right No. | Priority Date | Source | Diversion Rate (CFS) | Diversion Volume (AF) | Acres (AC) |
|--------------------|------------------|---|-------------------------|-----------------------------|---------------|
| 37-22231 | 4/17/1914 | SPRING CREEK, tributary to CAMAS CREEK | 2.22 | Not Stated | 111.3 |
| 37-22232 | 4/17/1914 | SPRING CREEK, tributary to CAMAS CREEK | 0.01 | Not Stated | 0.4 |
| Combined L | ease Totals | | 2.23 | Not Stated | 111.7 |

Summary of Water Rights or Portions Leased to the Bank

Summary of Water Rights Elements Rentable From the Bank

| Water Right | Diversion Rate (CFS) | Diversion Volume (AF) | Acres (Limited) (AC) | Rate Per Acre (CFS/AC) | Volume Per Acre (AF/AC) |
|------------------------------|----------------------------|-----------------------------|----------------------------|------------------------------|-------------------------------|
| 37-22231 | 2.22 | 389.55 | 111.3 | 0.02 | 3.5 |
| 37-22232 | 0.01 | 1.4 | 0.4 | 0.025 | 3.5 |
| Combined Limit Totals | 2.23 | 390.95 | 111.7 | 0.02 | 3.5 |

2. **COMPENSATION**: The Lessor shall accept and the Board shall pay compensation determined by the amount of water rented under the following rental rate during such times as the water is rented from the Bank over the term of this Lease.

WATER SUPPLY BANK LEASE CONTRACT No. 1113

Minimum Payment Acceptable: Current Rental Rate

- 3. **TERM OF LEASE**: The term of this lease shall be January 1, 2020 to December 31, 2024. This Lease shall bind the parties and take effect when both parties have signed it.
- 4. WATER SUPPLY BANK CONDITIONS OF ACCEPTANCE: The Lessor shall abide by all terms and conditions contained in the Water Supply Bank Conditions of Acceptance, attached hereto as "Attachment A" and incorporated herein by this reference.
- 5. CHANGE OF WATER RIGHT: This lease specifies water right elements including but not limited to: diversion rates; diversion volumes; number of acres authorized to be irrigated; places of use; points of diversion; beneficial uses; and seasons of use. During the term of this lease, if a water right is administratively changed due to a water right split and renumbering, this lease may be reduced by an equal amount to reflect the water right elements as legally defined under the water right. If a lease contract cannot be reduced sufficient to reflect the legal definition of a water right as amended through a water right split and/or water right transfer, the Board may release the water right from the Water Supply Bank.
- 6. ASSIGNMENT OF CONTRACT: This lease is between the Board and the Lessor, who is the recognized owner or designated representative of the recognized owners of water rights described herein. Should ownership of any part of a water right herein described change during the term of this lease, either through a water right split, a water right transfer, sale of property to which the water right is appurtenant, or through any other recognized water right reassignment, the lease benefits and obligations to the conditions of acceptance for any such water rights will be assigned to the new owners.
- 7. **DUPLICATE ORIGINAL**: This Lease is executed in duplicate. Each of the documents with an original signature of each party shall be an original.

WATER SUPPLY BANK LEASE CONTRACT No. 1113

IN WITNESS WHEREOF, the parties have executed this Contract on the date following their respective signatures.

| LESSOR: | JIMMY D KRAMER |
|---------|---------------------|
| | 478 E 400 S |
| By | FAIRFIELD, ID 83327 |
| Date/ | -27-20 |

IDAHO WATER RESOURCE BOARD 322 East Front Street P.O. Box 83720 Boise, ID 83720-0098

Lease approved by IDWR_

By _ Brian Patton, Acting Administrator Idaho Water Resource Board

Date 02/21/20

WATER SUPPLY BANK LEASE CONTRACT No. 1113

ATTACHMENT A WATER SUPPLY BANK CONDITIONS OF ACCEPTANCE

The water rights or portions thereof leased to the bank are described as follows:

Source and Location of Point(s) of Diversion for Water Right No(s): 37-22231, 37-22232 SPRING CREEK NWSWSE Sec. 14 Twp 02S Rge 15E CAMAS County

| | | Seas | on of | Use | Diversion | Volume |
|-------------|----------------|-------|---------|---------|---------------|------------|
| Water Right | Beneficial Use | From | | То | Rate (CFS) | (AF) |
| 37-22231 | IRRIGATION | 04/15 | to | 10/31 | 2.22 cfs | Not Stated |
| 37-22232 | IRRIGATION | 04/15 | to | 10/31 | 0.01 cfs | Not Stated |
| | | | <i></i> | Totals: | 2.23 cfs | Not Stated |

PLACES OF USE TO BE IDLED UNDER THIS LEASE: IRRIGATION

| Тур | Dec | See | _ | N | E |] | | N\ | N | | | SV | V | | 1 | SI | = | | Totals |
|-----|-----|-----|----|----|------|------|----|----|------|----|----|------|----|----|------|------|----|----|--------|
| Twp | Rng | Sec | NE | NW | SW | SE | NE | NW | SW | SE | NE | NW | SW | SE | NE | NW | SW | SE | TULAIS |
| 02S | 15E | 9 | | | 19.0 | 16.0 | | | | | | | | | 33.5 | 12.0 | | | 80.5 |
| 02S | 15E | 10 | | | | | | | 17.0 | | | 14.2 | | | | | | | 31.2 |

Total Acres: 111.7

ADDITIONAL CONDITIONS OF ACCEPTANCE

- 1. The water rights referenced above will be rented from the bank at the current rental rate.
- 2. There is no rental payment to the lessor of the water right if the right or a part thereof is not rented from the bank.
- 3. While a right is in the bank, the lessor may <u>not</u> use the right without approval of the Department even if the right is not rented from the bank. Any violation of the terms of this lease may result in enforcement procedures pursuant to Idaho Code § 42-351 for illegal diversion and use of water and may include civil penalties pursuant to Idaho Code § 42-1701B.
- 4. A right accepted into the bank stays in the bank until the Board releases it, or the lease term expires. A right may be released from the bank upon request, provided the Board approves the release. Unless approved by the Department, leased rights may not be immediately available for release.
- 5. While a water right is in the bank, forfeiture provisions are stayed pursuant to Idaho Code § 42-223(5).
- 6. Rental of water under this right is subject to the limitations and conditions of approval of the water right.
- 7. Failure of the right holder to comply with the conditions of acceptance is cause for the Director to rescind acceptance of the lease.

WATER SUPPLY BANK LEASE CONTRACT No. 1113

- Acceptance of a right into the bank does not, in itself, confirm the validity of the right or any elements of the water right, or improve the status of the right including the notion of resumption of use. It does not preclude the opportunity for review of the validity of this water right in any other Department application process.
- In accordance with Idaho Code § 42-248 and § 42-1409(6), all owners of water rights are required to notify the Department of any changes in mailing address or change in ownership of all or part of a water right. Notice must be provided within 120 days of the change.
- 10. If a water right leased into the Water Supply Bank is sold or conveyed during the lease term, and if the leased right was rented, the rental proceeds will be disbursed in the following manner regardless of any arrangements between the buyer(s) and seller(s) to the contrary:
 - a. Rental payments will go to the lessor(s) of record at the beginning of the rental season, even if the Department processes a Notice of Change in Water Right Ownership during the rental season.
 - b. New lessor(s) of record will receive payment for any subsequent rental seasons.
- 11. The water right(s) is leased to the bank subject to all prior water rights and shall be administered in accordance with Idaho law and applicable rules of the Department of Water Resources.
- 12. The unleased portion of water right 37-22231 is limited to the irrigation of 139.3 acres within the place of use described above in a single irrigation season.
- 13. The unleased portion of water right 37-22232 is limited to the irrigation of 0.5 acres within the place of use described above in a single irrigation season.
- 14. The unleased portion of water right 37-22231 and right 37-22233 when combined shall not exceed the irrigation of 250.6 acres.
- 15. The unleased portion of water right 37-22232 and water right 37-22234 when combined shall not exceed the irrigation of 0.9 acres.
- 16. Rights 37-22231, 37-22232, 37-22233 and 37-22234 when combined shall not exceed the irrigation of 251.5 acres.
- 17. The following rights are diverted through the point of diversion described in Section 14: 37-22231, 37-22232, 37-22233 and 37-22234, in addition 37-22233 and 37-22234 are diverted in Section 22.
- 18. A lockable device subject to the approval of the Department shall be maintained on the diverting works in a manner that will provide the watermaster suitable control of the diversion.
- 19. Use of water under these rights will be regulated by a watermaster with responsibility for the distribution of water among appropriators within a water district. At the time of this approval, these water rights are within State Water District No. 37.
- 20. This right when combined with all other rights shall provide no more than 0.02 cfs per acre nor more than 3.5 afa per acre at the field headgate for irrigation of the lands above.
- 21. Pursuant to Idaho Code § 42-1412(6), this water right is subject to such general provisions necessary for the definition of the rights or for the efficient administration of water rights as determined by the Snake River Basin Adjudication court in the final unified decree entered 08/26/2014.

Idaho Water Resource Board Water Supply Bank Lease Contract No. 1113 37-22231 & 37-22232 Effective until December 31, 2024 This map depicts the place of use to be idled pursuant to the lease contract and is attached to the contract solely for illustrative purposes. SISESNENW 02SISESNWNE 02S15E9NENE 02515E10NWNW 02S15E10NENW 02S15E10NWNE 02S15E10NENE 02515E11NWNW 02515E11NENW 02515E11NW SISESENW OZSISESSWNE 02S15E9SENE 02S15E10SWNW 02S15E10SENW 02515E10SWNE 02S15E10SENE 02S15E11SWNW 02515E11SENW (02515E11SW S15E9NESW 02S15E9NWSE 02S15E9NESE 02S15E10NWSW 02S15E10NESW 02S15E10NWSE 02S15E10NESE 02S15E11NWSW 02S15E11NESW 02S15E11NW 15E9SESW 02515E9SWSE 02S15E9SESE 02S15E10SWSW 02515E11SESW 02515E11SW 02S15E10SESW 02S15E10SWSE 02S15E10SESE 02S15E11SWSW 02S15E16NENE 15E16NENW 02S15E16NWNE 02515E15NWNW 02S15E15NENW 02S15E15NWNE 02S15E15NENE 02S15E14NWNW 02S15E14NENW 02S15E14NW 15E16SENW 02S15E16SWNE 02S15E16SENE 02S15E15SWNW 02S15E15SENW 02S15E15SWNE 02S15E15SENE 02S15E14SWNW 02S15E14SENW 02S15E14SWM 15E16NESW 02S15E16NWSE 02S15E16NESE 02S15E15NWSW 02S15E15NESW 02815E15NWSE 02S15E15NESE 02S15E14NWSW 02S15E14NESW 02S15E14NWS 15E16SESW 02S15E16SWSE 02S15E16SESE 02S15E15SWSW 02S15E15SESW THE USDATESA ACTEN PHOTOGRAPHY FICTO Office asks to Decredite of inserven derived products. Approved Lease Point of Diversion Approved Lease Place of Use Township/Range Sections Miles 0 0.5 1 QQ

W-9 received? Yes 🗹 No 🗌

(Route W-9 to Fiscal)

STATE OF IDAHO WATER RESOURCE BOARD

APPLICATION TO SELL OR LEASE A WATER RIGHT TO THE WATER SUPPLY BANK

DEC 1 7 2019 DEPARTMENT OF WATER RESOURCES

RECEIVED

| Designated Applicant | Jimmy Kramer | Water Right No. | No. 37-22231 | | | | |
|-----------------------------|--|---------------------|--------------|------------------|-------|--|--|
| | (Select one owner – see item 1A on the application) | | | | | | |
| Is this application bein | g submitted with a rental application as a lease/rental pa | ckage? | Yes 🔲 | No 🔽 | | | |
| This application must t | be prepared in accordance with the minimum requirement | checklist below. Us | se this ch | ecklist to ensur | re al | | |

necessary documentation has been provided. This checklist is part of the lease application and must be included with the lease application. Applications that do not meet the minimum requirements will not be processed and may be returned or denied.

| | | | | IREMENT CHECKLIST | | | |
|----------------|--------|--------|--|--|--|--|--|
| 1 1 1 | | All it | ems must be checked as either | r Attached (Yes) or Not Appli | cable (N/A) | | |
| | | Yes | | | | | |
| | | * | Completed Application to Sell or | Lease a Water Right to the Wate | r Supply Bank. | | |
| | | Y | application and the water rights l rate or volume, the total fee for must be used to irrigate the sam | have an overlapping, common pla all water rights is \$500.00. For p e lands in order to qualify for th ts that share a common permissi | submitting more than one lease ace of use, or a common diversion places of use, multiple water rights the joint filing fee. Individual filing tible place of use but which cover | | |
| | | | Confirmation this form has been | printed single sided, per requiren | nent of the Water Supply Bank. | | |
| Attachment | N/A | Yes | | | | | |
| 1A | | 2 | Signatures and contact informati application. | ion for all owners of the water | right to be leased or sold on this | | |
| 1 B | | ~ | An Internal Revenue Service (IRS | S) Form W-9 for the Designated A | Applicant. | | |
| 1 C | 4 | | Notice of Change in Water Right Ownership form (accessible from www.idwr.idaho.gov). | | | | |
| 1D | Y | | represent the Designated Applica partnership, municipality, organ | Contact information for an authorized representative and documentary proof they are authorized to represent the Designated Applicant on this application. If the Designated Applicant is a business, partnership, municipality, organization or association, include documents identifying officers authorized to sign or act on behalf of the entity. | | | |
| 2 | | 2 | Description of a water right portion | on offered to the Water Supply Ba | ank. | | |
| 3 | | 2 | A map that clearly outlines the specific location where irrigated acres will be dried up, or where a beneficial use of water will be suspended. You have the option of printing a map using the map tool on IDWR's website at: <u>www.idwr.idaho.gov</u> . | | | | |
| 4A | • | | Written consent from irrigation di | strict or water delivery company. | - | | |
| 4G | | • | Evidence demonstrating the water right has not been forfeited pursuant to <u>Section 42-222(2), Idaho</u> <u>Code</u> . | | | | |
| Department Use | e Only | | | | | | |
| Fee Amount \$ | 250 | | Received By: | Date Received: 12-17-19 | Receipt # C/08/107 | | |

Name on W-9:

Jimmy D. Kramer

APPLICATION TO SELL OR LEASE A WATER RIGHT

(Continued)

1. CONTACT INFORMATION

A. This application must be completed by a Designated Applicant who is a current owner of the water right being sold or leased to the Water Supply Bank. If there are additional current owners, those individuals must authorize the Designated Applicant to represent them on this application by completing and signing Attachment 1A of this application package.

| | Designated Applicant Jimmy Kramer | 8 | | | |
|----|--|--|---|-------------------------|-----------------|
| | Mailing Address 478E 400S | Fairfield | Idaho | 83327 | |
| | Street | City | State | Zip Code | |
| | Email Address remarkj@hughes.net | Phone N | lumber (208) 358-2578 | _ | |
| | The Designated Applicant is the sole owner of the wa | ter right being sold or | leased to the Water Supp | ly Bank. | |
| | OR | | | | |
| | The Designated Applicant is representing additional v | water right holders who | have completed Attachr | nent 1A. | |
| B. | Has the Designated Applicant submitted an IRS Form W- If no, complete the form and attach to this application (Attachme | 9 to this Department went 1B). | vithin the last 2 years? | Yes 🖌 | No 📋 |
| C. | Are all applicants on this form listed in IDWR's records as If no, attach a Notice of Change in Water Right Ownership form | s the current owners of along with the required | f the water right? documentation and fee (Atta | Yes 🗹 achment 1C). | No 🗌 |
| D. | Is this application being completed by an authorized repre- If yes, representatives (includes employees of Designated Applic of their authority to represent the Designated Applicant (Attachm | ant companies) must con | nated Applicant? nplete this section and subm | Yes 🗌 nit documentar | No 🖌 y proof |
| | Name of Representative | Organization | | 1 | |
| | Professional Title | | | | |
| | Mailing Address | | | | |
| | Send all correspondence for this application to the rep OR | | | | |
| | Send original correspondence to the Designated Appli | cant and copies to the | representative | | |

2. DESCRIPTION OF WATER RIGHT OFFERED TO THE BANK

The full water right is being offered to the Bank. OR

A part of the water right is being offered to the Bank. If a portion of the water right is being offered, complete Attachment 2.

3. MAP

Attach a map of the point(s) of diversion and place(s) of use proposed to be idled by this lease application. Make sure the idled place of use is outlined and annotated with legal land descriptions (Township, Range, Section and Quarter-Quarters) or with GPS coordinates. For irrigation purposes, mark the number of acres you desire to idle. If the water right proposed for lease is located within a permissible place of use (PPU) and portions of the PPU will continue to receive water from non-leased water rights, clearly outline on a map the acres within the PPU that will continue to be irrigated, as well as acres that will be idled during the lease term. Label the map Attachment 3.

APPLICATION TO SELL OR LEASE A WATER RIGHT

(Continued)

4. GENERAL INFORMATION

A. Is the diversion works or system owned or managed by an irrigation district or water delivery company? Yes No 🖌 If yes, provide written consent from the company, corporation or irrigation district authorizing the proposed sale or lease (Attachment 4A).

If your water right is delivered through a canal, lateral or ditch operated by a canal company, irrigation district, or similar delivery entity, your lease request must include written consent from the company, district, or similar entity for your removal of water from its system pursuant to <u>Section 42-108, Idaho Code</u> and <u>IDAPA WSB</u> Rule 37.02.03.25.02e.

B. Please provide a description of the current water diversion and delivery system.

Lockable headgate and a IDWR and watermaster approved 18 inch throat parshall flume.

- C. Describe any other water rights used for the same purpose at the same place of use as the water right being offered to the Bank. <u>37-22232, 37-22233, 37-22234</u>
- D. Are any of the water rights identified in Section 4C stacked with the water right proposed for lease? Yes 🖌 No 🗌 Stacked water rights are used together to achieve a common beneficial use, such as irrigation of the same lands. Stacked water rights cannot be separated and must be jointly leased to the Water Supply Bank. Stacked water rights qualify for the multiple fee payment of \$500.
- E. Will the present place of use continue to receive water from any other source? Yes V No I
 If yes, explain the relationship between the different water sources and how enlargement of the authorized use will not occur if this water right is leased. Only putting 111.7 acres into the bank. 139.8 acres will still be irrigated (see maps).
- F. Identify annual volumes and/or rates of water diverted in the last 5 years to accomplish the beneficial use authorized by this water right. These 111.7 acres have been in the water bank since 07/20/15.
- G. Has any portion of this water right undergone a period of five or more consecutive years of non-use? Yes □ No ☑ If yes, describe the circumstances and attach evidence to demonstrate how the water right has not been lost through forfeiture (Attachment 4G). See Section 42-223, Idaho Code for exceptions to forfeiture. Your application may be denied if forfeiture concerns are not addressed.
- H. Is this water right involved in any other IDWR process, such as an application for transfer or a mitigation plan?
 If yes, describe.
 Yes No 🖌

APPLICATION TO SELL OR LEASE A WATER RIGHT

(Continued)

5. SALE/LEASE AGREEMENT

- A. Is the water right, or portion thereof, offered to the Idaho Water Resource Board (IWRB) for sale or lease []? If lease, specify the years when the use of water will be suspended: $\frac{2020}{(Year)}$ to $\frac{2024}{(Year)}$ (maximum lease period 5 calendar years).
- B. Show the minimum payment acceptable to the seller/lessor. The minimum payment may be shown as the "current rental rate" as established by the IWRB. Include the method of determining the minimum payment if other than the current rental rate. Current rental rate

I hereby assert that the information contained in this application is true to the best of my knowledge, and that I have the authorities necessary to offer this water right for sale or lease to the Idaho Water Resource Board.

The Designated Applicant acknowledges the following:

- 1. Payment to the Designated Applicant is contingent upon the sale or rental of the water right from the Bank.
- 2. While a water right is in the Bank, the seller/lessor of the water right may not use the water right, even if the water right is not rented from the Bank.
- A water right accepted into the Bank stays in the Bank until the Designated Applicant receives written 3. confirmation from the Board or Water Supply Bank that the water right has been released from the Bank.
- While a water right is in the Bank, forfeiture is stayed. 4.
- 5. Acceptance of a water right into the Bank does not, in itself, confirm the validity of the water right or any element of the water right.

Signature of Designated Applicant

Signature of Authorized Representative

Jimmy Kramer Printed Name

Marianne Kramer

Printed Name

12~11-19 Date 12-11-19

Mail to: Idaho Department of Water Resources P.O. Box 83720 Boise, ID 83720-0098

Page 4

Complete Attachment 2 if only a portion of the water right is offered to the Bank.

ATTACHMENT 2

DESCRIPTION OF A WATER RIGHT PORTION OFFERED TO THE WATER SUPPLY BANK

| 1. | Water Right Number | Nature of Use | Leased Rate (cfs) | Leased Volume (af) | Leased Acres (ac) |
|----|--------------------|----------------|----------------------|-----------------------|-------------------|
| | 37-22231 | Irrigation | 2.22 | | 111.3 |
| | | | | | |
| | | | | | |
| | | Total Amounts: | 2.22 | | 111.3 |
| | | | 4 | | |

2. Source of water _____ Spring Creek tributary to _____ Camas Creek

3. Point(s) of diversion:

| Тwp | Rge | Sec | Lot | 1/4 | 1/4 | 1/4 | County |
|---------|-----|-----|-----|-----|-----|-----|--------|
| 02S 15E | 15E | 14 | | NW | SW | SE | CAMAS |
| | | | | | | | |
| | | | | | | | |
| | | | | | | | 17 |
| | | | | | | | |
| | | | | | | | |

ATTACHMENT 1A

Additional Water Right Holders Party to the Lease Application

For the water right on this application, list all owners (individuals or business entities) of the right or the property to which it is appurtenant. All water right holders must sign a Water Supply Bank Lease Application. However, only the Designated Applicant needs to provide a completed IRS Form W-9 (Attachment 1B). All correspondence and any financial payment associated with the rental of this water right will be directed to the Designated Applicant. If additional space is needed to list any other water right holders, attach a second copy of Attachment 1A.

If submitting multiple applications, it is only necessary to complete one Attachment 1A for the group of applications. List each water right below.

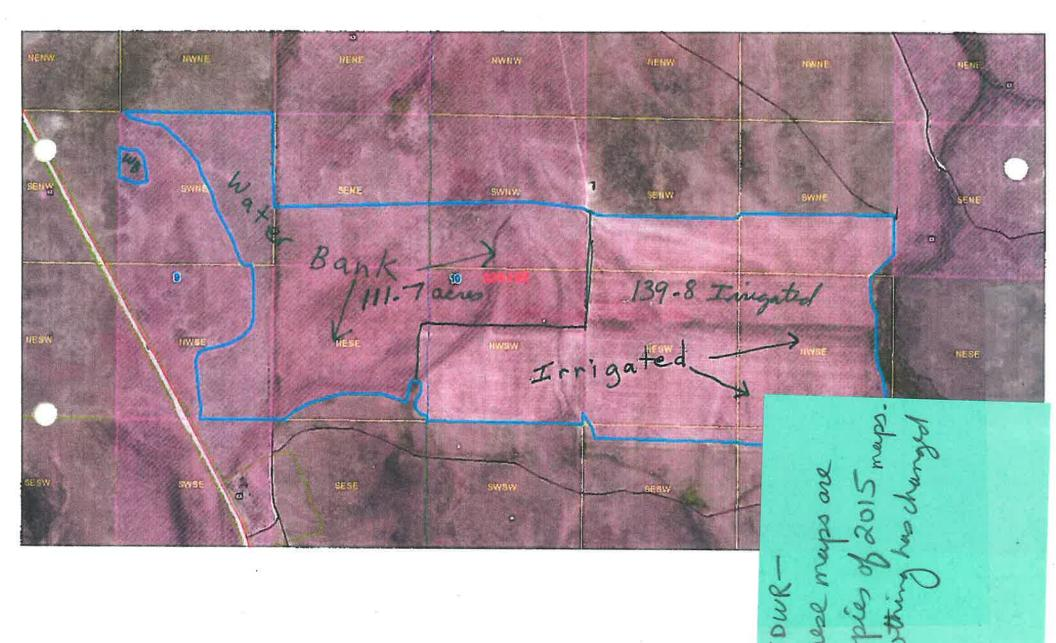
Water Right No(s). 37-22231, 37-22232

| | Designated Applicant | Applicant #2 | Applicant #3 |
|--------------------------|--|---|--|
| Name | Jimmy Kramer | Marianne Kramer | |
| Mailing Address | 478 E 400 S Fairfield, ld 83327 | 478 E 400 S Fairfield, ld 83327 | |
| Phone Number | (208) 358-2578 | (208) 731-2378 | |
| Email Address | remarkj@hughes.net | remarkj@hughes.net | |
| Applicant Declaration | As Designated Applicant, I submit this lease application on behalf of all other water right holders. | I authorize the Designated Applicant to submit this application on my behalf. | l authorize the Designated Applicant to submit this application on my behalf. |
| Signature | fin & theme | Marianne Veanner | |

| | 4 Applicant #4 | Applicant #5 | Applicant #6 |
|--------------------------|---|---|---|
| Name | | | |
| Mailing Address | | | |
| Phone Number | | | |
| Email Address | | | |
| Applicant Declaration | I authorize the Designated Applicant to submit this application on my behalf. | I authorize the Designated Applicant to submit this application on my behalf. | I authorize the Designated Applicant to submit this application on my behalf. |
| Signature | | | |

139-8 acres is Trrigated . 111-7 acres is Water Bank .

IDWR MAP



251.5 total aces of water signi -139.8 total acres of unigatien 111.7 leased to water bank

RECEIVED

FSA MAP

FEB 1 0 2015

DEPARTMENT OF WATER RESOURCES

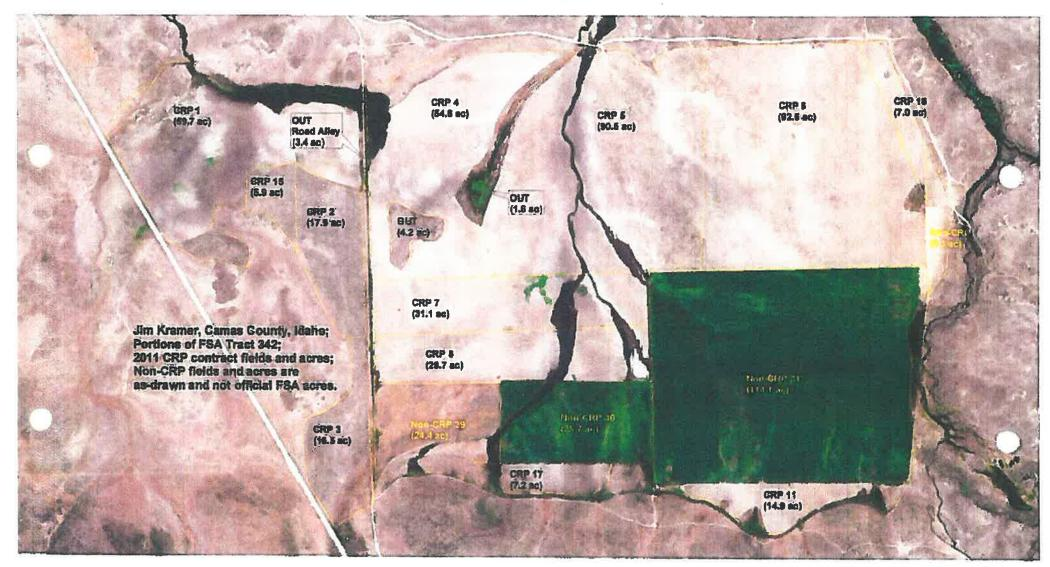


 Image of is green 13'9-8

 Water bank yellen 11'7

 Department of Water Resources

 Water Right

 37-22232,22233

 Jack 1

 Jack 1

 Jack 1

 Jack 1

 Jack 2

 Water Right

 State of idaho

 Department of Water Resources

 Water Right

 State of idaho

 Department of Water Resources

 RECEIVED

 Water Right

 State of idaho

 Department of Water Resources

 RECEIVED

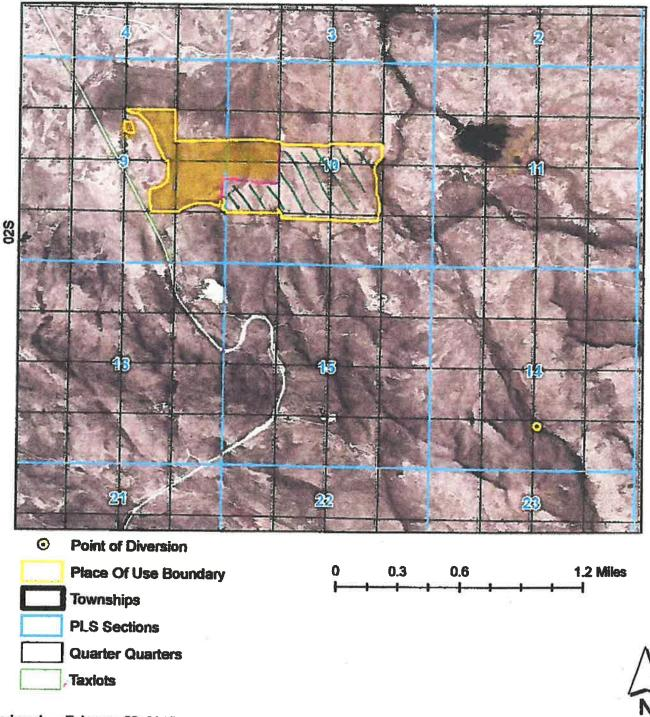
 Water Right

 State of idaho

 Department of Water Resources

 Provide the state of the state of the state of the state of the water use listed above and point(s) of diversion of this right as currently derived from interpretations of the paper records and is used solely for illustrative purposes. Discrepancies between the computer representation and the permanent document file will be resolved in favor of the actual water right documents in the water right file.

15E



Map produced on February 02, 2015



State of Id? DEPARTMENT OF WATER RESOL

322 E Front Street, Suite 648 • PO Box 83720 • Boise ID 83720-0098 Phone: (208) 287-4800 • Fax: (208) 287-6700 Website: idwr.idaho.gov • Email: idwrinfo@idwr.idaho.gov

BRAD LITTLE Governor

February 24, 2020

GARY SPACKMAN Director

JIMMY D KRAMER 478 E 400 S FAIRFIELD, ID 83327

WATER SUPPLY BANK LEASE CONTRACT 1113 RE: FOR WATER RIGHTS 37-22231, 37-22232

Dear Lessor:

Water rights 37-22231, 37-22232 were leased into the Water Supply Bank (Bank) as of January 1, 2020, in accordance with the enclosed executed lease contract. Your water rights, as described on the lease contract, are considered leased into the Bank and should remain unused until they are formally released from the Bank. More information and further restrictions placed on your water rights while leased can be found in conditions of acceptance of the lease contract. Read the conditions of acceptance carefully.

The rights will automatically be released from the Bank on December 31, 2024, unless the rights are released earlier by the Water Resource Board (Board). On behalf of the Board, the Department of Water Resources (Department) can evaluate an early release of the lease contract upon your request. To release the water rights from the Bank prior to the release date, submit a written request on the Request to Release a Water Right from the Bank form. This form is available on our public website at www.idwr.idaho.gov. Please note your water rights may not be available for immediate release if they have been rented or are being considered for a future rental. Furthermore, it is at the discretion of the Department whether or not a water right can be released early from a lease contract.

If you have questions regarding this matter, please contact this office at bank@idwr.idaho.gov or 208-287-4800.

Singerely,

Wander Verbell Water Supply Bank

Enclosure: Executed Lease Contract

C: Corey Skinner - IDWR Southern Region Rusty Kramer – Water District 37B



State of Idaho DEPAR MENT OF WATER RESOURC

322 E Front Street, Suite 648 • PO Box 83720 • Boise ID 83720-0098 Phone: (208) 287-4800 • Fax: (208) 287-6700 Website: idwr.idaho.gov • Email: idwrinfo@idwr.idaho.gov

ITTLE BRADI Governor January 23, 2020

GARY SPACKMAN Director

JIMMY D KRAMER 478 E 400 S FAIRFIELD ID 83327

RE: APPLICATION TO LEASE WATER RIGHT 37-22231 & 37-22232 TO THE WATER SUPPLY BANK CONTRACT 1113

****TIME SENSITIVE RESPONSE REQUIRED***

Dear Applicant:

The Department of Water Resources has completed its review of your application to lease the abovementioned water right to the Water Supply Bank. I have enclosed two original Water Supply Bank Lease Contracts for your review and signature. Please sign and return ALL Lease Contracts within 14 days. Upon signature and return of the contracts, the Department will also sign the original contracts and return an executed copy to you. The Lease Contract is not considered final until you and the Department have both signed.

The right will automatically be released from the Bank on December 31, 2020, unless the right is released earlier by the Board, or upon your request. To release the right from the Bank prior to the release date, submit a written request on the Request to Release a Water Right from the Bank form. To propose a new lease period, submit a new Application to Sell or Lease a Water Right to the Water Supply Bank form along with applicable fees to the Department. These forms are available from any IDWR office or from our public website at http://www.idwr.idaho.gov. Please note your right may not be available for immediate release if it has been rented.

Please review the conditions of acceptance listed on the Lease Contract, including #3 which says: "While a right is in the bank, the lessor may not use the right without approval of the department even if the right is not rented from the bank. Any violation of the terms of this lease may result in enforcement procedures pursuant to Idaho Code § 42-351 for illegal diversion and use of water and may include civil penalties pursuant to Idaho Code § 42-1701B."

If you have questions regarding this matter, please contact this office at bank@idwr.idaho.gov or 208-287-4800.

Sincerely,

Water Supply Bank

Enclosures:

Proposed Lease Contracts Receipt #C108107

Hersley, Jean

From: Sent: To: Subject: Rusty Krame <waterdistrict37b@outlook.com> Friday, January 24, 2020 5:58 PM Hersley, Jean Re: WSB Lease for Kramer 37-22231 & 37-22232

I have no comments or concerns with this application.

Thank you Rusty Kramer

From: Hersley, Jean <Jean.Hersley@idwr.idaho.gov>
Sent: Thursday, January 23, 2020 8:24 AM
To: Skinner, Corey <Corey.Skinner@idwr.idaho.gov>; Rusty Kramer <waterdistrict37b@outlook.com>
Subject: WSB Lease for Kramer 37-22231 & 37-22232

Please let me know within 7 days if you have any comments or concerns with the attached lease. These acres have been in the Bank before.

Jean Hersley Idaho Dept Water Resources Technical Records Specialist II 208-287-4942

Hersley, Jean

From: Sent: To: Subject: Skinner, Corey Thursday, January 23, 2020 2:20 PM Hersley, Jean RE: WSB Lease for Kramer 37-22231 & 37-22232

No concerns from me.

From: Hersley, Jean Sent: Thursday, January 23, 2020 9:25 AM To: Skinner, Corey <Corey.Skinner@idwr.idaho.gov>; Rusty Kramer <waterdistrict37b@outlook.com> Subject: WSB Lease for Kramer 37-22231 & 37-22232

Please let me know within 7 days if you have any comments or concerns with the attached lease. These acres have been in the Bank before.

Jean Hersley Idaho Dept Water Resources Technical Records Specialist II 208-287-4942