WATER SUPPLY BANK LEASE CONTRACT No. 1035

This Lease Contract ("Lease") is between the Idaho Water Resource Board ("Board"), and

LESSOR: MICHAEL W VAUGHAN

26500 S OLD MALAD HWY

DOWNEY, ID 83234-0266

RECEIVED

JAN 27 2029

DEPARTMENT OF WATER RESOURCES

RECITALS

- 1. The Board is authorized under chapter 17, title 42, Idaho Code to operate a water supply bank and to contract with lessors to act as an intermediary in facilitating the rental of water.
- 2. The Lessor has filed a completed application to lease water rights described below into the Water Supply Bank on forms supplied by the Idaho Department of Water Resources and received by the Department on September 03, 2019.
- 3. The Director of the Idaho Department of Water Resources has reviewed the application for compliance with the Water Supply Bank rules and has approved the Lease subject to conditions listed below.

NOW, THEREFORE, in consideration of the mutual covenants and contracts herein contained, and other good and valuable consideration, the receipt of which is hereby acknowledged, the parties hereto agree as follows:

1. **WATER RIGHTS**: The Lessor shall lease and the Board shall accept into the Bank the Applicant's water rights described as follows:

Summary of Water Rights or Portions Leased to the Bank

Water Right No.	Priority Date	Source	Diversion Rate (CFS)	Diversion Volume (AF)	Acres (AC)
29-13812	9/14/1962	GROUND WATER	0.24	59.5	17.0
Combined L	ease Totals	400 400 9	0.24	59.5	17.0

2. **COMPENSATION**: The Lessor shall accept and the Board shall pay compensation determined by the amount of water rented under the following rental rate during such times as the water is rented from the Bank over the term of this Lease.

Minimum Payment Acceptable: Current Rental Rate

- 3. **TERM OF LEASE**: The term of this lease shall be January 1, 2020 to December 31, 2024. This Lease shall bind the parties and take effect when both parties have signed it.
- 4. **WATER SUPPLY BANK CONDITIONS OF ACCEPTANCE**: The Lessor shall abide by all terms and conditions contained in the Water Supply Bank Conditions of Acceptance, attached hereto as "Attachment A" and incorporated herein by this reference.

WATER SUPPLY BANK LEASE CONTRACT No. 1035

- 5. CHANGE OF WATER RIGHT: This lease specifies water right elements including but not limited to: diversion rates; diversion volumes; number of acres authorized to be irrigated; places of use; points of diversion; beneficial uses; and seasons of use. During the term of this lease, if a water right is administratively changed due to a water right split and renumbering, this lease may be reduced by an equal amount to reflect the water right elements as legally defined under the water right. If a lease contract cannot be reduced sufficient to reflect the legal definition of a water right as amended through a water right split and/or water right transfer, the Board may release the water right from the Water Supply Bank.
- 6. ASSIGNMENT OF CONTRACT: This lease is between the Board and the Lessor, who is the recognized owner or designated representative of the recognized owners of water rights described herein. Should ownership of any part of a water right herein described change during the term of this lease, either through a water right split, a water right transfer, sale of property to which the water right is appurtenant, or through any other recognized water right reassignment, the lease benefits and obligations to the conditions of acceptance for any such water rights will be assigned to the new owners.
- 7. **DUPLICATE ORIGINAL**: This Lease is executed in duplicate. Each of the documents with an original signature of each party shall be an original.



WATER SUPPLY BANK LEASE CONTRACT No. 1035

IN WITNESS WHEREOF, the parties have executed this Contract on the date following their respective signatures.

LESSOR:	MICHAEL W VAUG	SHAN				
	26500 S OLD MALA	AD HWY				
ву_ <i>-</i> м/	DOWNEY, ID 8323	4-0266)				
	Owner	and the same of th				
	1-23-2020	0				
		·				
322 East Fron P.O. Box 8372 Boise, ID 8372	20	RD		Date	02/21/20	
	esource Board		The state of the s	i.		
_ease approve	ed by IDWR	Thinns		Date	2/21/20	
	10 10	/ V V	140			

WATER SUPPLY BANK LEASE CONTRACT No. 1035

ATTACHMENT A WATER SUPPLY BANK CONDITIONS OF ACCEPTANCE

The water rights or portions thereof leased to the bank are described as follows:

Source and Location of Point(s) of Diversion for Water Right No(s): 29-13812

GROUND WATER	SENW	Sec. 7	Twp 11S	Rge 37E	BANNOCK County
GROUND WATER	SESESW	Sec. 7	Twp 11S	Rge 37E	BANNOCK County
GROUND WATER	SESW	Sec. 7	Twp 11S	Rge 37E	BANNOCK County

	1. Jh	Seas	on of	Use	Diversion	Volume
Water Right	Beneficial Use	From		То	Rate (CFS)	(AF)
29-13812	IRRIGATION!	04/01	to	11/01	0.24 cfs	59.5 AF
	819	No.		Totals:	0.24 cfs	59.5 AF

PLACES OF USE TO BE IDLED UNDER THIS LEASE: IRRIGATION

Twp	Rng	Sec		N	E			N/	N	1		SV	N			S	E		Totala
TWP	ixiig	Sec	NE	NW	SW	SE	NE	NW	SW	SE	NE	NW	SW	SE	NE	NW	SW	SE	Totals
118	37E	7					3.0	- Contract	- 18	8	3.0	pe		3.0					9.0
118	37E	18					71			W.	3.5	-	h	4.5					8.0

Total Acres: 17.0

ADDITIONAL CONDITIONS OF ACCEPTANCE

- 1. The water rights referenced above will be rented from the bank at the current rental rate.
- 2. There is no rental payment to the lessor of the water right if the right or a part thereof is not rented from the bank.
- 3. While a right is in the bank, the lessor may <u>not</u> use the right without approval of the Department even if the right is not rented from the bank. Any violation of the terms of this lease may result in enforcement procedures pursuant to Idaho Code § 42-351 for illegal diversion and use of water and may include civil penalties pursuant to Idaho Code § 42-1701B.
- 4. A right accepted into the bank stays in the bank until the Board releases it, or the lease term expires. A right may be released from the bank upon request, provided the Board approves the release. Unless approved by the Department, leased rights may not be immediately available for release.
- 5. While a water right is in the bank, forfeiture provisions are stayed pursuant to Idaho Code § 42-223(5).
- 6. Rental of water under this right is subject to the limitations and conditions of approval of the water right.
- 7. Failure of the right holder to comply with the conditions of acceptance is cause for the Director to rescind acceptance of the lease.


WATER SUPPLY BANK LEASE CONTRACT No. 1035


- 8. Acceptance of a right into the bank does not, in itself, confirm the validity of the right or any elements of the water right, or improve the status of the right including the notion of resumption of use. It does not preclude the opportunity for review of the validity of this water right in any other Department application process.
- 9. In accordance with Idaho Code § 42-248 and § 42-1409(6), all owners of water rights are required to notify the Department of any changes in mailing address or change in ownership of all or part of a water right. Notice must be provided within 120 days of the change.
- 10. If a water right leased into the Water Supply Bank is sold or conveyed during the lease term, and if the leased right was rented, the rental proceeds will be disbursed in the following manner regardless of any arrangements between the buyer(s) and seller(s) to the contrary:
 - a. Rental payments will go to the lessor(s) of record at the beginning of the rental season, even if the Department processes a Notice of Change in Water Right Ownership during the rental season.
 - b. New lessor(s) of record will receive payment for any subsequent rental seasons.
- 11. The water right(s) is leased to the bank subject to all prior water rights and shall be administered in accordance with Idaho law and applicable rules of the Department of Water Resources.
- 12. The unleased portion of this right is limited to 2.52 cfs for 177 acres.
- 13. The unleased portion of this right when combined with all other rights shall provide no more than 0.02 cfs per acre nor more than 3.5 afa per acre at the field headgate for irrigation of the place of use.
- 14. Rights 29-2366, 29-10077, and the unleased portion of 29-13812 when combined shall not exceed a total diversion rate of 4.92 cfs.
- 15. Use of water under this right may be regulated by a watermaster with responsibility for the distribution of water among appropriators within a water district. At the time of this approval, this water right is within State Water District No. 29H.
- 16. After specific notification by the Department, the right holder shall install a suitable measuring device or shall enter into an agreement with the Department to use power records to determine the amount of water diverted and shall annually report the information to the Department.
- 17. Pursuant to Idaho Code § 42-1412(6), this water right is subject to such general provisions necessary for the definition of the rights or for the efficient administration of water rights as determined by the Snake River Basin Adjudication court in the final unified decree entered 08/26/2014.

Idaho Water Resource Board Water Supply Bank Lease Contract No. 1035

29-13812 Effective until December 31, 2024

This map depicts the **place of use to be idled** pursuant to the lease contract and is attached to the contract solely for illustrative purposes.







Designated Applicant Michael and Shelley Vaughan

(Select one owner – see item 1A on the application)

SEP 0 9 2019

STATE OF IDAHO WATER RESOURCE BOARD RECEIVED SEP U 3 2019

(One water right per application)

Water Right No. 29-13812

DEPARTMENT OF WATER RESOURCES

APPLICATION TO SELL OR LEASE A WATER RIGHT astern Region TO THE WATER SUPPLY BANK

		All it		REMENT CHECKLIST Attached (Yes) or Not Applicable (N/A)
		Yes		
		V	Completed Application to Sell or	Lease a Water Right to the Water Supply Bank.
		V	application and the water rights h rate or volume, the total fee for a must be used to irrigate the same	00 per water right. If you are submitting more than one lease have an overlapping, common place of use, or a common diversion all water rights is \$500.00. For places of use, multiple water rights to lands in order to qualify for the joint filing fee. Individual filing is that share a common permissible place of use but which cover ble place of use.
		✓	Confirmation this form has been p	printed single sided, per requirement of the Water Supply Bank.
Attachment	N/A	Yes		
1 A	✓		Signatures and contact information application.	on for all owners of the water right to be leased or sold on this
1B	\checkmark		An Internal Revenue Service (IRS) Form W-9 for the Designated Applicant.
1C		\checkmark	Notice of Change in Water Right (Ownership form (accessible from www.idwr.idaho.gov).
1D		✓	represent the Designated Applica	rized representative and documentary proof they are authorized to nt on this application. If the Designated Applicant is a business, ization or association, include documents identifying officers of the entity.
2	\checkmark		Description of a water right portio	n offered to the Water Supply Bank.
3	V			pecific location where irrigated acres will be dried up, or where a pended. You have the option of printing a map using the map tool .idaho.gov.
4A		√	Written consent from irrigation dis	strict or water delivery company.
4G	V		Evidence demonstrating the water <u>Code</u> .	right has not been forfeited pursuant to Section 42-222(2), Idaho
Department Us	se Only			
Fee Amount \$	250.	-	Received By:	Date Received: 9 3 2019 Receipt # 6045 291
W-9 received?	Yes 🗌	No 💢	(Route W-9 to Fiscal)	Name on W-9:

APPLICATION TO SELL OR LEASE A WATER RIGHT

(Continued)

1. CONTACT INFORMATION

A.	This application must be completed by a Designated Appli to the Water Supply Bank. If there are additional current of to represent them on this application by completing and sig	owners, the	ose individuals must authorize the De	esignated A	r leased pplicant	
	Designated Applicant Michael and Shelley Vaughan					
	Mailing Address PO Box 266, Downey, ID 83234					
	Street Email Address mvaughan4186@aol.com	City	State Phone Number 208-390-3832	Zip Code		
	 ☐ The Designated Applicant is the sole owner of the water OR ☐ The Designated Applicant is representing additional water of the water OR 		ing sold or leased to the Water Supply			
B.	Has the Designated Applicant submitted an IRS Form W-9 If no, complete the form and attach to this application (Attachmer	to this De	-	Yes 🗌	No 🗸	
C.	Are all applicants on this form listed in IDWR's records as the current owners of the water right? Yes No If no, attach a <i>Notice of Change in Water Right Ownership</i> form along with the required documentation and fee (Attachment 1C).					
D.	Is this application being completed by an authorized repress If yes, representatives (includes employees of Designated Applica of their authority to represent the Designated Applicant (Attachmet	int compan	f the Designated Applicant? ies) must complete this section and submi	Yes t documentar	No ✓ y proof	
	Name of Representative	_ Organiz	zation			
	Professional Title					
	Mailing Address					
	Send all correspondence for this application to the reproof					
	Send original correspondence to the Designated Applic	ant and co	opies to the representative.			
DE	SCRIPTION OF WATER RIGHT OFFERED TO THE B	BANK				
	The full water right is being offered to the Bank. OR					
V	A part of the water right is being offered to the Bank. If a portion of the water right is being offered, complete Attachme	ent 2.				

3. MAP

2.

Attach a map of the point(s) of diversion and place(s) of use proposed to be idled by this lease application. Make sure the idled place of use is outlined and annotated with legal land descriptions (Township, Range, Section and Quarter-Quarters) or with GPS coordinates. For irrigation purposes, mark the number of acres you desire to idle. If the water right proposed for lease is located within a permissible place of use (PPU) and portions of the PPU will continue to receive water from non-leased water rights, clearly outline on a map the acres within the PPU that will continue to be irrigated, as well as acres that will be idled during the lease term. Label the map **Attachment 3**.

APPLICATION TO SELL OR LEASE A WATER RIGHT

(Continued)

4. GENERAL INFORMATION

0	ENERGE IN ORMATION
A.	Is the diversion works or system owned or managed by an irrigation district or water delivery company? Yes No If yes, provide written consent from the company, corporation or irrigation district authorizing the proposed sale or lease (Attachment 4A).
	If your water right is delivered through a canal, lateral or ditch operated by a canal company, irrigation district, or similar delivery entity, your lease request must include written consent from the company, district, or similar entity for your removal of water from its system pursuant to Section 42-108, Idaho Code and IDAPA WSB Rule 37.02.03.25.02e.
В.	Please provide a description of the current water diversion and delivery system.
	Three ground water wells supply water to a common mainline to irrigate 321.3 acres. 17 acres of the 321.3 have
	been taken out of production in the last five years. These 17 acres are being offered into the WSB.
C.	Describe any other water rights used for the same purpose at the same place of use as the water right being offered to the Bank. 29-2366, 29-13812 and 29-10077 share a common 321.3-acre place of use, but are not stacked (their
	individual acre limits add up to 321.3 acres). We propose putting 17 acres of water right 29-13812 into the bank,
	but none of the other two rights.
D.	Are any of the water rights identified in Section 4C stacked with the water right proposed for lease? Yes No 🗸 Stacked water rights are used together to achieve a common beneficial use, such as irrigation of the same lands. Stacked water rights
	cannot be separated and must be jointly leased to the Water Supply Bank. Stacked water rights qualify for the multiple fee payment of \$500.
E.	Will the present place of use continue to receive water from any other source?
	If yes, explain the relationship between the different water sources and how enlargement of the authorized use will not occur
	if this water right is leased.
F.	Identify annual volumes and/or rates of water diverted in the last 5 years to accomplish the beneficial use authorized by this water right0.24 cfs and 59.5 acre-feet of water right 29-13812 have been used to irrigate the 17 acres being offered to the WSB.
G.	Has any portion of this water right undergone a period of five or more consecutive years of non-use? Yes No
	If yes, describe the circumstances and attach evidence to demonstrate how the water right has not been lost through forfeiture
	(Attachment 4G). See Section 42-223, Idaho Code for exceptions to forfeiture. Your application may be denied if forfeiture
	concerns are not addressed.
Н.	Is this water right involved in any other IDWR process, such as an application for transfer or a mitigation plan?
	If yes, describe. Yes □ No ✓

APPLICATION TO SELL OR LEASE A WATER RIGHT

(Continued)

5.	SA	LE	/L	EA	SE	AG	RE	EMEI	VТ
----	----	----	----	----	----	----	----	------	----

J .	SA	ALE/LEASE AGREEWIEN								
	A.	Is the water right, or portion thereof, offered to the Idaho Water Resource Board (IWRB) for sale ☐ or lease ✓?								
		If lease, specify the years when the use of water will be suspended: 2020 to 2024 (maximum lease period 5 calendar years).								
	B.	Show the minimum payment acceptable to the seller/lessor. The minimum payment may be shown as the "current rental rate"								
		as established by the IWRB. Include the method of determining the minimum payment if other than the current rental rate.								
		current rental rate								
I he	ereb	y assert that the information contained in this application is true to the best of my knowledge, and that I have the								
aut	hori	ties necessary to offer this water right for sale or lease to the Idaho Water Resource Board.								
	The	e Designated Applicant acknowledges the following:								
		1. Payment to the Designated Applicant is contingent upon the sale or rental of the water right from the Bank.								
		2. While a water right is in the Bank, the seller/lessor of the water right may not use the water right, even if the water right is not rented from the Bank.								
		3. A water right accepted into the Bank stays in the Bank until the Designated Applicant receives written confirmation from the Board or Water Supply Bank that the water right has been released from the Bank.								
		4. While a water right is in the Bank, forfeiture is stayed.								
		5. Acceptance of a water right into the Bank does not, in itself, confirm the validity of the water right or any element								
		of the water right.								
2	2/	The Vaugen Michael Vaughan 1-3-19								
Sign	ayar	e of Designated Applicant Printed Name Date								
_	0 -	-00 2 8 Shall 2-19								
Sign	afur	e of Authorized Representative Printed Name Date								
S.B.		Date 1 miled Painter								

Mail to:

Idaho Department of Water Resources
P.O. Box 83720
Boise, ID 83720-0098

ATTACHMENT 1A

Additional Water Right Holders Party to the Lease Application

For the water right on this application, list all owners (individuals or business entities) of the right or the property to which it is appurtenant. All water right holders must sign a Water Supply Bank Lease Application. However, only the Designated Applicant needs to provide a completed IRS Form W-9 (Attachment 1B). All correspondence and any financial payment associated with the rental of this water right will be directed to the Designated Applicant. If additional space is needed to list any other water right holders, attach a second copy of Attachment 1A.

If submitting multiple applications, it is only necessary to complete one Attachment 1A for the group of applications. List each water right below.

Water Right No(s).

	Designated Applicant	Applicant #2	Applicant #3
Name			
Mailing Address			
Phone Number			
Email Address			
Applicant Declaration	As Designated Applicant, I submit this lease application on behalf of all other water right holders.	I authorize the Designated Applicant to submit this application on my behalf.	I authorize the Designated Applicant to submit this application on my behalf.
Signature			

	Applicant #4	Applicant #5	Applicant #6
Name			
Mailing Address			
Phone Number			
Email Address			
Applicant Declaration	I authorize the Designated Applicant to submit this application on my behalf.	I authorize the Designated Applicant to submit this application on my behalf.	I authorize the Designated Applicant to submit this application on my behalf.
Signature			

Complete Attachment 2 if only a portion of the water right is offered to the Bank.

ATTACHMENT 2

DESCRIPTION OF A WATER RIGHT PORTION OFFERED TO THE WATER SUPPLY BANK

1.	Water Right 29-13812			Nature of Irrigati			cfs)	Leased Volume (af) 59.5 af	Leased Acres (ac) 17 acres				
						5 			17 acres				
			Tota	l Amounts:		0	.24 cfs	59.5 af					
2.	Source of v	vater	G	round Wa	ter	trib	utary to						
3.	Point(s) of	diversion:											
	Twp	Rge	Sec	Lot	1/4	1/4	1/4	County	y				
	T11S	37E	7			SE	NW	Bannock					
						SE	SW	Bannock					
					SE	SE	SW	Bannoo	ck				

STATE OF IDAHO

DEPARTMENTOF WATER RESOURCES

APPLICATION FOR TRANSFER OF WATER RIGHT PART 2B

IF ONLY A PORTION OF THE RIGHT IS PROPOSED TO BE CHANGED, DESCRIBE THE PORTION BEING CHANGED AS IT APPEARS BEFORE THE REQUESTED CHANGES

	Complete and attach one copy of Part 2	B for each right for	which only a portion	is proposed to be changed.
--	--	----------------------	----------------------	----------------------------

Right Number: 29-13812

1. amount	0.24 / 59.5 (cfs/ac-ft) for	Irrigation purposes from	4/1 to	11/1
amount	for	purposes from	to	
amount	for	purposes from	to	
amount	for	purposes from	to	
amount	for	purposes from	to	
amount	for	purposes from	to	
amount	for	purposes from	to	
amount_	for	purposes from	to	

2. Lands irrigated or place of use: (If irrigation, identify with number of acres irrigated per 1/4 1/4 tract.)

Rge		NE 1/4				NW 1/4				SW 1/4				SE 1/4				Acre
	Sec	NE	NW	sw	SE	NE	NW	sw	SE	NE	NW	sw	SE	NE	NW	sw	SE	Totals
37E	7					5				2			4					11
	18									3			3					6
															-			
																	-	
				_														
		37E 7	37E 7	Rge Sec NE NW 37E 7	Rge Sec NE NW SW 37E 7	NE NW SW SE 37E 7	Nge Sec NE NW SW SE NE 37E 7 5 5	Nge Sec NE NW SW SE NE NW 37E 7	NE NW SW SE NE NW SW 37E 7 5 5 5	Nge Sec NE NW SW SE NE NW SW SE 37E 7 0 0 5 0	Nge Sec NE NW SW SE NE NW SW SE NE 37E 7 7 5 5 2 2	Nge Sec NE NW SW SE NE NW SW SE NE NW 37E 7	Nge Sec NE NW SW SE NE NW SW SE NE NW SW 37E 7 0 0 5 0 0 2 0 0	Nge Sec NE NW SW SE NE NW SW SE NE NW SW SE 37E 7 7 5 5 2 2 4 4	Nge Sec NE NW SW SE NE NW SW SE NE NW SW SE NE 37E 7 7 5 5 2 2 4 4	Rge Sec NE NW SW SE NE NW SW SE NE NW SW SE NE NW 37E 7 0 0 5 0 0 2 0 4 0 0	Nge Sec NE NW SW SE NE NW SW SE NE NW SW SE NE NW SW 37E 7 7 5 5 2 2 4 7 7 7 7 7 7 7 8 7 8 7 8 7 8 7 8 7 8 7 8	Rge Sec NE NW SE NE NW SW SE NE NW SW SE NE NW SW SE 37E 7 7 2 4 4 7

Total Acres (for irrigation use)	17
----------------------------------	----

IDAHO DEPARTMENT OF WATER RESOURCES Proof Report

9/3/2019

Water Right 29-13812

Owner Type Current Owner Name and Address

r MICHAEL W VAUGHAN

26500 S OLD MALAD HWY DOWNEY, ID 83234-0266

Current Owner

SHELLEY VAUGHAN

PO BOX 266

DOWNEY, ID 83234

Priority Date: 9/14/1962

Basis: Decreed Status: Active

Source

Tributary

GROUND WATER

Beneficial Use	<u>From</u> <u>To</u>	Diversion Rate	<u>Volume</u>
IRRIGATION	04/01 11/01	2.760 CFS	680.1 AF
	Total Diversion	2.760 CFS	680 1 AF

Source and Point(s) of Diversion

GROUND WATER	SENW	Sec. 7, Twp 11S, Rge 37E,	BANNOCK County
GROUND WATER	SESW	Sec. 7, Twp 11S, Rge 37E,	-
GROUND WATER	SESESW	Sec. 7, Twp 11S, Rge 37E,	BANNOCK County

Place Of Use

IRRIGATION within BANNOCK County

14				N	E			N	W			S	W			S	E		
Twp	Rng	Sec	NE	NW	SW	SE	NE	NW	SW	SE	NE	NW	SW	SE	NE	NW	SW	SE	Totals
11S	37E	7					39.0			39.0	39.0			39.0					156.0
118	37E	18		10.0			39.0			40.0	38.0			38.3					165.3

Right Acre Limit: 194.3

POU Total Acres: 321,3

Conditions of Approval:

- 1. Diversion of water from the additional well(s) authorized under Transfer 79156 located in SESESW, Sec. 7, T11S, R37E shall not exceed a total combined maximum diversion rate of 2.90 cfs
- 2. X27 This right is limited to the irrigation of 194.3 acres within the authorized place of use described above in a single irrigation season.
- 3. X35 Rights 29-2366, 29-13812 and 29-10077 when combined shall not exceed a total diversion rate of 5.16 cfs, a total annual maximum diversion volume of 1124.6 af at the field headgate, and the irrigation of 321.3 acres.
- 4. 01M After specific notification by the Department, the right holder shall install a suitable measuring device or shall enter into an agreement with the Department to use power records to determine the amount of water diverted and shall annually report the

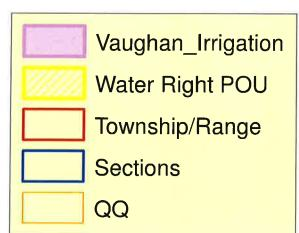
IDAHO DEPARTMENT OF WATER RESOURCES
Proof Report

9/3/2019

5.	R63	information to the Department. This right when combined with all other rights shall provide no more than 0.02 cfs per acre nor more than 3.5 afa per acre at the field headgate for irrigation of the lands above.
6.	046	Right holder shall comply with the drilling permit requirements of Section 42-235, Idaho Code and applicable Well Construction Rules of the Department.
7.	K01	Right No. 29-10077 is an enlargement of this right pursuant to Section 42-1426, Idaho Code.
8.	F06	The following rights are diverted through point(s) of diversion described above: 29-2366, 29-13812, 29-10077
9.	T07	The right holder shall accomplish the change authorized by this transfer within one year(s) of the date of this approval.
10.	T08	Failure of the right holder to comply with the conditions of this transfer is cause for the Director to rescind approval of the transfer.
11,	T19	Pursuant to Section 42-1412(6), Idaho Code, this water right is subject to such general provisions necessary for the definition of the rights or for the efficient administration of water rights as may be determined by the Snake River Basin Adjudication court at a point in time no later than the entry of the final unified decree.

Vaughan - Water Supply Bank Lease






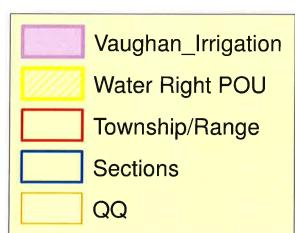
2017 Aerial Photo

0 750 1,500 Feet



Vaughan - Water Supply Bank Lease





2017 Aerial Photo

0 750 1,500 Feet





State of Ida DEPARTMENT OF WATER RESOURCES

322 E Front Street, Suite 648 • PO Box 83720 • Boise ID 83720-0098

Phone: (208) 287-4800 • Fax: (208) 287-6700

Website: idwr.idaho.gov • Email: idwrinfo@idwr.idaho.gov

BRAD LITTLE Governor

GARY SPACKMAN Director

February 24, 2020

MICHAEL W VAUGHAN 26500 S OLD MALAD HWY DOWNEY, ID 83234-0266

RE: WATER SUPPLY BANK LEASE CONTRACT 1035

FOR WATER RIGHTS 29-13812

Dear Lessor:

Water rights 29-13812 were leased into the Water Supply Bank (Bank) as of January 1, 2020, in accordance with the enclosed executed lease contract. Your water rights, as described on the lease contract, are considered leased into the Bank and should remain <u>unused</u> until they are formally released from the Bank. More information and further restrictions placed on your water rights while leased can be found in conditions of acceptance of the lease contract. Read the conditions of acceptance carefully.

Please fill out and return the enclosed W-9 form for accurate payment should your water right be rented.

The rights will automatically be released from the Bank on **December 31, 2024**, unless the rights are released earlier by the Water Resource Board (Board). On behalf of the Board, the Department of Water Resources (Department) can evaluate an early release of the lease contract upon your request. To release the water rights from the Bank prior to the release date, submit a written request on the Request to Release a Water Right from the Bank form. This form is available on our public website at www.idwr.idaho.gov. Please note your water rights may not be available for immediate release if they have been rented or are being considered for a future rental. Furthermore, it is at the discretion of the Department whether or not a water right can be released early from a lease contract.

If you have questions regarding this matter, please contact this office at bank@idwr.idaho.gov or 208-287-4800.

Sincerely,

water Supply Dalik

Enclosure: Executed Lease Contract

Ja hell

W-9

c: James Ceffalo – IDWR Eastern Region Brad Maddox – Water District 29F



State of Id.) DEPARTMENT OF WATER RESOURCES

322 E Front Street, Suite 648 • PO Box 83720 • Boise ID 83720-0098

Phone: (208) 287-4800 • Fax: (208) 287-6700

Website: idwr.idaho.gov • Email: idwrinfo@idwr.idaho.gov

BRAD LITTLI Governor GARY SPACKMAN Director

January 14, 2020

MICHAEL W VAUGHAN 26500 S OLD MALAD HWY DOWNEY, ID 83234-0266

RE: APPLICATION TO LEASE WATER RIGHT 29-13812 TO THE WATER SUPPLY BANK CONTRACT 1035

****TIME SENSITIVE RESPONSE REQUIRED***

Dear Applicant:

The Department of Water Resources has completed its review of your application to lease the above-mentioned water right to the Water Supply Bank. I have enclosed two original Water Supply Bank Lease Contracts for your review and signature. Please sign and return ALL Lease Contracts within 14 days. To ensure accurate and timely payment, please fill out the enclosed W-9 and return it with the lease contracts. Upon signature and return of the contracts, the Department will also sign the original contracts and return an executed copy to you. The Lease Contract is not considered final until you and the Department have both signed.

The right will automatically be released from the Bank on **December 31, 2024**, unless the right is released earlier by the Board, or upon your request. To release the right from the Bank prior to the release date, submit a written request on the <u>Request to Release a Water Right from the Bank form</u>. To propose a new lease period, submit a new <u>Application to Sell or Lease a Water Right to the Water Supply Bank form along with applicable fees to the Department. These forms are available from any IDWR office or from our public website at http://www.idwr.idaho.gov. Please note your right may not be available for immediate release if it has been rented.</u>

Please review the conditions of acceptance listed on the Lease Contract, including #3 which says: "While a right is in the bank, the lessor may <u>not</u> use the right without approval of the department even if the right is not rented from the bank. Any violation of the terms of this lease may result in enforcement procedures pursuant to Idaho Code § 42-351 for illegal diversion and use of water and may include civil penalties pursuant to Idaho Code § 42-1701B."

If you have questions regarding this matter, please contact this office at bank@idwr.idaho.gov or 287-4800.

Sincerely,

Water Supply Bank

Enclosures: Proposed Lease Contracts

W-9

Ferguson, Justin

From:

Ferguson, Justin

Sent:

Tuesday, January 7, 2020 11:45 AM

To:

Cefalo, James; 'kilodog1@gmail.com'

Subject:

WSB Lease - Michael Vaughn

Attachments:

Lease Review Memo.docx; Draft Lease Contract Vaughn 29-13812.docx; Draft Lease

Vaughn 29-13812.pdf

Afternoon!

Attached is the draft lease contract, map, and review memo. Please let me know if you have any concerns or comments

Thank you!