WATER SUPPLY BANK LEASE CONTRACT No. 1126

This Lease Contract ("Lease") is between the Idaho Water Resource Board ("Board"), and

LESSOR:

J R SIMPLOT CO

SUPPORT DATA

RECEIVED

BOISE, ID 83707-002 N FILE # 35 -716 9

DEPARTMENT OF WATER RESOURCES

RECITALS

- 1. The Board is authorized under chapter 17, title 42, Idaho Code to operate a water supply bank and to contract with lessors to act as an intermediary in facilitating the rental of water.
- 2. The Lessor has filed a completed application to lease water rights described below into the Water Supply Bank on forms supplied by the Idaho Department of Water Resources and received by the Department on January 06, 2020.
- 3. The Director of the Idaho Department of Water Resources has reviewed the application for compliance with the Water Supply Bank rules and has approved the Lease subject to conditions listed below.

NOW, THEREFORE, in consideration of the mutual covenants and contracts herein contained, and other good and valuable consideration, the receipt of which is hereby acknowledged, the parties hereto agree as follows:

1. WATER RIGHTS: The Lessor shall lease and the Board shall accept into the Bank the Applicant's water rights described as follows:

Summary of Water Rights or Portions Leased to the Bank

Water Right No.	Priority Date	Source	Diversion Rate (CFS)	Diversion Volume (AF)	Acres (AC)
35-7169	3/9/1971	GROUND WATER	0.73	152.4	38.1
35-7373	1/18/1974	GROUND WATER	0.22	44.4	11.1
35-10422	7/31/1987	GROUND WATER	0.06	15.6	3.9
Combined L	imit Totals		0.78	212.2	53.1
Combined L	ease Totals		1.01	212.2	53.1

Summary of Water Rights Elements Rentable From the Bank

Water Right	Diversion Rate (CFS)	Diversion Volume (AF)	Acres (Limited) (AC)	Rate Per Acre (CFS/AC)	Volume Per Acre (AF/AC)
35-7169	0.73	152.4	38.1	0.02	4.0
35-7373	0.22	44.4	11.1	0.02	4.0
35-10422	0.06	15.6	3.9	0.02	4.0
Combined Limit Totals	0.78	212.2	53.1	0.02	4.0

* The water right elements rentable have been reduced from the water right elements leased to account for combined limits. SCANNED

WATER SUPPLY BANK LEASE CONTRACT No. 1126

2. **COMPENSATION**: The Lessor shall accept and the Board shall pay compensation determined by the amount of water rented under the following rental rate during such times as the water is rented from the Bank over the term of this Lease.

Minimum Payment Acceptable: Current Rental Rate

- 3. **TERM OF LEASE**: The term of this lease shall be January 1, 2020 to December 31, 2023. This Lease shall bind the parties and take effect when both parties have signed it.
- 4. WATER SUPPLY BANK CONDITIONS OF ACCEPTANCE: The Lessor shall abide by all terms and conditions contained in the Water Supply Bank Conditions of Acceptance, attached hereto as "Attachment A" and incorporated herein by this reference.
- 5. CHANGE OF WATER RIGHT: This lease specifies water right elements including but not limited to: diversion rates; diversion volumes; number of acres authorized to be irrigated; places of use; points of diversion; beneficial uses; and seasons of use. During the term of this lease, if a water right is administratively changed due to a water right split and renumbering, this lease may be reduced by an equal amount to reflect the water right elements as legally defined under the water right. If a lease contract cannot be reduced sufficient to reflect the legal definition of a water right as amended through a water right split and/or water right transfer, the Board may release the water right from the Water Supply Bank.
- 6. ASSIGNMENT OF CONTRACT: This lease is between the Board and the Lessor, who is the recognized owner or designated representative of the recognized owners of water rights described herein. Should ownership of any part of a water right herein described change during the term of this lease, either through a water right split, a water right transfer, sale of property to which the water right is appurtenant, or through any other recognized water right reassignment, the lease benefits and obligations to the conditions of acceptance for any such water rights will be assigned to the new owners.
- 7. **DUPLICATE ORIGINAL**: This Lease is executed in duplicate. Each of the documents with an original signature of each party shall be an original.

WATER SUPPLY BANK LEASE CONTRACT No. 1126

IN WITNESS WHEREOF, the parties have executed this Contract on the date following their respective signatures.

LESSOR:

J R SIMPLOT CO

1099 W FRONT ST PO BOX 27	
BOISE, ID 83707-0027	
Ву	
Title <u>James B. Alderman, Senior Vice Pr</u> eside	ent and Secretary
Date February 7,2020	•
IDAHO WATER RESOURCE BOARD	
322 East Front Street P.O. Box 83720	
Boise, ID 83720-0098	
T. I	
> Tallo	Date 02/27/20
By	Date
Idaho Water Resource Board	
P.	4 19
Lease approved by IDWR	Date02 77 70

Date 02 27 70

WATER SUPPLY BANK LEASE CONTRACT No. 1126

ATTACHMENT A WATER SUPPLY BANK CONDITIONS OF ACCEPTANCE

The water rights or portions thereof leased to the bank are described as follows:

Source and Location	of Point(s) of Diver	sion for Wa	ter Right No(s): 35-7373,	35-7169, 35-10422
GROUND WATER	NENWSW	Sec. 7	Twp 05S	Rge 31E	BINGHAM County
GROUND WATER	SWSESW	Sec. 6	Twp 05S	Rge 31E	BINGHAM County
GROUND WATER	SESWSE	Sec. 6	Twp 05S	Rge 31E	BINGHAM County
GROUND WATER	NWNENE	Sec. 7	Twp 05S	Rge 31E	BINGHAM County
GROUND WATER	NWNENW	Sec. 8	Twp 05S	Rge 31E	BINGHAM County

		Seas	on of	Use	Diversion	Volume
Water Right	Beneficial Use	From		То	Rate (CFS)	(AF)
35-7373	IRRIGATION	4/01	to	11/01	0.22 cfs	44.4 AF
35-7169	IRRIGATION	4/01	to	10/31	0.73 cfs	152.4 AF
35-10422	IRRIGATION	4/01	to	10/31	0.06 cfs	15.6 AF
		- Ner		Totals:	1.01 cfs	212.2 AF

PLACES OF USE TO BE IDLED UNDER THIS LEASE: IRRIGATION

Twp	Rng	Sec		N	E			N/	Ν			SV	٧			S			Totals
TWP	Titig	Sec	NE	NW	SW	SE	NE	NW	SW	SE	NE	NW	SW	SE	NE	NW	SW	ŞE	Totals
05S	31E	6										1.3	7.2	11.0					19.5
05S	31E	7					9.8	7.0	7.6	9.2									33.6

Total Acres: 53.1

ADDITIONAL CONDITIONS OF ACCEPTANCE

- 1. The water rights referenced above will be rented from the bank at the current rental rate.
- 2. There is no rental payment to the lessor of the water right if the right or a part thereof is not rented from the bank.
- 3. While a right is in the bank, the lessor may <u>not</u> use the right without approval of the Department even if the right is not rented from the bank. Any violation of the terms of this lease may result in enforcement procedures pursuant to Idaho Code § 42-351 for illegal diversion and use of water and may include civil penalties pursuant to Idaho Code § 42-1701B.
- 4. A right accepted into the bank stays in the bank until the Board releases it, or the lease term expires. A right may be released from the bank upon request, provided the Board approves the release. Unless approved by the Department, leased rights may not be immediately available for release.
- 5. While a water right is in the bank, forfeiture provisions are stayed pursuant to Idaho Code § 42-223(5).
- 6. Rental of water under this right is subject to the limitations and conditions of approval of the water right.


WATER SUPPLY BANK LEASE CONTRACT No. 1126

- 7. Failure of the right holder to comply with the conditions of acceptance is cause for the Director to rescind acceptance of the lease.
- 8. Acceptance of a right into the bank does not, in itself, confirm the validity of the right or any elements of the water right, or improve the status of the right including the notion of resumption of use. It does not preclude the opportunity for review of the validity of this water right in any other Department application process.
- 9. In accordance with Idaho Code § 42-248 and § 42-1409(6), all owners of water rights are required to notify the Department of any changes in mailing address or change in ownership of all or part of a water right. Notice must be provided within 120 days of the change.
- 10. If a water right leased into the Water Supply Bank is sold or conveyed during the lease term, and if the leased right was rented, the rental proceeds will be disbursed in the following manner regardless of any arrangements between the buyer(s) and seller(s) to the contrary:
 - Rental payments will go to the lessor(s) of record at the beginning of the rental season, even
 if the Department processes a Notice of Change in Water Right Ownership during the rental
 season.
 - b. New lessor(s) of record will receive payment for any subsequent rental seasons.
- 11. The water right(s) is leased to the bank subject to all prior water rights and shall be administered in accordance with Idaho law and applicable rules of the Department of Water Resources.
- 12. Rights 35-7169, 35-7373 and 35-10422 when combined shall not exceed a total diversion rate of 5.61 cfs, a total annual maximum diversion volume of 1535.8 af at the field headgate, and the irrigation of 383.9 acres.
- 13. The unleased portion of water right 35-7373 is limited to the irrigation of 79.9 acres within the authorized place of use in a single irrigation season.
- 14. The unleased portion of water right 35-7169 is limited to the irrigation of 275.9 acres within the authorized place of use in a single irrigation season.
- 15. Use of water under this right will be regulated by a watermaster with responsibility for the distribution of water among appropriators within a water district. At the time of this approval, these water rights are within State Water District No. 120.
- 16. Upon specific notification of the Department, the right holder shall install and maintain data loggers to record water usage information at the authorized point(s) of diversion in accordance with Department specifications.
- 17. Right No. 35-10422 is an enlargement of rights 35-7169 and 35-7373 pursuant to Section 42-1426, Idaho Code.
- 18. A lockable device subject to the approval of the Department shall be maintained on the diverting works in a manner that will provide the watermaster suitable control of the diversion.
- 19. This right when combined with all other rights shall provide no more than 0.02 cfs per acre nor more than 4.0 afa per acre at the field headgate for irrigation of the place of use.
- 20. The unleased portion of water right 35-10422 is for an enlargement of 28.1 acres within the place of use described for this right.
- 21. Water right 35-10422 is subordinate to all water rights with a priority date earlier than April 12, 1994, that are not decreed as enlargements pursuant to Section 42-1426, Idaho Code. As between water rights decreed as enlargements pursuant to Section 42-1426, Idaho Code, the earlier priority right is the superior right.

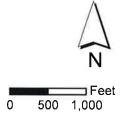
Idaho Water Resource Board Water Supply Bank Lease Contract No. 1126

35-7169, 35-7373 & 35-10422 Effective until December 31, 2023

This map depicts the **place of use to be idled** pursuant to the lease contract and is attached to the contract solely for illustrative purposes.







JAN 0 6 2020



APPLICATION TO SELL OR LEASE A WATER RIGHT TO THE WATER SUPPLY BANK

Designated Ap	plicant	J. R.	Simplot Company		Water Right No	35-7169)
	•	(Select	one owner - see item 1A on the application	n)	9	(One water	right per application)
Is this applica	tion beir	ng sub	mitted with a rental application a	as a lease/rental pa	ackage?	Yes 🗌	No 🗌
necessary docu	mentatio	on has	pared in accordance with the min been provided. This checklist is t do not meet the minimum requi	part of the lease	application and mu	ast be incl	uded with the lease
		All it	MIMUMUM REQUE ems must be checked as either			(N/A)	
		Yes					
		V	Completed Application to Sell or	Lease a Water Rig	ht to the Water Supp	oly Bank.	
		✓	Application filing fee of \$250. application and the water rights l rate or volume, the total fee for must be used to irrigate the sam fees are required for water right separate acres within the permiss	nave an overlapping all water rights is \$\frac{1}{2}\$ e lands in order to \$\frac{1}{2}\$ s that share a com-	g, common place of \$500.00. For places qualify for the join	use, or a count of use, must filing fee	common diversion ltiple water rights . Individual filing
		✓	Confirmation this form has been	printed single side	d, per requirement o	f the Water	Supply Bank.
Attachment	N/A	Yes					
1A		✓	Signatures and contact informati application.	on for all owners	of the water right	to be lease	ed or sold on this
1B	√		An Internal Revenue Service (IRS	S) Form W-9 for th	e Designated Applic	eant.	
1C	✓		Notice of Change in Water Right	Ownership form (a	ccessible from www	v.idwr.idah	o.gov).
1 D	√		Contact information for an authorized represent the Designated Application partnership, municipality, organic	ant on this applica	tion. If the Designa	ited Applic	ant is a business,
			authorized to sign or act on behal	f of the entity.			
2		✓	Description of a water right portion	on offered to the W	ater Supply Bank.		
3			A map that clearly outlines the sbeneficial use of water will be su on IDWR's website at: www.idw	spended. You have	-		-
4A	V		Written consent from irrigation d	istrict or water deli	very company.		
4G	V		Evidence demonstrating the water Code.	r right has not bee	n forfeited pursuant	to Section	42-222(2), Idaho
Department Us	e Only						
Fee Amount \$			Received By: KM	Date Received:	6-2020 Rec	eipt# C10	8144
W-9 received?		No [Name on W-9:			



APPLICATION TO SELL OR LEASE A WATER RIGHT

(Continued)

1. CONTACT INFORMATION

A. This application must be completed by a Designated Applicant who is a current owner of the water right being sold or leased to the Water Supply Bank. If there are additional current owners, those individuals must authorize the Designated Applicant to represent them on this application by completing and signing Attachment 1A of this application package. Designated Applicant J. R. Simplot Company Mailing Address P. O. Box 27 Boise, Idaho City State Zip Code Email Address vic.conrad@simplot.com Phone Number 208-336-2110 The Designated Applicant is the sole owner of the water right being sold or leased to the Water Supply Bank. The Designated Applicant is representing additional water right holders who have completed Attachment 1A. B. Has the Designated Applicant submitted an IRS Form W-9 to this Department within the last 2 years? Yes ✓ No ☐ If no, complete the form and attach to this application (Attachment 1B). C. Are all applicants on this form listed in IDWR's records as the current owners of the water right? Yes ✓ No 🗆 If no, attach a Notice of Change in Water Right Ownership form along with the required documentation and fee (Attachment 1C). D. Is this application being completed by an authorized representative of the Designated Applicant? Yes ✓ No ☐ If yes, representatives (includes employees of Designated Applicant companies) must complete this section and submit documentary proof of their authority to represent the Designated Applicant (Attachment 1D). Name of Representative James B. Alderman Organization J. R. Simplot Company Professional Title Sr. V.P. and Secretary Email Address ____ Mailing Address P. O. Box 27, Boise, ID 83707 Phone Number Send all correspondence for this application to the representative and not to the Designated Applicant. Send original correspondence to the Designated Applicant and copies to the representative. 2. DESCRIPTION OF WATER RIGHT OFFERED TO THE BANK The full water right is being offered to the Bank. OR A part of the water right is being offered to the Bank. If a portion of the water right is being offered, complete Attachment 2.

3. MAP

Attach a map of the point(s) of diversion and place(s) of use proposed to be idled by this lease application. Make sure the idled place of use is outlined and annotated with legal land descriptions (Township, Range, Section and Quarter-Quarters) or with GPS coordinates. For irrigation purposes, mark the number of acres you desire to idle. If the water right proposed for lease is located within a permissible place of use (PPU) and portions of the PPU will continue to receive water from non-leased water rights, clearly outline on a map the acres within the PPU that will continue to be irrigated, as well as acres that will be idled during the lease term. Label the map **Attachment 3**.

APPLICATION TO SELL OR LEASE A WATER RIGHT

(Continued)

4. GENERAL INFORMATION

A.	Is the diversion works or system owned or managed by an irrigation district or water delivery company? Yes No 🗸 If yes, provide written consent from the company, corporation or irrigation district authorizing the proposed sale or lease (Attachment 4A).
	If your water right is delivered through a canal, lateral or ditch operated by a canal company, irrigation district, or similar delivery entity, your lease request must include written consent from the company, district, or similar entity for your removal of water from its system pursuant to Section 42-108, Idaho Code and IDAPA WSB Rule 37.02.03.25.02e.
B.	Please provide a description of the current water diversion and delivery system.
	Wells, pumps, motors, underground pipelines, sprinkler systems
C.	Describe any other water rights used for the same purpose at the same place of use as the water right being offered to the Bank. 35-7373, 35-10422
D.	Are any of the water rights identified in Section 4C stacked with the water right proposed for lease? Yes No 🗸
	Stacked water rights are used together to achieve a common beneficial use, such as irrigation of the same lands. Stacked water rights cannot be separated and must be jointly leased to the Water Supply Bank. Stacked water rights qualify for the multiple fee payment of \$500.
E.	Will the present place of use continue to receive water from any other source? Yes No V
	If yes, explain the relationship between the different water sources and how enlargement of the authorized use will not occur
	if this water right is leased. The place of use offered to the Bank will not be irrigated during the term of the lease.
F.	Identify annual volumes and/or rates of water diverted in the last 5 years to accomplish the beneficial use authorized by this water right. Water has been leased to and rented from the water supply bank.
G	Has any portion of this water right undergone a period of five or more consecutive years of non-use? Yes No
u.	
	If yes, describe the circumstances and attach evidence to demonstrate how the water right has not been lost through forfeiture (Attachment 4G). See Section 42-223, Idaho Code for exceptions to forfeiture. Your application may be denied if forfeiture concerns are not addressed.
H.	Is this water right involved in any other IDWR process, such as an application for transfer or a mitigation plan?
	If yes, describe.

APPLICATION TO SELL OR LEASE A WATER RIGHT

(Continued)

5.	SA	LE/LEASE AGREEMENT
	A.	Is the water right, or portion thereof, offered to the Idaho Water Resource Board (IWRB) for sale ☐ or lease ✓?
		If lease, specify the years when the use of water will be suspended: 2020 (Year) to 2023 (maximum lease period 5 calendar years).
	B.	Show the minimum payment acceptable to the seller/lessor. The minimum payment may be shown as the "current rental rate
		as established by the IWRB. Include the method of determining the minimum payment if other than the current rental rate. Current Rental Rate
		y assert that the information contained in this application is true to the best of my knowledge, and that I have th ties necessary to offer this water right for sale or lease to the Idaho Water Resource Board.
	The	Designated Applicant acknowledges the following:
		1. Payment to the Designated Applicant is contingent upon the sale or rental of the water right from the Bank.
		2. While a water right is in the Bank, the seller/lessor of the water right may not use the water right, even if the water right is not rented from the Bank.
		3. A water right accepted into the Bank stays in the Bank until the Designated Applicant receives written confirmation from the Board or Water Supply Bank that the water right has been released from the Bank.
		4. While a water right is in the Bank, forfeiture is stayed.
		5. Acceptance of a water right into the Bank does not, in itself, confirm the validity of the water right or any element of the water right.
		James B. Alderman
Sign	natur	e of Designated Applicant Printed Name Date

Mail to:

Printed Name

Signature of Authorized Representative

Idaho Department of Water Resources P.O. Box 83720 Boise, ID 83720-0098 Date

Complete Attachment 2 if only a portion of the water right is offered to the Bank.


ATTACHMENT 2

DESCRIPTION OF A WATER RIGHT PORTION OFFERED TO THE WATER SUPPLY BANK

1.	Water Righ	nt Number		Nature of 1	Use	Lea	sed Rate (cfs)	Leased Volume (af)	Leased Acres	
	35-07169		-	Irrigatio	on	-	0.78	212.4	53.1	
			-			-		() 		
			;			-		:		_
			Tota	l Amounts:		7				_
2.	Source of v	vater	g	roundwate	er	trib	utary to			_
3.	Point(s) of	diversion;								
	Twp	Rge	Sec	Lot	1/4	1/4	1/4	Cou	inty	

Twp	Rge	Sec	Lot	1/4	1/4	1/4	County
5S	31E	6		SE	SW	SE	Bingham
		6		SW	SE	SW	Bingham
		7		NW	NE	NE	Bingham
		7		NE	NW	SW	Bingham
		8		NW	NE	NW	Bingham

53.1 Acres Under 35-7169, 35-7373 and 35-10422 Available For Water Bank



January 13, 2017




Image courtesy of USGS Earthstar Geographics SIO © 2017 Microsoft Corporation © 2010 NAVTEQ © AND



State of Id...lo DEPARTMENT OF WATER RESOURCES

322 E Front Street, Suite 648 • PO Box 83720 • Boise ID 83720-0098

Phone: (208) 287-4800 • Fax: (208) 287-6700

Website: idwr.idaho.gov • Email: idwrinfo@idwr.idaho.gov

BRAD LITTLE Governor

GARY SPACKMAN Director

March 3, 2020

J R SIMPLOT CO 1099 W FRONT ST PO BOX 27 BOISE, ID 83707

RE:

WATER SUPPLY BANK LEASE CONTRACT 1123, 1124, 1126

FOR WATER RIGHTS 35-2553A, 35-2713, 35-7169, 35-7373, 35-10422

Dear Lessor:

Water rights 35-2553A, 35-2713, 35-7169, 35-7373, 35-10422 were leased into the Water Supply Bank (Bank) as of January 1, 2020, in accordance with the enclosed executed lease contract. Your water rights, as described on the lease contract, are considered leased into the Bank and should remain <u>unused</u> until they are formally released from the Bank. More information and further restrictions placed on your water rights while leased can be found in conditions of acceptance of the lease contract. Read the conditions of acceptance carefully.

The rights will automatically be released from the Bank on **December 31, 2023**, unless the rights are released earlier by the Water Resource Board (Board). On behalf of the Board, the Department of Water Resources (Department) can evaluate an early release of the lease contract upon your request. To release the water rights from the Bank prior to the release date, submit a written request on the Request to Release a Water Right from the Bank form. This form is available on our public website at www.idwr.idaho.gov. Please note your water rights may not be available for immediate release if they have been rented or are being considered for a future rental. Furthermore, it is at the discretion of the Department whether or not a water right can be released early from a lease contract.

If you have questions regarding this matter, please contact this office at bank@idwr.idaho.gov or 208-287-4800.

Sincerely,

Water Supply Bank

Enclosure: Executed Lease Contract

c: James Cefalo - IDWR Eastern Region Blake Jordan – Water District 120



State of Idaho DEPAK (MENT OF WATER RESOURCES)

322 E Front Street, Suite 648 • PO Box 83720 • Boise ID 83720-0098

Phone: (208) 287-4800 • Fax: (208) 287-6700

Website: idwr.idaho.gov . Email: idwrinfo@idwr.idaho.gov

BRAD LITTL Governor GARY SPACKMAN Director

January 29, 2020

J R SIMPLOT CO 1099 W FRONT ST PO BOX 27 BOISE ID 83707-0027

RE: APPLICATION TO LEASE WATER RIGHT 35-2553A- CONTRACT 1123, WATER RIGHT 35-2713- CONTRACT 1124, WATER RIGHT 35-7169, 35-7373, & 35-10422- CONTRACT 1126 TO THE WATER SUPPLY BANK

****TIME SENSITIVE RESPONSE REQUIRED***

Dear Applicant:

The Department of Water Resources has completed its review of your application to lease the above-mentioned water right to the Water Supply Bank. I have enclosed two of each original Water Supply Bank Lease Contracts for your review and signature. Please sign and return ALL Lease Contracts within 14 days. Upon signature and return of the contracts, the Department will also sign the original contracts and return an executed copy to you. The Lease Contract is not considered final until you and the Department have both signed.

The right will automatically be released from the Bank on **December 31**, **2023**, unless the right is released earlier by the Board, or upon your request. To release the right from the Bank prior to the release date, submit a written request on the <u>Request to Release a Water Right from the Bank form</u>. To propose a new lease period, submit a new <u>Application to Sell or Lease a Water Right to the Water Supply Bank form along with applicable fees to the Department. These forms are available from any IDWR office or from our public website at http://www.idwr.idaho.gov. Please note your right may not be available for immediate release if it has been rented.</u>

Please review the conditions of acceptance listed on the Lease Contract, including #3 which says: "While a right is in the bank, **the lessor may not use the right** without approval of the department even if the right is not rented from the bank. Any violation of the terms of this lease may result in enforcement procedures pursuant to Idaho Code § 42-351 for illegal diversion and use of water and may include civil penalties pursuant to Idaho Code § 42-1701B."

If you have questions regarding this matter, please contact this office at bank@idwr.idaho.gov or 208-287-4800.

Sincerely.

Water Supply Bank

Enclosures: Proposed Lease Contracts

Hersley, Jean

From:

Hersley, Jean

Sent:

Tuesday, January 28, 2020 3:35 PM

To:

Jordan, Blake

Subject:

WSB Leases for Simplot

Attachments:

Idled Acres 35-2553A.pdf; Lease Application Review 35-2553A.xls; Report - Lease Contract - 1123.docx; Idled Acres.pdf; Lease Application Review 35-2713.xls; Report - Lease Contract -

1124.docx; Idled Acres 35-7169 et al.pdf; Lease Application Review 35-7169 35-7373

35-10422.xls; Report - Lease Contract - 1126.docx

Attached are 3 WSB Lease contracts for JR Simplot. Please let me know within 7 days if you have any comments or concerns. Thank you.

Jean Hersley Idaho Dept Water Resources Technical Records Specialist II 208-287-4942

		Diversion Rate	rentable rate	Volume	Total Acres	Acro Limit	Parameter 1			
7169	3/9/1971	6,000		grosspands several		THE WASHINGTON		leased rate	leased volume	
7373	1/18/1974		9.70	1,000	107.0	314.0	38.10			
			U.EZ	364.0	437.0	91.0	11.06			
10422	The second second	0.470	0.06	128.0	437.0	32.0		U.L.	44.2	
	Total	8.290	1.01	1 748 n			3.63	0.06	15.6	
	Limit	6.390				437.0	53.05	1.01	212.2	
	%	1235	0.78	1,740.0	437.0					
֡	7169 7373	7169 3/9/1971 7373 1/18/1974 10422 7/31/1987 Total	7169 3/9/1971 6.000 7373 1/18/1974 1.820 10422 7/31/1987 0.470 Total 8.290	7169 3/9/1971 6.000 0.73 7373 1/18/1974 1.820 0.22 10422 7/31/1987 0.470 0.06 Total 8.290 1.01 Limit 6.390 0.78	7169 3/9/1971 6.000 0.73 1,256.0 7373 1/18/1974 1.820 0.22 364.0 10422 7/31/1987 0.470 0.06 128.0 Total 8.290 1.01 1,748.0 Limit 6.390 0.78 1,748.0	7169 3/9/1971 6.000 0.73 1,256.0 437.0 7373 1/18/1974 1.820 0.22 364.0 437.0 10422 7/31/1987 0.470 0.06 128.0 437.0 Total 8.290 1.01 1,748.0 Limit 6.390 0.78 1,748.0 437.0	7169 3/9/1971 6.000 0.73 1,256.0 437.0 314.0 7373 1/18/1974 1.820 0.22 364.0 437.0 91.0 10422 7/31/1987 0.470 0.06 128.0 437.0 32.0 Total 8.290 1.01 1,748.0 437.0 Limit 6.390 0.78 1,748.0 437.0	7169 3/9/1971 6.000 0.73 1,256.0 437.0 314.0 38.10 7373 1/18/1974 1.820 0.22 364.0 437.0 91.0 11.06 10422 7/31/1987 0.470 0.06 128.0 437.0 32.0 3.89 Total 8.290 1.01 1,748.0 437.0 53.05 Limit 6.390 0.78 1,748.0 437.0	7169 3/9/1971 6.000 0.73 1,256.0 437.0 314.0 38.10 0.73 1/373 1/18/1974 1.820 0.22 364.0 437.0 91.0 11.06 0.22 10422 7/31/1987 0.470 0.06 128.0 437.0 32.0 3.89 0.06 1.01 1,748.0 437.0 1.01 1.01 1.01 1.01 1.01 1.01 1.01 1	7169 3/9/1971 6.000 0.73 1,256.0 437.0 314.0 38.10 0.73 152.4 7373 1/18/1974 1.820 0.22 364.0 437.0 91.0 11.06 0.22 44.2 Total 8.290 1.01 1,748.0 437.0 32.0 3.89 0.06 15.6 Limit 6.390 0.78 1,748.0 437.0 53.05 1.01 212.2