Page 1 of 12

STATE OF IDAHO DEPARTMENT OF WATER RESOURCES

TRANSFER OF WATER RIGHT TRANSFER NO. 83906

This is to certify that:

BROWN MAPLE LLC 101 MISSION ST STE 505

SAN FRANCISCO, CA 94105-1738

has requested a change to the water right(s) listed below. This change in water right(s) is authorized pursuant to the provisions of Section 42-222, Idaho Code. A summary of the changes is also listed below. The authorized change for each affected water right, including conditions of approval, is shown on the following pages of this document.

Summary of Water Rights Before the Proposed Changes

<u>Water</u> <u>Right</u>	Origin/Basis	Priority Date	Diversion Rate	Diversion Volume	Acre Limit	<u>Total</u> <u>Acres</u>	Source
31-12336	WR/DECREED	3/6/1967	0.140 cfs	28.0 af	8.0	409.0	GROUND WATER
31-12337	WR/DECREED	3/18/1975	0.060 cfs	10.5 af	3.0	409.0	GROUND WATER
31-7029A	WR/DECREED	1/23/1970	1.600 cfs	280.0 af	80.0	409.0	GROUND WATER
31-7035	WR/DECREED	5/12/1970	1.600 cfs	280.0 af	80.0	409.0	GROUND WATER
31-7053	WR/DECREED	8/18/1971	4.760 cfs	833.0 af	238.0	409.0	GROUND WATER

Purpose of Transfer (Changes Proposed)

Current Number 31-12336 31-12337 31-7029A 31-7035	Split NO NO NO NO	POD NO NO NO	POU YES YES YES YES	Add POD NO NO NO NO	Period of Use NO NO NO NO	NO NO NO
31-7053	NO	NO	YES	NO	NO	NO

Summary Of Water Rights After the Approved Change

Existing Right	New No. (Changed Portion)	Transfer Rate	Transfer Volume	Acre Limit	<u>Total</u> <u>Acres</u>	New No. (remaining portion)	Remaining Rate	Remaining Volume	Remaining Acre Limit	Remaining Total Acres
31-12336	31-12336	0.140 cfs	28.0 af	8.0	409.0	N/A	N/A	N/A	N/A	N/A
31-12337	31-12337	0.060 cfs	10.5 af	3.0	409.0	N/A	N/A	N/A	N/A	N/A
31-7029A	31-7029A	1.600 cfs	280.0 af	0.08	409.0	N/A	N/A	N/A	N/A	N/A
31-7035	31-7035	1.600 cfs	280.0 af	80.0	409.0	N/A	N/A	N/A	N/A	N/A
31-7053	31-7053	4.760 cfs	833.0 af	238.0	409.0	N/A	N/A	N/A	N/A	N/A
COMBINE	D TOTALS	6.890 cfs	1431.5 af	409.0	409.0	2	N/A	N/A	N/A	N/A

Support Data In File # 31-7029A

Page 2 of 12

STATE OF IDAHO DEPARTMENT OF WATER RESOURCES

TRANSFER OF WATER RIGHT TRANSFER NO. 83906

This water right(s) is subject to all prior water rights and shall	be administered in accordance with Idaho law
and applicable rules of the Department of Water Resources.	Detailed Water Right Description(s) attached.

Dated this 23rd day of March 2020.

Regional Manager



WATER RIGHT NO. 31-7029A

As Modified by Transfer No. 83906

In accordance with the approval of Transfer No. 83906, Water Right No. 31-7029A is now described as follows:

Right Holder:

BROWN MAPLE LLC

101 MISSION ST STE 505

SAN FRANCISCO, CA 94105-1738

Priority Date:

1/23/1970

Source:

GROUND WATER

BENEFICIAL USE

1000

IRRIGATION

From <u>To</u> 5/01 to 10/15

Diversion Rate

Diversion Volume

1.600 cfs 1.600 cfs 280.0 af 280.0 af

LOCATION OF POINT(S) OF DIVERSION

GROUND WATER

SWNESE

Sec 2 Twp 05N Rge 34E JEFFERSON County

PLACE OF USE: IRRIGATION

				N	E			NW SE							E				
Twp	Rng	Sec	NE	NW	SW	SE	NE	NW	SW	SE	NE	NW	SW	SE	NE	NW	SW	SE	Totals
05N	34E	1					- 7		35,0	000	4.5	37.5	35.0	2.5					114.5
								.62	L4	0.00	684	100	iling. D						
05N	34E	2			40.0	39.0	9		-00	37.5	37.0		OPER S	1.5	33.0	37.0	34.0	35.5	294.5
					L 2	L 1	Tk:		18000	1.3	200	h							

Right Acre Limit:

80.0

POU Total Acres:

409.0

CONDITIONS OF APPROVAL

- 1. This right is limited to the irrigation of 80 acres within the authorized place of use in a single irrigation season.
- 2. Rights 31-7035, 31-7053 and 31-7029A when combined shall not exceed a total diversion rate of 6.69 cfs.
- 3. Rights 31-7035, 31-7053, 31-7029A, 31-12336 and 31-12337 when combined shall not exceed a total diversion rate of 6.89 cfs, and the irrigation of 409 acres.
- 4. Use of water under this right will be regulated by a watermaster with responsibility for the distribution of water among appropriators within a water district. At the time of this approval, this water right is within State Water District No. 110.
- 5. A lockable device subject to the approval of the Department shall be maintained on the diverting works in a manner that will provide the watermaster suitable control of the diversion.

WATER RIGHT NO. 31-7029A

As Modified by Transfer No. 83906

CONDITIONS OF APPROVAL

- 6. Prior to the diversion and use of water under Transfer approval 83906, the right holder shall install and maintain acceptable measuring device(s) at the authorized point(s) of diversion in accordance with Department specifications, or shall obtain an approved variance from the Department to determine the amount of water diverted from power records or to maintain an existing measuring device.
- 7. Upon specific notification of the Department, the right holder shall install and maintain data loggers to record water usage information at the authorized point(s) of diversion in accordance with Department specifications.
- 8. This right when combined with all other rights shall provide no more than 0.02 cfs per acre nor more than 3.5 afa per acre at the field headgate for irrigation of the place of use.
- 9. The period of use for the irrigation described in this approval may be extended to a beginning date of 4/01 and an ending date of 10/31 provided that beneficial use of the water can be shown and other elements of the right are not exceeded. The use of water before 5/01 and after 10/15 is subordinate to all water rights having no subordinated early or late irrigation use and a priority date earlier than 02/22/2002.
- 10. The right holder shall accomplish the change authorized by this transfer within one year of the date of this approval.
- 11. Failure of the right holder to comply with the conditions of this transfer is cause for the Director to rescind approval of the transfer.
- 12. Pursuant to Idaho Code § 42-1412(6), this water right is subject to such general provisions necessary for the definition of the rights or for the efficient administration of water rights as determined by the Snake River Basin Adjudication court in the final unified decree entered 08/26/2014.

As Modified by Transfer No. 83906

In accordance with the approval of Transfer No. 83906, Water Right No. 31-7035 is now described as follows:

Right Holder:

BROWN MAPLE LLC

101 MISSION ST STE 505

SAN FRANCISCO, CA 94105-1738

Priority Date:

5/12/1970

Source:

GROUND WATER

BENEFICIAL USE

CIAL LIGH

IRRIGATION

From 5/01

<u>**To**</u> 0 10/15 **Diversion Rate**

1.600 cfs

1.600 cfs

Diversion Volume

280.0 af

280.0 af

LOCATION OF POINT(S) OF DIVERSION

GROUND WATER

SWNESE

Sec 2 Twp 05N Rge 34E JEFFERSON County

PLACE OF USE: IRRIGATION

41				N	E		160	NW SW SE							ΞE				
Twp	Rng	Sec	NE	NW	SW	SE	NE	NW	SW	SE	NE	NW	SW	SE	NE	NW	SW	SE	Totals
05N	34E	1					137		35.0	100	4.5	37.5	35.0	2,5					114.5
								6	L4		100	106							
05N	34E	2			40.0	39.0	V			37.5	37.0	- 19	USC F	1.5	33.0	37.0	34.0	35.5	294.5
					L2	L1	15	1004	991	L 3	400	B	EU V						

Right Acre Limit:

80.0

POU Total Acres:

409.0

- 1. This right is limited to the irrigation of 80 acres within the authorized place of use in a single irrigation season.
- 2. Rights 31-7035, 31-7053 and 31-7029A when combined shall not exceed a total diversion rate of 6.69 cfs.
- 3. Rights 31-7035, 31-7053, 31-7029A, 31-12336, and 31-12337 when combined shall not exceed a total diversion rate of 6.89 cfs, and the irrigation of 409 acres.
- 4. Use of water under this right will be regulated by a watermaster with responsibility for the distribution of water among appropriators within a water district. At the time of this approval, this water right is within State Water District No. 110.
- 5. A lockable device subject to the approval of the Department shall be maintained on the diverting works in a manner that will provide the watermaster suitable control of the diversion.

Transfer No. 83906	
--------------------	--

As Modified by Transfer No. 83906

CONDITIONS OF APPROVAL

- 6. Prior to the diversion and use of water under Transfer approval 83906, the right holder shall install and maintain acceptable measuring device(s) at the authorized point(s) of diversion in accordance with Department specifications, or shall obtain an approved variance from the Department to determine the amount of water diverted from power records or to maintain an existing measuring device.
- 7. Upon specific notification of the Department, the right holder shall install and maintain data loggers to record water usage information at the authorized point(s) of diversion in accordance with Department specifications.
- 8. This right when combined with all other rights shall provide no more than 0.02 cfs per acre nor more than 3.5 afa per acre at the field headgate for irrigation of the place of use.
- 9. The period of use for the irrigation described in this approval may be extended to a beginning date of 4/01 and an ending date of 10/31 provided that beneficial use of the water can be shown and other elements of the right are not exceeded. The use of water before 5/1 and after 10/15 is subordinate to all water rights having no subordinated early or late irrigation use and a priority date earlier than 02/22/2002.
- 10. The right holder shall accomplish the change authorized by this transfer within one year of the date of this approval.
- 11. Failure of the right holder to comply with the conditions of this transfer is cause for the Director to rescind approval of the transfer.
- Pursuant to Idaho Code § 42-1412(6), this water right is subject to such general provisions necessary for the definition of the rights or for the efficient administration of water rights as determined by the Snake River Basin Adjudication court in the final unified decree entered 08/26/2014.

As Modified by Transfer No. 83906

In accordance with the approval of Transfer No. 83906, Water Right No. 31-7053 is now described as follows:

Right Holder:

BROWN MAPLE LLC

101 MISSION ST STE 505

SAN FRANCISCO, CA 94105-1738

Priority Date:

8/18/1971

Source:

GROUND WATER

BENEFICIAL USE IRRIGATION

From 5/01

to 10/15

Diversion Rate

Diversion Volume

4.760 cfs 4.760 cfs 833.0 af 833.0 af

LOCATION OF POINT(S) OF DIVERSION

GROUND WATER

SWNESE

Sec 2 Twp 05N Rge 34E JEFFERSON County

PLACE OF USE: IRRIGATION

				N	ΙE			N	W	28.1		S	W			ĺ			
Twp	Rng	Sec	NE	NW	SW	SE	NE	NW	SW	SE	NE	NW	SW	SE	NE	NW	E SW	SE	Totals
05N	34E	1				1 3	797		35.0	JUNA.	4.5	37.5	35.0	2.5					114.5
							.7		L4	13001	400	500						_	114.0
05N	34E	2			40.0	39.0		EM.	/38	37.5	37.0	700	F 15	1,5	33.0	37.0	34.0	35.5	294.5
					L 2	L 1	4	ADJE -	201	L 3			165	110	00.0	01.0	04.0	33.0	254.5

Right Acre Limit:

238.0

POU Total Acres:

409.0

- 1. This right is limited to the irrigation of 238 acres within the authorized place of use in a single irrigation season.
- 2. Rights 31-7035, 31-7053 and 31-7029A when combined shall not exceed a total diversion rate of 6.69 cfs.
- 3. Rights 31-7035, 31-7053, 31-7029A, 31-12336 and 31-12337 when combined shall not exceed a total diversion rate of 6.89 cfs, and the irrigation of 409 acres.
- 4. Use of water under this right will be regulated by a watermaster with responsibility for the distribution of water among appropriators within a water district. At the time of this approval, this water right is within State Water District No. 110.
- 5. A lockable device subject to the approval of the Department shall be maintained on the diverting works in a manner that will provide the watermaster suitable control of the diversion.

Transfer No.	83906
--------------	-------

As Modified by Transfer No. 83906

CONDITIONS OF APPROVAL

- 6. Prior to the diversion and use of water under Transfer approval 83906, the right holder shall install and maintain acceptable measuring device(s) at the authorized point(s) of diversion in accordance with Department specifications, or shall obtain an approved variance from the Department to determine the amount of water diverted from power records or to maintain an existing measuring device.
- 7. Upon specific notification of the Department, the right holder shall install and maintain data loggers to record water usage information at the authorized point(s) of diversion in accordance with Department specifications.
- 8. This right when combined with all other rights shall provide no more than 0.02 cfs per acre nor more than 3.5 afa per acre at the field headgate for irrigation of the place of use.
- 9. The period of use for the irrigation described in this approval may be extended to a beginning date of 4/01 and an ending date of 10/31 provided that beneficial use of the water can be shown and other elements of the right are not exceeded. The use of water before 5/01 and after 10/15 is subordinate to all water rights having no subordinated early or late irrigation use and a priority date earlier than 02/22/2002.
- 10. The right holder shall accomplish the change authorized by this transfer within one year of the date of this approval.
- 11. Failure of the right holder to comply with the conditions of this transfer is cause for the Director to rescind approval of the transfer.
- Pursuant to Idaho Code § 42-1412(6), this water right is subject to such general provisions necessary for the definition of the rights or for the efficient administration of water rights as determined by the Snake River Basin Adjudication court in the final unified decree entered 08/26/2014.

As Modified by Transfer No. 83906

In accordance with the approval of Transfer No. 83906, Water Right No. 31-12336 is now described as follows:

Right Holder:

BROWN MAPLE LLC

101 MISSION ST STE 505

SAN FRANCISCO, CA 94105-1738

Priority Date:

3/6/1967

Source:

IRRIGATION

GROUND WATER

BENEFICIAL USE

From

Diversion Rate

Diversion Volume

0.140 cfs 0.140 cfs

28.0 af 28.0 af

LOCATION OF POINT(S) OF DIVERSION

GROUND WATER

SWNESE

Sec 2 Twp 05N Rge 34E JEFFERSON County

To

PLACE OF USE: IRRIGATION

				N	NE NW SW							S	L						
Twp	Rng	Sec	NE	NW	SW	SE	NE	NW	SW	SE	NE	NW	SW	SE	NE	NW	sw	SE	Totals
05N	34E	1				- 3			35.0	100	4.5	37.5	35.0	2.5					114.5
									L4		DIA.	76506	66. III						
05N	34E	2			40.0	39.0	1		.0380	37.5	37.0	100	65 D	1,5	33.0	37.0	34.0	35.5	294.5
					L2	L1	No.	049	XIRSIN	1.3	Palled	. 38	(B.)						

Right Acre Limit:

8.0

POU Total Acres:

409.0

- 1. This right is limited to the irrigation of 8 acres within the authorized place of use in a single irrigation season.
- 2. Rights 31-7035, 31-7053, 31-7029A, 31-12336, and 31-12337 when combined shall not exceed a total diversion rate of 6.89 cfs, a total annual maximum diversion volume of 1431.5 af at the field headgate, and the irrigation of 409 acres.
- 3. Use of water under this right will be regulated by a watermaster with responsibility for the distribution of water among appropriators within a water district. At the time of this approval, this water right is within State Water District No. 110.
- 4. A lockable device subject to the approval of the Department shall be maintained on the diverting works in a manner that will provide the watermaster suitable control of the diversion.

As Modified by Transfer No. 83906

CONDITIONS OF APPROVAL

- 5. Prior to the diversion and use of water under Transfer approval 83906, the right holder shall install and maintain acceptable measuring device(s) at the authorized point(s) of diversion in accordance with Department specifications, or shall obtain an approved variance from the Department to determine the amount of water diverted from power records or to maintain an existing measuring device.
- 6. Upon specific notification of the Department, the right holder shall install and maintain data loggers to record water usage information at the authorized point(s) of diversion in accordance with Department specifications.
- 7. This right when combined with all other rights shall provide no more than 0.02 cfs per acre nor more than 3.5 afa per acre at the field headgate for irrigation of the place of use.
- 8. The period of use for the irrigation described in this approval may be extended to a beginning date of 4/01 and an ending date of 10/31 provided that beneficial use of the water can be shown and other elements of the right are not exceeded. The use of water before 5/01 and after 10/01 is subordinate to all water rights having no subordinated early or late irrigation use and a priority date earlier than 02/22/2002.
- 9. The right holder shall accomplish the change authorized by this transfer within one year of the date of this approval.
- 10. Failure of the right holder to comply with the conditions of this transfer is cause for the Director to rescind approval of the transfer.
- Pursuant to Idaho Code § 42-1412(6), this water right is subject to such general provisions necessary for the definition of the rights or for the efficient administration of water rights as determined by the Snake River Basin Adjudication court in the final unified decree entered 08/26/2014.

As Modified by Transfer No. 83906

In accordance with the approval of Transfer No. 83906, Water Right No. 31-12337 is now described as follows:

Right Holder:

BROWN MAPLE LLC

101 MISSION ST STE 505

SAN FRANCISCO, CA 94105-1738

Priority Date:

3/18/1975

Source:

GROUND WATER

BENEFICIAL USE IRRIGATION

From

To 11/01

Diversion Rate 0.060 cfs

0.060 cfs

Diversion Volume

10.5 af

10.5 af

LOCATION OF POINT(S) OF DIVERSION

GROUND WATER

SWNESE

Sec 2 Twp 05N Rge 34E JEFFERSON County

PLACE OF USE: IRRIGATION

				N	IE			N	W	SW SE						1			
Twp	Rng	Sec	NE	NW	SW	SE	NE	NW	SW	SE	NE	NW	SW	SE	NE	NW	sw	SE	Totals
05N	34E	_1					107	1	35.0	Ello I	4,5	37.5	35.0	2.5					114.5
								. N.	L4	100	131	10715							
05N	34E	2			40.0	39.0		00	1000	37.5	37.0	19.0	W 14	1.5	33.0	37.0	34.0	35.5	294.5
					L 2	L1	. lb	100%	2000	L 3	2010		- 1			0.10	UNID	00.0	204.0

Right Acre Limit:

3.0

POU Total Acres:

409.0

- 1. This right is limited to the irrigation of 3 acres within the authorized place of use in a single irrigation season.
- 2. Rights 31-7035, 31-7053, 31-7029A, 31-12336, and 31-12337 when combined shall not exceed a total diversion rate of 6.89 cfs, a total annual maximum diversion volume of 1431.5 af at the field headgate, and the irrigation of 409 acres.
- 3. Use of water under this right will be regulated by a watermaster with responsibility for the distribution of water among appropriators within a water district. At the time of this approval, this water right is within State Water District No. 110.
- 4. A lockable device subject to the approval of the Department shall be maintained on the diverting works in a manner that will provide the watermaster suitable control of the diversion.

Transfer No.	92000
Transfer No	83906

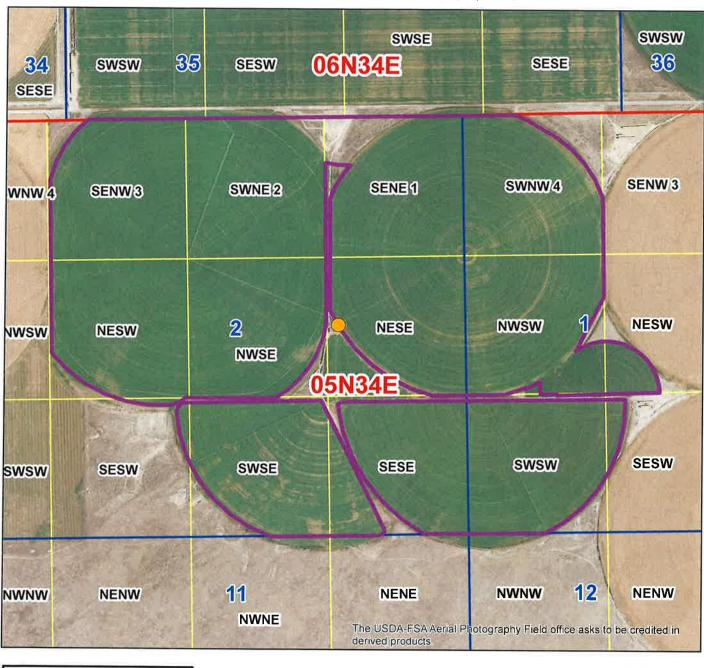
As Modified by Transfer No. 83906

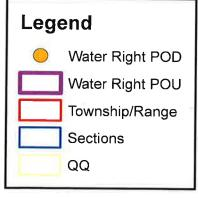
CONDITIONS OF APPROVAL

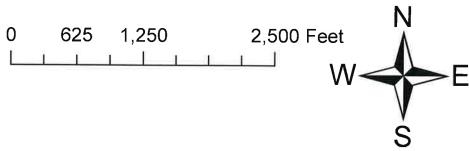
- 5. Prior to the diversion and use of water under Transfer approval 83906, the right holder shall install and maintain acceptable measuring device(s) at the authorized point(s) of diversion in accordance with Department specifications, or shall obtain an approved variance from the Department to determine the amount of water diverted from power records or to maintain an existing measuring device.
- 6. Upon specific notification of the Department, the right holder shall install and maintain data loggers to record water usage information at the authorized point(s) of diversion in accordance with Department specifications.
- 7. This right when combined with all other rights shall provide no more than 0.02 cfs per acre nor more than 3.5 afa per acre at the field headgate for irrigation of the place of use.
- 8. The right holder shall accomplish the change authorized by this transfer within one year of the date of this approval.
- 9. Failure of the right holder to comply with the conditions of this transfer is cause for the Director to rescind approval of the transfer.
- Pursuant to Idaho Code § 42-1412(6), this water right is subject to such general provisions necessary for the definition of the rights or for the efficient administration of water rights as determined by the Snake River Basin Adjudication court in the final unified decree entered 08/26/2014.

Attachment to Transfer Approval 83906

This map depicts the place of use boundary at the time of this transfer approval and is attached to the approval document solely for illustrative purposes.







Date: 3/23/2020



State of Idaho DEPARTMENT OF WATER RESOURCES

Eastern Region • 900 N Skyline Drive, Suite A • Idaho Falls ID 83402-1718

Phone: (208) 525-7161 • Fax: (208) 525-7177

Website: idwr.idaho.gov • Email: easterninfo@idwr.idaho.gov

BRAD LITTLE
Governor

GARY SPACKMAN Director

March 23, 2020

BROWN MAPLE LLC 101 MISSION ST STE 505 SAN FRANCISCO CA 94105-1738

Re: Transfer No: 83906

Water Right No(s).: 31-7029A, 31-7035, 31-7053, 31-12336, 31-12337

Transfer Approval Notice

Dear Water Right Holder:

The Department of Water Resources has issued the enclosed approved Transfer of Water Right(s). Please be sure to thoroughly review the conditions of approval and remarks listed on the approval document.

The Transfer of Water Right(s) is a PRELIMINARY ORDER issued by the Department pursuant to section 67-5243, Idaho Code. It can and will become a final order without further action by the Department unless the APPLICANT petitions for reconsideration or files an exception and/or brief within fourteen (14) days of the service date as described in the enclosed information sheet.

ANY PERSON aggrieved by any decision, determination, order or action of the Department and who has not previously been afforded an opportunity for a hearing on the matter may request a hearing pursuant to section 42-1701A(3), Idaho Code. A written petition contesting the action of the Department and requesting a hearing shall be filed within fifteen (15) days after receipt of the denial or conditional approval.

If the transfer approval includes a condition requiring measuring and recording devices, such devices shall comply with specifications established by the

Department. Detailed specifications are available on the Department's home page on the Internet, or you can request a copy by contacting any office of the Department. Please be sure to thoroughly review the specifications to avoid unnecessary costs for reinstallation or modification due to non-conforming or improperly installed devices.

Please note that water right owners are required to report any change of water right ownership and/or mailing address to the Department within 120 days of the change. Failure to report these changes could result in a \$100 late filing fee. Contact any office of the Department or visit the Department's homepage on the Internet to obtain the proper forms and instructions.

If you have any questions, please contact me at (208) 525-7161.

Sincerely,

Christina Henman

Administrative Assistant

Enclosure

EXPLANATORY INFORMATION TO ACCOMPANY A PRELIMINARY ORDER

(To be used in connection with actions when a hearing was not held)

(Required by Rule of Procedure 730.02)

The accompanying order or approved document is a "Preliminary Order" issued by the department pursuant to section 67-5243, Idaho Code. It can and will become a final order without further action of the Department of Water Resources ("department") unless a party petitions for reconsideration, files an exception and brief, or requests a hearing as further described below:

PETITION FOR RECONSIDERATION

Any party may file a petition for reconsideration of a preliminary order with the department within fourteen (14) days of the service date of this order. Note: the petition must be <u>received</u> by the department within this fourteen (14) day period. The department will act on a petition for reconsideration within twenty-one (21) days of its receipt, or the petition will be considered denied by operation of law. See Section 67-5243(3) Idaho Code.

EXCEPTIONS AND BRIEFS

Within fourteen (14) days after: (a) the service date of a preliminary order, (b) the service date of a denial of a petition for reconsideration from this preliminary order, or (c) the failure within twenty-one (21) days to grant or deny a petition for reconsideration from this preliminary order, any party may in writing support or take exceptions to any part of a preliminary order and may file briefs in support of the party's position on any issue in the proceeding with the Director. Otherwise, this preliminary order will become a final order of the agency.

REQUEST FOR HEARING

Unless a right to a hearing before the Department or the Water Resource Board is otherwise provided by statute, any person aggrieved by any final decision, determination, order or action of the Director of the Department and who has not previously been afforded an opportunity for a hearing on the matter may request a hearing pursuant to section 42-1701A(3), Idaho Code. A written petition contesting the action of the Director and requesting a hearing shall be filed within fifteen (15) days after receipt of the denial or conditional approval.

ORAL ARGUMENT

If the Director grants a petition to review the preliminary order, the Director shall allow all parties an opportunity to file briefs in support of or taking exceptions to the preliminary order and may schedule oral argument in the matter before issuing a final order. If oral arguments are to be heard, the Director will within a reasonable time period notify each party of the place, date and hour for the argument of the case. Unless the Director orders otherwise, all oral arguments will be heard in Boise, Idaho.

CERTIFICATE OF SERVICE

All exceptions, briefs, requests for oral argument and any other matters filed with the Director in connection with the preliminary order shall be served on all other parties to the proceedings in accordance with IDAPA Rules 37.01.01302 and 37.01.01303 (Rules of Procedure 302 and 303).

FINAL ORDER

The Director will issue a final order within fifty-six (56) days of receipt of the written briefs, oral argument or response to briefs, whichever is later, unless waived by the parties or for good cause shown. The Director may remand the matter for further evidentiary hearings if further factual development of the record is necessary before issuing a final order. The department will serve a copy of the final order on all parties of record.

Section 67-5246(5), Idaho Code, provides as follows:

Unless a different date is stated in a final order, the order is effective fourteen (14) days after its service date if a party has not filed a petition for reconsideration. If a party has filed a petition for reconsideration with the agency head, the final order becomes effective when:

- (a) The petition for reconsideration is disposed of; or
- (b) The petition is deemed denied because the agency head did not dispose of the petition within twenty-one (21) days.

APPEAL OF FINAL ORDER TO DISTRICT COURT

Pursuant to sections 67-5270 and 67-5272, Idaho Code, if this preliminary order becomes final, any party aggricved by the final order or orders previously issued in this case may appeal the final order and all previously issued orders in this case to district court by filing a petition in the district court of the county in which:

- i. A hearing was held,
- ii. The final agency action was taken,
- iii. The party seeking review of the order resides, or
- iv. The real property or personal property that was the subject of the agency action is located.

The appeal must be filed within twenty-eight (28) days of this preliminary order becoming final. See section 67-5273, Idaho Code. The filing of an appeal to district court does not itself stay the effectiveness or enforcement of the order under appeal.

CERTIFICATE OF SERVICE

I hereby certify that on March 23, 2020 I mailed a true and correct copy, postage prepaid, of the foregoing PRELIMINARY ORDER (Approved Transfer) to the person(s) listed below:

Re: Transfer No.: 83906

Water Right No(s).: 31-7029A, 31-7035, 31-7053, 31-12336, 31-12337

BROWN MAPLE LLC 101 MISSION ST STE 505 SAN FRANCISCO CA 94105-1738

Christina Henman
Administrative Assistant