### FORMANE COLONIA E D

# STATE OF IDAHO DEPARTMENT OF WATER RESOURCES

Ident. No. <u>96 - 9791</u>

MAR 1 3 2020

## APPLICATION FOR PERMIT To appropriate the public waters of the State of Idaho

IDWR / NORTH

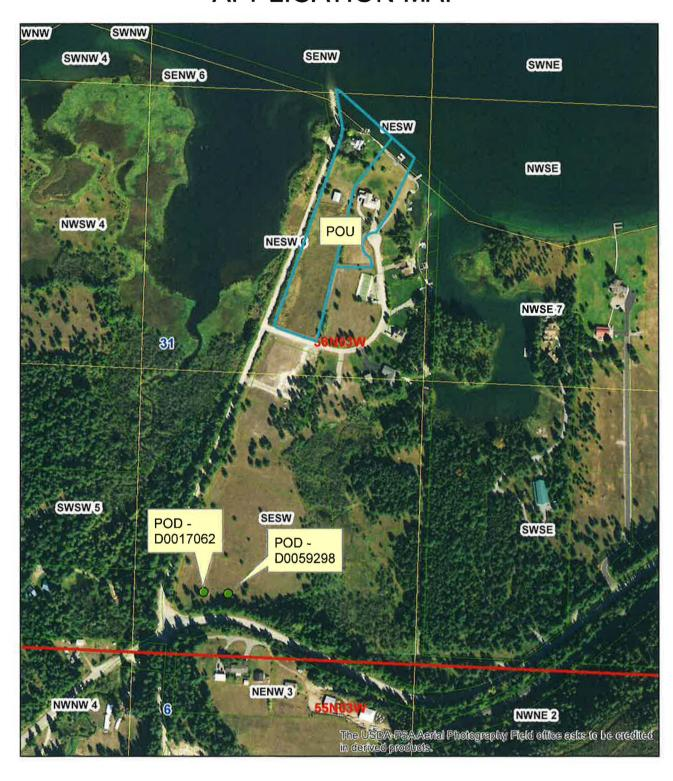
1.	Name o	of applic	ant(s)	Phone 50	Phone 509-928-8778									
	Name of applicant(s) ON THE WATERFRONT HOMEOWNERS ASSN INC  Name connector (check one):													
	•										IVAIVL			
2.														
۷.														
											ND.			
									ative and not to the the representative		JK			
	□⊤	he repre	esenta	tive is a	authori	zed to	sign for	the applicant. Atta	ach a Power of Att	orney or oth	r the applicant OR er documentation:			
3.		of wate				NATE	R	whi	ch is a tributary of					
4.	Locatio	n of poir	nt(s) o	fdivers	sion;									
	Twp	Rge	Sec	Govt Lot	1/4	1/4	1/4	County	Source	e	Local name or tag #			
	56N	03W	31			SE	SW	BONNER	GROUNDV	VATER	D0017062			
	56N	03W	31			SE	sw	BONNER	GROUNDV	VATER	D0059298			
6.	Amoun Amoun Amoun Total qu	(cfs or acrete (cfs o	re-feet per re-feet per re-feet per re-feet per D be a	er year)  er year)  for year)  for year)  for year)  for year)	or or			pui pui	rposes from	to to to	31 (both dates inclusive) acre-feet per year (af).			
7.	a. Des	ed diver cribe typ PUMP H	e and	size o	f devic	es use AT HO	ed to div	vert water from the	e source. APPLIC	CANT HAS	WELLS AND PUMPS			
	b. Heig	tht of sto	orage o	dam _			feet; a	ctive reservoir ca	pacity	acre-fee	et; total reservoir capacity			
	acre-feet. If the reservoir will be filled more than once each year, describe the refill plan in item 12. For													
					_		_	, ,			nit a separate Application			
									plication required					
									epth of well is		feet.			
	•				-		100 mg mg mg mg		sought?  Yes					
									LLWAYS, WOLFE		; 861053_772881			
	well	was dril	iea tor	(well o	owner)		11100		; Driiii	ng Permit N	o. <u>861053, 772881</u>			
							F	or Department Us	e					
	ceived by					Date				reliminary ch				
Fee	\$ 100	300		ceipted		10		Receipt No	N0359(	<u>e3</u>	Date 3-13-2020			
	10	300	we	u U	ngra	ou.	Fee							

Descrip		or cho	was tota	al feet	of he	ad ar	nd prop	posed	capacit	≀in kW								
b. Sto	ckwate	ring; lis	st nun	nber a	and ki	nd of	livesto	ock										
c. Municipal; must complete and attach the Municipal Water Right Application Checklist.																		
d. Don	nestic;	show	numb	er of h	nouse	holds	2 HO	MES										
d. Domestic; show number of households 2 HOMES e. Other; describe fully. 2 HOMES WITH IRRIGATION UP TO 1/2 ACRE PER HOME.																		
Dogoria	ption o	f plaga	ofuo	0:														
•		•			_1		_ :		L -15, 3-3-	. : 41	L- L	.4:  -	-1					
										n in the				etic) i	n tha	oorros	none	ling place
	se belo				•			•		se (exai	пріс.	וטו ט	Donne	Silc) i	ii uie i	501163	pone	ing place
9							W			The state of the s				ý .				7
TWP	RGE	SEC		N				NW					SW .		SE			TOTALS
			NE	NW	SW	SE	NE	NW	sw :	E NE	NW	SW	SE	NE	NW	SW	SE	
56N	03W	31								D								
										GL6								
										_								
canal c	ompar	ny, or ir	rigatio	on dist	trict. If	f this a	applica	ation is	for dor	iestic pu	rpose	s, do	you in	tend t	o use	this wa	ater, v	vater fro
anothe  a. Who b. Who c. If the	o owns	the prostre the lacerty is a VERBA	rigation of the control of the contr	on distoring of the control of the c	ne poi	our law nt of α on other	applica wn, ga diversi ace of er than SERV	ation is arden, arden, find a	HE WA USERS	ERFRO OF AS	DNT C	corporation	ORAT N	TION  nt ena	o use	this wa	ater, v	vater fro
a. Who this Descrit	o owns o owns e prope filing:	the proportion of the laterty is conversely of the laterty of the laterty is conversely of the laterty o	ropert nd to owned AL AG	on disto irrigory at the be irrigory at the BREEL PLICA	ne poi igated perso MENT	nt of α or pl on other orm, ε AS W	applica wn, ga diversi lace of er than SERV and pro	ation is arden,	HE WA USERS  pplican TER  addition	ERFRO OF AS describ	DNT COME	cORPO ATION arrang	ORAT N gemen	TION  THE ena	bling to	this water	plicar ADD	nt to mak
a. Who this Describe pages	o owns o owns e prope filing: be you if nece	the property is covered by the property is cover	ropert nd to owned AL AC osal in APP	y at the be irrigible by a the irrigible by a BREEI narra	ne poi igated perso MENT ative fo	nt of on other orm, and our law	applica wn, ga diversi lace of er than SERV and pro /ELLS	ation is arden, arden, fon? The archive archiv	HE WA USERS pplican TER addition	TERFRO OF AS	DNT COME	cORPO ATION arrang	ORAT N gemen	TION  THE ena	bling to	this water	plicar ADD	nt to mak
a. Who this Describe pages	o owns o owns e prope filing:	the property is covered by the property is cover	ropert nd to owned AL AC osal in APP	y at the be irrigible by a the irrigible by a BREEI narra	ne poi igated perso MENT ative fo	nt of on other orm, and our law	applica wn, ga diversi lace of er than SERV and pro /ELLS	ation is arden, arden, fon? The archive archiv	HE WA USERS pplican TER addition	ERFRO OF AS describ	DNT COME	cORPO ATION arrang	ORAT N gemen	TION  THE ena	bling to	this water	plicar ADD	nt to mak
a. Who this Descrit pages HOME	o owns o owns o owns e prope filing: be you if nece S ON	the property is covered by the latest pr	rigation of the control of the contr	y at the be irriging of the by a GREEI narra PLICA	ne poi igated perso MENT ative fo NT HA	nt of α I or pl or no the orm, a AS W CUF	diversidace of ERV	ation is arden, arden, for the are wall ovide a THAT TLY HATHAT	HE WA USERS pplican TER addition WILL I AS WA S.	TERFRO OF AS describ	ONT CONTENTS	CORPO ATION arrang for an NNEC 6-908	ORAT N gemen y of th TED	TION  THE ena	bling to the state of the state	this water	plicar ttach ADD	nt to mak additiona ITIONAL
a. Who b. Who this Descrit pages HOME	o owns o owns o owns e prope filing: be you if nece S ON S AND	the property is covered by the latest pr	rigation of the complete of th	y at the be irright by a GREEI NATE OF TWO	ne poi igated perso MENT ative fo NT HA CANT D ADE	nt of α I or pl or m, a AS W CUF DITIO	diversidace of ERENTAL F	ation is arden, arden, for the are wall to wide a THAT TLY HATTLY	HE WA USERS pplican TER addition WILL I AS WA S.	TERFRO OF AS describ	DNT CONTROL	corporation arrangement of the corporation of the c	ORAT N gemen y of th TED 1 FOF	TION  THE ena	bling to the state of the state	this watchis w	plicar ttach ADD EFC	nt to mak additiona ITIONAL DR 9
a. Who b. Who this Descrit pages HOME	o owns o owns o owns e prope filing: be you if nece S ON S AND	the proposes any. SYSTE	rigation of the complete of th	y at the be irright by a GREEI PLICA PPLICA TWO	ne poi igated perso MENT ative fo NT HA CANT D ADI	nt of α I or pl on other F TO: OTHER OTHE	diversidace of er than SERV	ation is arden, arden, for the architecture	HE WA USERS pplican TER addition WILL I AS WA S.	TERFRO OF AS describ al explar EE INTE TER RIC	DNT CONTROL	corporation for an NNEC 6-908	ORAT N gemei y of th TED 1 FOF	TION  THE ena	bling to the state of the state	this watchis watches we approve the approve the approve the approve the prove the prove the approve th	plicar ttach ADD EE FC	addition ITIONA DR 9  um 1 yea ed point
a. Who b. Who c. If the this Describ pages HOME Time re MAP Odiversionile.	o owns o owns o owns e propo filing: be your if nece S ON S S AND	the proposes of under the latest services of	ropert and to owned AL AC DOING	y at the be irright be irright by a BREEL APPLICA TWO	ne poi igated perso MENT tive fo NT H. CANT D ADD	nt of on other TOS  OTTO  OTTO	diversidace of er than SERV RRENTAL HE dispolice application is	ation is arden, and arden, ard	HE WA USERS pplican TER addition WILL I AS WA S. of wate	TERFRO OF AS describ al explan EE INTE TER RIO To prop x 11" ma scale sh	DNT C SOCI. be the nation RCON BHT 9	cORPO ATION arrang for an NNEC 6-908	ORAT  ORAT  ORAT  OPEN  OPEN	ION  The item  TO SE  R DOM  Ise is  I dent  In two	bling to the sabote MEST (2) income dersta	this watches we have ATWO	plical ttach ADD EFC	nt to mak additiona ITIONAL OR 9  um 1 year ed point of to one (**
a. Who b. Who c. If the this Descrit pages HOME Time re MAP O diversionale.	o owns o owns o owns e propo filing: be your if nece S ON S S AND	the property is of VERBALL SYSTE OF COORDINATE OF COORDINA	ropert and to owned AL AC DOING	y at the be irright be irright by a BREEL PLICA PPLICA TWO tion of the control of	ne poi igated perso MENT tive fo NT H. CANT D ADD	nt of on other TOS  OTTO  OTTO	diversidace of er than SERV RRENTAL HE dispolice application is	ation is arden, and arden, ard	HE WA USERS pplican TER addition WILL I AS WA S. of wate	TERFRO OF AS describ al explan EE INTE TER RIO To prop x 11" ma scale sh	DNT CONT CONT CONT CONT CONT CONT CONT CO	corporation of the letter of t	ORAT N gemei y of th TED 1 FOF	ION  The item  TO SE  R DOM  Ise is  I dent  In two	bling to the sabote MEST (2) income dersta	this watches we have ATWO	plical ttach ADD EFC	vater from nt to mak additional ITIONAL OR 9 um 1 year ed point of to one (1
a. Who b. Who c. If the this Descrit pages HOME Time re MAP O diversionale.	o owns o owns o owns e prope filing: be your if nece S ON S AND equired on, plan	the property is of VERBALL SYSTE OF COORDINATE OF COORDINA	ropert and to owned AL AC DOING	y at the be irright be irright by a BREEL PLICA PPLICA TWO tion of the control of	ne poi igated perso MENT tive fo NT H. CANT D ADD	nt of on other TOS  OTTO  OTTO	diversidace of er than SERV RRENTAL HE dispolice application is	ation is arden, and arden, ard	HE WA USERS pplican TER addition WILL I AS WA S. of wate	TERFRO OF AS describ al explar EE INTE TER RIO To prop x 11" ma scale sh	DNT CONT CONT CONT CONT CONT CONT CONT CO	corporation of the letter of t	ORAT N gemei y of th TED 1 FOF	ION  The item  TO SE  R DOM  Ise is  I dent  In two	bling to the sabote MEST (2) income dersta	this watches we have ATWO	plical ttach ADD EFC	nt to mak additiona ITIONAL


Application for Permit


Page 2

## **APPLICATION MAP**



### Legend











### **Idaho Corporation Annual Report Form**

File online at: sos.idaho.gov

Due no later than: 05/31/2019

Return completed form within 30 days to Idaho Secretary of State
Attn: Annual Reports

Attn: Annual Reports 450 North 4th Street

Roise ID 83720

Ann	ual Report: No	filing fee if re	eceived by th	e due date.			ne: (208) 334-2300	N 0		
SOS Contro	Number: 505	570	Filing Stat	us: Active-Go	od Stand	ding		22		
Non-Profit Co	orporation (D)		Date Form	ned: 05/08/200	6	Formation Locale: ID				
Name and N	Mailing Addres	s:	(1) Ad	(1) Add or Change Mailing Address:						
	ATERFRONT H	OMEOWNERS	SASSOCIATI	ON, INC.				<b>.</b>		
457 FERRY SAGLE, ID								27		
SAGLE, ID	03000							AM		
Parietored	Agent (DA) en	d Decistered (	Office (DO) A							
EVONNE EL	<b>Agent (RA) and</b> DWARDS	n waalstaten d	Jilice (RO) A	uuress:	(2) Ch	ange RA a	and/or RO Address:	Received		
457 FERRY								r D.		
SAGLE, ID	83860							<u> </u>		
	9.							Ď.		
		-4 Web Mb	- 1 080 111		1	(-)	to a second at the second	λq		
	N	ote: The Register	ed Office addre	ss must be a phy	Bical Idan	o addresi	s (no postal box).	κ.		
(3) New Reg	jistered Agent	(RA) Signatur		nant in namaintaid in	ilous (2) ah	our the or	w agent must sign here to a	cont the reneintment		
/// Corneration	s: Enter names an	d husinoos addros						coepi ine appointment.		
Title	Name	u business addres		ss Address	, VIÇE FIE	bioeili, Se				
PRES	BILL	HARD	597	Holly	141		City, State, Zip	920840		
V. P	RICK	KELLY	83	WATERFR	LN	N.P	SAGLE FL	82866		
SES	KAREN	KELLY	83	WATERFA	4	DR	SAGLE, I	D 83864		
TREAS	EVONNE	EDWAR			MAN	RD	SPOKANE,	WA 992K		
(5) Board of Dir	rectors names and	business addresse	es (with zip code)	. Attach additiona	I sheet if n	ecessary.		d		
Name		Bu	siness Addr	ess			City, State, Zip			
								U.		
								<u>0</u>		
···										
								0		
	0		. ,					Ö		
(5) Signature:	Grown	o Ed	wards		(6) Dat	e: <i>(</i>	-63-2019			
(7) Type/Print N	ame: EVON	WE E	DWARN	5	(8) Title	e: 7	REAS	a		
	CION		Y WITTED				<u> </u>			
Instructions:	Legibly complete the	ne form above. Sig	n and date this f	orm and return to	the addres	s provide	d above.	Ë		

Form 23 UN 18 2001 IDAHO DE RIMENT OF WATE	R RESOURCES Office Use Only
IDWR/North WELL DRILLER'S RE	PORT Inspected by
1. WELL TAG NO. D D00 17062	Twp RgeSec
DRILLING PERMIT NO 7-7 2-881	@1. WELL TESTS:
Other IDWR No	□ Pump □ Bailer □ Air □ Flowing Artesian
2. OWNER:	Yield gal./min. Drawdowh Pumping Level Time
2. OWNER: Cal Edwards	100 + g.p.m. air Lift from - 196
Address 10607 E Mont Comery City Spokune StateWHZip 99206	
City sparkane state 421p 77206	Water Temp Bottom hole temp
3. LOCATION OF WELL by legal description:	Water Temp. Bottom hole temp.  Water Quality test or comments: Clear no odor
Sketch map location must agree with written location.	Depth first Water Encounter _ 30
N	12. LITHOLOGIC LOG: (Describe repairs or abandonment) Water
Twp. 56 North or South □	Bore Dia, From To Remarks: Lithology, Water Quality & Temperature Y N
Rge 3 Fast □ or West 🗷	8 0 20 3 and + Gravel X
Sec. 3 / 1/4 N/E 1/4 5/4 1/4  Gov't Lot County Sonner 150 acres	20 22 Sond + Grave W/clau V
Gov't Lot County Sonner	22 35 Gravel + Sand
Lat: : Long: : :	6"35 92 Sand + Gravel Vwoter X
Ferry Rd.  (Give at legal name of road + Distance to Road or Landmark)  City Priest River	92 102 Clay - tan
(Give at legst name of road + Distance to Road or Landmark)	
Lt. Sub. Name	LOST O HOOK
	100g.p.m. @ 1996
4. USE:	
Magnetic	
5. TYPE OF WORK check all that apply (Replacement etc.)	
New Well  Modify  Abandonment  Other	
6. DRILL METHOD	
Air Rotary   Cable   Mud Rotary   Other	
7. SEALING PROCEDURES	
SEAL/FILTER PACK AMOUNT METHOD	
Pounds	
Bentosite 0 35 23 5x Pour Ground Pipe	
Was drive shoe used? № □ N Shoe Depth(s) 72	
Was drive shoe seal tested? □ Y□ N How?	
8. CASING/LINER:  Diameter From To Gauge Material Casing Liner Welded Threaded	
Diameter From To Gauge Material Casing Liner Welded Threaded 6'' +2 -72 225 Steel Z	
Length of Headpipe 5' Length of Tailpipe 12'	
9. PERFORATIONS/SCREENS Perforations Method	
(Screen) Screen Type John Sen 705/at	Completed Depth 96' (Measurable)
	Date: Started 5-22-01 Completed 5-25-01
From To Slot Size Number Diameter Material Casing Liner	40 DOULEDIO OPPERIOREION
74 84 70 5" Strinks Serven	13. DRILLER'S CERTIFICATION  NWe certify that all minimum well construction standards were complied with at
74 84 70 5" Stainless Serven	the time the rig was removed.
	Company Name Altablays Drilling Firm No. 510
10. STATIC WATER LEVEL OR ARTESIAN PRESSURE:	Company Name / Pirm No. 5/0
2   ft. below ground Artesian pressurelb.	Firm Official Slauf, work a Date 6-13-01
Depth flow encountered 30 ft. Describe access port or	and CO S
control devices: Well Cap	Driller or Operator Celum Curry Date 6-13-01
560 3W 3 FORWARD WHITE COPY T	(Sign once if Firm Official & Operator)  O WATER RESOURCES

Form 238-7

## IDAHO DEPARTMENT OF WATER RESOURCES WELL DRILLER'S REPORT

# AACTC DKILL	ER 3 REPORT	
1. WELL TAG NO. D0059298	12. STATIC WATER LEVEL AND WELL TESTS:	
DRILLING PERMIT NO. 8LL 1053	Depth first water encountered (ft) 30 Static water level: 12	
Water Right or Injection Wel## 2. OWNER:	Water tump. 50 Bottom hole temp. Describe access port: CBD	
Name: Evonne Edwards	Well Test: Yest Method:	
er er ann armanes and the er and an armanes are	Drawdown (feet) Discharge or yield Test Duration Pump Baller Air Fleelag Attention	
Address: 8812 N. Lehman Rd.	100 gpm 4 x	
cay: Spokane state: WA zap 99217	Welter quality test or community:  Good, clear, no odor	
3. LOCATION OF WELL by legal description:	13. LITHOLOGIC LOG and/or repairs or abandonment:	
Twp. 56 North Rge. 3 West	Remarks, tithology or description	Water
Sec. 31 v4 N/E . S/W 1/4	Bore Dia. From (ft.) To (ft.) Of repairs or abandonment Y	N
16 acres 45 acres 150 acres	10" 0 4 Brown Dirt & River Rock	+
Gov't Lot County Bonner	10" 4 9 Brown River Rock	+
Lat. 48 ° 09 130 Deg, And Dectroil vier.	10° 9 18 Brown Clay and River Rock	+
Long. 116 a 45 313 Dag. And Dackmail min.	10" 18 38 River Rock X	$\top$
Address of well site:	8" 38 58 River Rock and Sand	
City: Priest River	8" 58 65 River Rock-mulit colored, & sand	
Lot Bilk. Sub. Name	8" 65 75 River Rock, Sitty Sand	
4. USE:		$\perp$
X Domestic Municipal Monitor Injection Injection	Note: Plant the man of helicide the head of	+
F TVDE OF BIODIC	Note: Plugged bottom of hole with bentonite and cuttings to shut slity water off.	+
5. TYPE OF WORK:    X   New Well	Cuttings to shut siny water on.	+
		+
DRULL METHOD: All Rotary     SEALING PROCEDURES:		+
Facilitativist Franc To (%) Quantity (for, or %) Hacement entire/dysecodure Reprinciple () 38 2050 Pour		+
B. CASINGALINER:	RECEIVED	+
(nominel) From To Guage/Schoolule Medartal Casing Liner Threaded Welded Glued	WI OF IVED	$\perp$
6* 1 59 250 Steel x x	MAY 2 4 2011	
Was drive shoe used? Y8S Shoe Depth 59'	Pirt 2 1 20(1	
9. PERFORATIONS/SCREENS	IDWR / NORTH	
Perforations X Yes No Method Perforator	IDWN / NORTH	-
Manufactured screen X Yes No Type Johnson Stainless Steel 70 slot		+
Method of Installation:		+-
From   To   Ulot Size   Number   Diam.   Material   Quage or Echoelule		
40   50   1"   40   6"   steel   250	Completed Dept 63 Date Completed: 5/13/2011	
37 47 70 SOC 3 SUBBSS SEED SUCCII	14. DRILLER'S CERTIFICATION:	
Lungth of Hamilpho 10 feet Langth of tallipho: 6 feet	Company Name: All-Ways Drilling, Inc. Co. No. 510	·
	1 1 11 11 11	
Pachar X Yes Type: K-Packer	Principal Driller Stanley LWords Date 5/15/1	/
10. FILTER PACK	Driller Stanley K Wolfe Date	
	Diliker Cizziney it viole Date	
Fifther Manufactural Francia To WL/Velutine Planciament Medited NONE	Onombor II	
I WORL	Operator II Date	
11. FLOWING ARTESIAN:		
	*Clausehus of Drinstand Drifter and do countries are a	
	"Signature of Principal Differ and rig operator are required.  Stanley World 5/15/	/
Describe control device: Cap	grany work 3/13/	//_

5LeN 03W 31



### State of Idaho DEPARTMENT OF WATER RESOURCES

NORTHERN Region • 7600 N MINERAL DR STE 100 • COEUR D ALENE, ID 83815-7763

Phone: (208)762-2800 • Fax: (208)769-2819 • Website: www.idwr.idaho.gov

Gary Spackman Director

March 26, 2020

ON THE WATERFRONT HOMEOWNERS ASSN INC 8812 N LEHMAN RD SPOKANE, WA 99217-9659

RE: Application for Permit No. 96-9791

Dear Applicant(s):

The Department of Water Resources has received your water right application. Please refer to the number referenced above in all future correspondence regarding this application.

A legal notice of the application has been prepared and is scheduled for publication in the BONNER COUNTY DAILY BEE on 4/2/2020 and 4/9/2020. Protests to this application may be submitted for a period ending ten (10) days after the second publication.

If the application is protested, you will be sent a copy of each protest. All protests must be resolved before the application can be considered for approval. If the protest(s) cannot be resolved voluntarily, the Department will conduct a conference and/or hearing on the matter.

If the application is not protested, the Department will process your application and notify you of any action taken on the application. If your application is approved, the Department will send you a copy of the permit.

Please contact this office if you have any questions regarding the application.

Sincerely,

Tammy Alleman

Administrative Assistant

Denny all

#### **Alleman, Tammy**

From:

Alleman, Tammy

Sent:

Thursday, March 26, 2020 8:27 AM

To:

'Chantilly.Higbee@deq.idaho.gov'; 'Anna.Moody@deq.idaho.gov'

Subject:

Request for Comments on WR# 96-9791

#### Dear Interested Agencies:

The Department of Water Resources is seeking written comment and/or recommendations from your agency regarding the above referenced Water Right application. You can find copies of the application attached to the email and also at: <a href="http://www.idwr.idaho.gov/apps/ExtSearch/WRADJSearch.work.aspx">http://www.idwr.idaho.gov/apps/ExtSearch/WRADJSearch.aspx</a>.

This office can publish notice of the application as soon as the initial review is completed; therefore, your prompt response to this request is appreciated. If your agency desires to formally protest the approval of the application, you may do so after the notice is published by filing a written protest along with a \$25.00 filing fee within 10 days after final publication. The deadline for comments on the application is April 20, 2020.

Please contact the Northern Region Office at (208) 762-2800 if you have any questions regarding the application.

Thank you,

Tammy

Tammy Alleman
Administrative Assistant
Idaho Department of Water Resources
7600 N Mineral Drive, Suite 100
Coeur d'Alene, ID 83815-7763
Phone: (208) 762-2800
Fax (208) 762-2819

#### Alleman, Tammy

From:

Alleman, Tammy

Sent:

Thursday, March 26, 2020 8:26 AM

To:

'bcdblegals@cdapress.com'

**Subject:** 

Legal Notice

Attachments:

Legal Notice for 96-9791, 96-9793, 96-9796.docx

Please publish the enclosed legal notice in the <u>Bonner County Daily Bee</u> on the dates indicated <u>April 2<sup>nd</sup> & April 9<sup>th</sup>, 2020</u> (once a week for two consecutive weekly issues). If you cannot publish the notice on the proposed dates, please contact us immediately. Please send a proof once you have the article ready for print for our review.

An affidavit of publication must be submitted to the Department along with the publication bill. Please send the affidavit and bill to this office before **April 20, 2020**. Your cooperation is appreciated.

Thank you,

#### **Tammy**

Tammy Alleman Administrative Assistant Idaho Department of Water Resources 7600 N Mineral Dr., Ste 100 Coeur d'Alene, ID 83815

Email: Tammy. Alleman@idwr.idaho.gov

Phone: (208) 762-2800 Fax (208) 762-2819 The following application(s) have been filed to appropriate the public waters of the State of Idaho:

96-9791

ON THE WATERFRONT HOMEOWNERS ASSN INC

8812 N LEHMAN RD

SPOKANE, WA 99217-9659

Point of Diversion SESW

S31 T56N R03W

**BONNER County** 

Source GROUND WATER

Point of Diversion SESW

S31 T56N R03W

BONNER County

Source GROUND WATER

Use: DOMESTIC 01/01 to 12/31

Total Diversion: 0.06 CFS Date Filed: 03-13-2020 Place Of Use: DOMESTIC T56N R03W S31 NESW

#### 96-9793

TERRY ALAN THURLOW
12963 W PINE ST
SANDPOINT, ID 83864-7331
Point of Diversion SESW
S19 T57N R02W
BONNER County
Source UNNAMED STREAM
Tributary HORNBY CREEK
Use: AESTHETIC STORAGE

01/01 to 12/31 Total Diversion: 0.3 AF Date Filed: 03-18-2020

Place Of Use: AESTHETIC STORAGE

**T57N R02W S19 SESW** 

#### 96-9796

**RON DISHAW** 31827 HIGHWAY 200 SANDPOINT, ID 83864-8879 Point of Diversion L3(SESW) S27 T57N R01E **BONNER County** Source GROUND WATER Use: DOMESTIC 01/01 to 12/31 0.04 CFS Use: IRRIGATION 04/01 to 10/31 0.03 CFS Total Diversion: 0.07 CFS Date Filed: 03-20-2020 Place Of Use: DOMESTIC T57N R01E S27 L3(SWSE),L3(SESW) Place Of Use: IRRIGATION T57N R01E S27 L3(SWSE) Total Acres: 1

Permits will be subject to all prior water rights. For additional information concerning the property location, contact the Northern office at (208)762-2800; or for a full description of the right(s), please see

https://idwr.idaho.gov/apps/ExtSearch/WRApplicationResults/. Protests may be submitted based on the criteria of Idaho Code § 42-203A. Any protest against the approval of this application must be filed with the Director, Dept. of Water Resources, Northern Region, 7600 N MINERAL DR STE 100, COEUR D ALENE ID 83815-7763 together with a protest fee of \$25.00 for each application on or before 4/20/2020. The protestant must also send a copy of the protest to the applicant.

GARY SPACKMAN, Director Published on 4/2/2020 and 4/9/2020