FORM 202 BOVE 1 VED

## 83483 STATE OF IDAHO DEPARTMENT OF WATER RESOURCES

Ident. No. 95-17942

MAR 30 2020

## **APPLICATION FOR PERMIT**

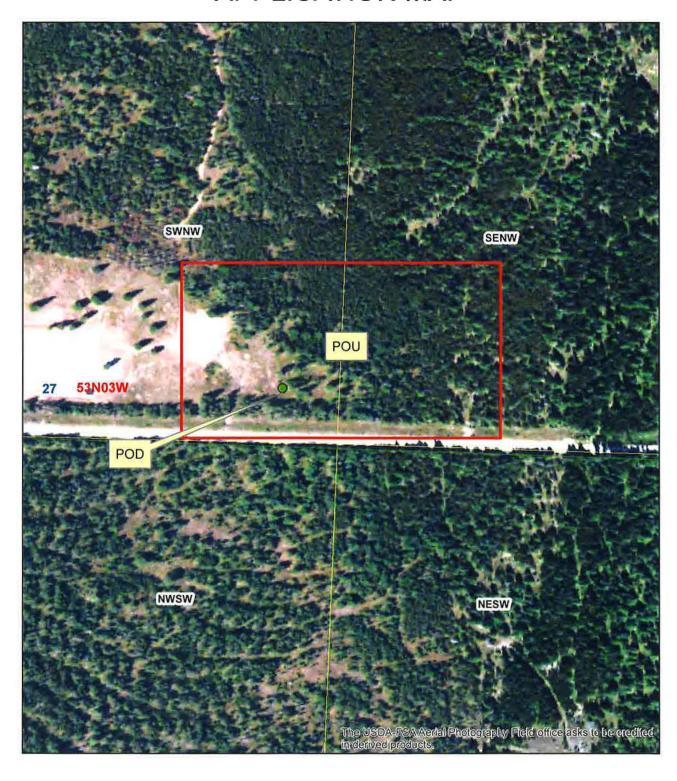
To appropriate the public waters of the State of Idaho

Mailing a State <u>ID</u> Name of		1220	Nami	e connec	Name of applicant(s) WINTER STATION LLC  Name connector (check one): and or and/or								
State ID		1220	_ City ATHOL										
Name of				ZIP 8	3801		Email L	ONETREE40@R	EAGAN.C	ОМ			
Turilo Oi	Name of representative, if any												
Mailing address													
State				ZIP			Email_						
							n to the representat ant and copies to th		applicant C	)R			
☐ Th	e repre	sentat	ive is a	uthoriz	zed to s	sign for	for the applicant but the applicant. Attac	ch a Power of Atto	rney or othe	er documentation.			
Source of	of water	supp	ly GRU	טאטע	VVATE	K	which	is a tributary of _					
Location	of poir	it(s) of	,	ion:									
Twp	Rge	Sec	Govt Lot	1/4	1/4	1/4	County	Source		Local name or tag #			
53N	03W	27			SW	NW	KOOTENAI	GROUNDW	ATER				
Amount	(cfs or acr	7 CFS	r year)	r		MMER OMES				31 (both dates inclusiv 31 (both dates inclusiv			
Amount 0.15 CFS for (cfs or acre-feet per year)				r	IRRIGATION purposes from4/				_ to _10/3	(both dates inclusiv			
Total qua	antity to	be a	opropri	ated is	s (a)	0.20	cubic feet per sec	ond (cfs) and/or (	b)	_ acre-feet per year (a			
Propose	a aiven	ung wo e and	size of	devic	AS 115A	d to div	vert water from the	SOURCE APPLICA	NT PLAN	S TO DRILL WELL			
WITH	PRES	SURE	TANK	S FO	R USE	S.	vert water nom the						
b. Heigh	nt of sto	rage o	dam			feet; a	ctive reservoir cap	acity	acre-fee	et; total reservoir capaci			
		ac	re-feet.	. If the	reserv	oir will	be filled more than	once each year, d	escribe the	refill plan in item 12. F			
dams	10 fee	t or m	ore in h	eight.	AND h	aving a	storage capacity o	f 50 acre-feet or n	nore, subm	it a separate Application			
for Co	onstruc	tion or	Enlarg	emen	t of a N	New or	Existing Dam. App	olication required?	☐ Yes	□ No			
c. Propo	osed we	ell diar	neter is	s	6	in	ches; proposed de	pth of well is	600	_ feet.			
d. Is gro	ound wa	ater wi	th a ter	npera	ture of	greate	r than 85°F being s	sought?   Yes	☐ No				
e. If wel	l is alre	ady dr	illed, w	hen?			; drilling firm			garde to the state of the state			
well v	vas drill	ed for	(well c	wner)				; Drillin	g Permit N	O ANNEI			
										APR 0.9 2020			
	ro					F	or Department Use						


Description of proposed uses (if irrigation only, go to item 9): a. Hydropower; show total feet of head and proposed capacity in kW... b. Stockwatering; list number and kind of livestock. 40 HEAD OF MIXED STOCK c. Municipal; must complete and attach the Municipal Water Right Application Checklist. d. Domestic; show number of households 1 HOME e. Other; describe fully. DOMESTIC USE IS FOR 1 HOME AND FOR DOMESTIC WATER FOR CUSTOMERS ON FARM. COMMERCIAL USE WILL BE FOR GREENHOUSE WATERING Description of place of use: a. If water is for irrigation, indicate acreage in each subdivision in the tabulation below. b. If water is used for other purposes, place a symbol of the use (example: D for Domestic) in the corresponding place of use below. See instructions for standard symbols. NE NW SW SE TWP **RGE** SEC **TOTALS** NE NW SW SE NE NW SW SE NE NW SW SE NW SW SE NE 03W 27 53N D.S D,S C C 4 1 5 Total number of acres to be irrigated: 10. Describe any other water rights used for the same purposes as described above. Include water delivered by a municipality. canal company, or irrigation district. If this application is for domestic purposes, do you intend to use this water, water from another source, or both, to irrigate your lawn, garden, and/or landscaping? \_ 11. a. Who owns the property at the point of diversion? TARA WALKER REVOCABLE TRUST b. Who owns the land to be irrigated or place of use? TARA WALKER REVOCABLE TRUST c. If the property is owned by a person other than the applicant, describe the arrangement enabling the applicant to make this filing: SEE ATTACHED 12. Describe your proposal in narrative form, and provide additional explanation for any of the items above. Attach additional pages if necessary. APPLICANT PLANS TO DRILL WELL FOR THE IRRIGATION OF 5 ACRES AND FOR STOCKWATERING OF 40 HEAD OF MIXED STOCK. APPLICANT PLANS TO USE COMMERCIAL WATER FOR GREENHOUSE IRRIGATION. DOMESTIC USE WILL BE FOR 1 HOME AND FOR DOMESTIC USES OF CUSTOMERS AT FARM INCLUDING RESTROOMS AND WASHING AREAS. 13. Time required for completion of works and application of water to proposed beneficial use is 5 years (minimum 1 year). 14. MAP OF PROPOSED PROJECT REQUIRED - Attach an 8½" x 11" map or maps clearly identifying the proposed point of diversion, place of use, section #, township & range. The map scale shall not be less than two (2) inches equal to one (1) mile. The information contained in this application is true to the best of my knowledge. I understand that any willful misrepresentations made in this application may result in rejection of the application or cancellation of an approval. Signature of Applicant Signature of Applicant MA Print Name (and title, if applicable) Print Name (and title, if applicable)


1 ...

# **APPLICATION MAP**



# Legend







#### **Land Agreement**

#### Between

#### Tara L. Walker Revocable Trust

#### And Monty & Laura Winter, Winter Station, LLC

In an effort to progress in the development of "The Farm", Monty and Laura Winter agree to pay Tara Walker, Trustee of the Tara L. Walker Revocable Trust, Dated January 15, 2003 (herein the "Trust") a sum of \$5000 for a down payment for a proposed land purchase from Tara Walker's Parcel AIN 109073. Said property is ten acres located on the north right-of-way line of E. Son Shine Way, approximately 750 feet east of the intersection of Lawrence and E. Son Shine Way in Athol, Idaho. Paying this down payment in advance of the Land Purchase Agreement will enable Monty & Laura Winter to begin the tree clearing, stump removal, land preparation for grass planting, and placement of fencing on the said ten acres. It is agreed the \$5000 is a down payment towards the purchase of the land, however if the CUP or minor subdivision is unsuccessful, the \$5000 down payment is nonrefundable, and any improvements made on the property will revert to the Trust. In the event such improvements revert to the Trust, the Trust shall have no liability, duty or obligation to reimburse Monty and Laura Winter for the cost thereof.

Monty and Laura Winter shall be responsible, at their sole cost and expense, to pursue and obtain the CUP amendment, minor subdivision, and/or site disturbance permit. The Trust shall not be responsible to handle or pursue any matter relating to said CUP amendment, minor subdivision, and/or site disturbance permit.

In addition to the down payment, Monty and Laura Winter agree to pay \$1000 rent, paid on the 15th of the month until the Minor Subdivision application is approved. Payments will start on the 15th day of September 2019. After the minor subdivision approval, the monthly payments will increase to \$1,500, comprised of \$1000 rent and \$500 towards the land down payment. The lease shall include a 24 month option to purchase said newly created 10 acre parcel for \$200,000.00.

Provided, in the event Monty and Laura Winter are unable to properly procure a minor subdivision on or before May 15, 2020, then the both this Land Agreement and said lease with option to purchase shall automatically expire and the Trust shall be entitled to retain any all payments received thereunder, whether classified as monthly rentals and/or a down payment.

Prior to commencing any form of construction activity or site improvement work, Monty and Laura Winter shall be required: (i) to obtain a performance bond for the full cost of the expected construction activity or site improvement work to be performed between September 15, 2019 and May 15, 2020; and (ii) obtain a policy of liability insurance of a type and amount acceptable to the Trust, naming the Trust as an additional insured as loss payee.

**LAND AGREEMENT - 1** 

SCANNED APR U 9 2020 In addition, Tara Walker agrees to sign an affidavit in support of the requirements of the Conditional Use Permit to affirm her acknowledgment of the proposed "The Farm" project on her property in order to accelerate the submission of the Conditional Use Permit prior to the execution of the Land Purchase Agreement.

	A .
Signature - Tara L. Walker Revocable Trust	Notary:
9 - 13 - 2019 Date	
Signature- Monty D. Winter	Signature - Laura K. Winter
9-13-19 Date	9-13-2019 Date



# State of Idaho DEPARTMENT OF WATER RESOURCES

NORTHERN Region • 7600 N MINERAL DR STE 100 • COEUR D ALENE, ID 83815-7763

Phone: (208)762-2800 • Fax: (208)769-2819 • Website: www.idwr.idaho.gov

Gary Spackman Director

April 9, 2020

WINTER STATION LLC 12200 E HUMMINGBIRD LN ATHOL, ID 83801-8672

RE: Application for Permit No. 95-17942

Dear Applicant(s):

The Department of Water Resources has received your water right application. Please refer to the number referenced above in all future correspondence regarding this application.

A legal notice of the application has been prepared and is scheduled for publication in the COEUR D ALENE PRESS on 4/16/2020 and 4/23/2020. Protests to this application may be submitted for a period ending ten (10) days after the second publication.

If the application is protested, you will be sent a copy of each protest. All protests must be resolved before the application can be considered for approval. If the protest(s) cannot be resolved voluntarily, the Department will conduct a conference and/or hearing on the matter.

If the application is not protested, the Department will process your application and notify you of any action taken on the application. If your application is approved, the Department will send you a copy of the permit.

Please contact this office if you have any questions regarding the application.

Sincerely,

Tammy Alleman

Administrative Assistant

#### **Alleman, Tammy**

From: Alleman, Tammy

Sent: Thursday, April 9, 2020 12:10 PM

To: 'Chantilly.Higbee@deq.idaho.gov'; 'Anna.Moody@deq.idaho.gov'

**Subject:** Request for Comments WR#95-17942

#### Dear Interested Agencies:

The Department of Water Resources is seeking written comment and/or recommendations from your agency regarding the above referenced Water Right application. You can find copies of the application attached to the email and also at: <a href="http://www.idwr.idaho.gov/apps/ExtSearch/WRAJSearch/WRADJSearch.aspx">http://www.idwr.idaho.gov/apps/ExtSearch/WRAJSearch/WRADJSearch.aspx</a>.

This office can publish notice of the application as soon as the initial review is completed; therefore, your prompt response to this request is appreciated. If your agency desires to formally protest the approval of the application, you may do so after the notice is published by filing a written protest along with a \$25.00 filing fee within 10 days after final publication. The deadline for comments on the application is May 4, 2020.

Please contact the Northern Region Office at (208) 762-2800 if you have any questions regarding the application.

Thank you,

**Tammy** 

Tammy Alleman
Administrative Assistant
Idaho Department of Water Resources
7600 N Mineral Drive, Suite 100
Coeur d'Alene, ID 83815-7763
Phone: (208) 762-2800
Fax (208) 762-2819

#### Alleman, Tammy

From:

Alleman, Tammy

Sent:

Thursday, April 9, 2020 12:08 PM

To:

'LEGALS@CDAPRESS.COM'

Subject:

**Legal Notice** 

**Attachments:** 

Legal Notice 95-17941 & 95-17942.docx

Please publish the enclosed legal notice in the <u>Coeur d'Alene Press</u> on the dates indicated <u>April 16<sup>th</sup> & April 23<sup>rd</sup>, 2020</u> (once a week for two consecutive weekly issues). If you cannot publish the notice on the proposed dates, please contact us immediately. Please send a proof once you have the article ready for print for our review.

An affidavit of publication must be submitted to the Department along with the publication bill. Please send the affidavit and bill to this office before **May 4**<sup>th</sup>, **2020**. Your cooperation is appreciated.

Thank you,

### Tammy

Tammy Alleman
Administrative Assistant
Idaho Department of Water Resources
7600 N Mineral Drive, Suite 100
Coeur d'Alene, ID 83815-7763
Phone: (208) 762-2800

Fax (208) 762-2819

The following application(s) have been filed to appropriate the public waters of the State of Idaho: 95-17941 TWYLA M. ANGELOS REVOCABLE LIVING TRUST 15 GOODRICH LN ESSEX JCT, VT 05452-2528 Point of Diversion L4(SWNW) S1 T52N R05W **KOOTENAI** County Source TWIN LAKES Tributary RATHDRUM CREEK Use: DOMESTIC 01/01 to 12/31 Total Diversion: 0.02 CFS Date Filed: 03-30-2020 Place Of Use: DOMESTIC T52N R05W S1 L4(SWNW)

#### 95-17942

WINTER STATION LLC 12200 E HUMMINGBIRD LN ATHOL, ID 83801-8672 Point of Diversion SWNW S27 T53N R03W **KOOTENAI** County Source GROUND WATER Use: STOCKWATER 01/01 to 12/31 0.02 CFS Use: COMMERCIAL 01/01 to 12/31 0.03 CFS Use: DOMESTIC 01/01 to 12/31 0.07 CFS Use: IRRIGATION 04/01 to 10/31 0.15 CFS Total Diversion: 0.2 CFS Date Filed: 03-30-2020 Place Of Use: COMMERCIAL, DOMESTIC, IRRIGATION, STOCKWATER T53N R03W S27 SWNW,SENW

Permits will be subject to all prior water rights. For additional information concerning the property location, contact the Northern office at (208)762-2800; or for a full description of the right(s), please see

https://idwr.idaho.gov/apps/ExtSearch/WRApplicationResults/. Protests may be submitted based on the criteria of Idaho Code § 42-203A. Any protest against the approval of this application must be filed with the Director, Dept. of Water Resources, Northern Region, 7600 N MINERAL DR STE 100, COEUR D ALENE ID 83815-7763 together with a protest fee of \$25.00 for each application on or before 5/4/2020. The protestant must also send a copy of the protest to the applicant. Published on 4/16/2020 and 4/23/2020

GARY SPACKMAN, Director

Total Acres: 5