# MAR 0 6 2020

FORM 202 Rev. 09/16 DEPT OF WATER RESOURCES SOUTHERN REGION

STATE OF IDAHO

Ident. No. 71-1100 Z

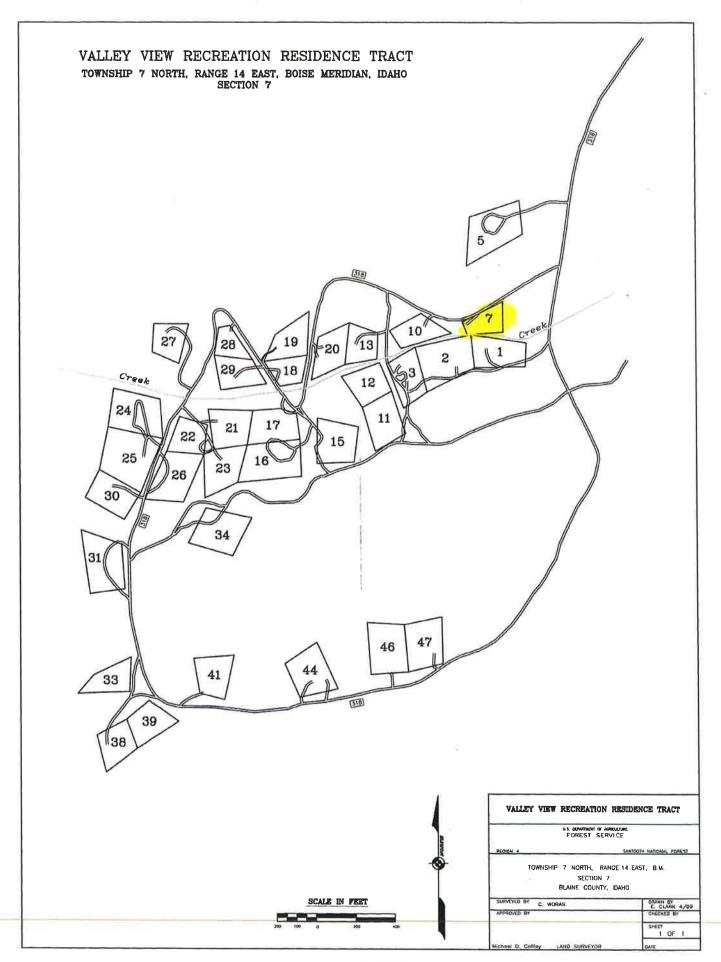
DEPARTMENT OF WATER RESOURCES

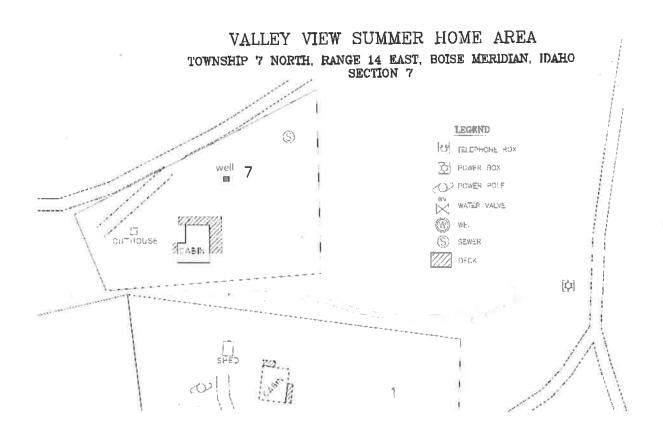
# **APPLICATION FOR PERMIT**


To appropriate the public waters of the State of Idaho

1.	Name o	of applic	ant(s)	Phone208-423-7514												
	Mailing	Name connector (check one): and or and/or									City _Jerome					
	State Idaho ZIP 83338															
2.	Name o	of repres	entati	Phone 801-625-5150												
		address		City Ogden												
						34401		Fmail K	Kathryn.conant@u	ousda.gov jill.allavodeusda						
	a. 🗌 S	end all o	corresp	onden	ce for	this ap	plicatio	on to the representat	tive and not to the							
	<b></b> ✓S	end orig	jinal co	rrespo	ndenc	e to the	applic	cant and copies to th	ne representative.							
	<b></b> ✓T	he repre	esenta	tive is a	uthori	zed to	sign fo	n for the applicant burther the applicant. Attac	ch a Power of Atto	rney or ot	her documentation.					
3. Source of water supply Groundwater which is a tributary of																
4.	Locatio	n of poi	nt(s) of	fdivers	ion:											
	Twp Rge Se			Govt Lot	1/4	1/4	1/4	County	Source		Local name or tag #					
	7N	14E	7	7 SW NE Blaine Groundwa					ater							
5.	Water	will be u	sed fo	r the fo	llowing	g purpo	ses:									
	Amount 0.04 cfs for Domestic purposes from 1/1 to 12/31 (both dates inclusive)															
	(cfs or acre-feet per year)  Amount for purposes from to (both dates inclusive)															
	(cis of acre-teet per year)															
	Amount for purposes from to (both dates in (cfs or acre-feet per year)															
	Amoun	t		fo	r	oses from	to	(both dates inclusive)								
_		(cts or ac	re-teet po	er year)												
6.					ated is	s (a) _	0.04	_ cubic feet per sec	cond (cfs) and/or	(b)	acre-feet per year (af).					
7.	Proposed diverting works:  a. Describe type and size of devices used to divert water from the source. Well with pump to pressure tank to															
	recr	eation r	esiden	ce.	devic	es use	a to a	vert water from the	source	T partip to	pressure tank to					
	b. Height of storage dam feet; active reservoir capacity acre-feet; total reservoir capacity															
	acre-feet. If the reservoir will be filled more than once each year, describe the refill plan in item 12. For															
	dams 10 feet or more in height AND having a storage capacity of 50 acre-feet or more, submit a separate Application															
	for Construction or Enlargement of a New or Existing Dam. Application required?															
	c. Proposed well diameter is inches; proposed depth of well is feet.															
		d. Is ground water with a temperature of greater than 85°F being sought? ☐ Yes ☑ No														
	e. If we	ell is alre	eady d	rilled, v	vhen?			; drilling firm			, ,					
	well	was dri	lied fo	r (well d	owner	)			; Drillir	ig Permit	No					
								For Department Use								
	ceived by					Date		2020 Tim		eliminary o	heck by					
Fe	e \$ 1/C	000	Re	ceipted	by _	56		Receipt No.	C FO 1	2	Date 3/6/20					

8.	Descrip	escription of proposed uses (if irrigation only, go to item 9):																		
		. Hydropower; show total feet of head and proposed capacity in kW																		
		Stockwatering; list number and kind of livestock.																		
		. Municipal; must complete and attach the Municipal Water Right Application Checklist.																		
		d. Domestic; show number of households One recreation residence.																		
	e. Our	. Other; describe fully																		
	-																			
9.	Descrip	escription of place of use:																		
	<ul> <li>If water is for irrigation, indicate acreage in each subdivision in the tabulation below.</li> <li>If water is used for other purposes, place a symbol of the use (example: D for Domestic) in the corresponding place</li> </ul>																			
	D. ITW	ater is se heli	usea t	or oth	ructio	rpose ne for	s, piac	ce a s dard s	ymbo	l of th	e use	(exar	nple:	D for	Dome	estic) i	n the	corres	spond	ling place
	Ol u	of use below. See instructions for standard symbols.																		
	TWP	RGE	SEC		N	ΙE			N	NW			sw			SE				TOTALS
				NE	NW	sw	SE	NE	NW	sw	SE	NE	NW	sw	SE	NE	NW	SW	SE	TOTALS
	7N	14E	7			D														
				Ì																
		al num		_		-	-				_		_					-		
11.		o own:	s the p s the la	roper and to owne	be irr d by a	igate perso	d or pi on oth	lace o	of use	Uni	ted St	ates	of Am	erica	geme	nt ena	abling	the ap	plica	nt to make
12.	Descri pages	be you if nece	r prop	osal ir Va	n narra Iley V	ative f iew R	orm, a	and pr	rovide Reside	additi nce T	onal e	explar .ot 7.	nation	for ar	y of th	ne iter	ns abo	ove. A	ttach	additional
13.	Time r	equire	d for c	omple	etion o	of wor	ks an	d app	licatio	n of w	ater t	o prop	oosed	bene	ficial	use is	_5_	years	( <u>minin</u>	num 1 year).
14.	MAP ( diversi mile.	OF PRO	OPOS ace of (	ED PI JS0, S	ROJE ection	CT RI ı #, tov	E <b>QUII</b> wnshi	RED - p & ra	Attacinge.	h an 8 The m	l½" x lap so	11" ma ale sh	ap or r nall no	maps t be le	clearl ess th	y iden an two	tifying (2) in	the p ches	ropos equa	sed point of I to one (1)
The	inform	mation	ons m	ainec ade i	l in th n this	nis appl	plica	ition in ma	is trud y resu	e to t ilt in r	he be eject	est of ion of	my l the a	know pplic	ledge ation	. I ur or ca	derst ncella	and t	hat a	iny willfu approval
Sign	nature o	f Applir	cant			(				=	QI.	netur	e of A	nlicer	nt .					
•	hryn J.			ector o	oflan	ids ar	id Min	erals			Olí	inatul	o oi A	piioai						
	t Name					30 01				-	Pr	int Na	me (ar	d title	if apr	olicable	∍)			
-111													,				•			







the Federal Courts if an action is brought to enforce responsibilities in relation to the environmental review process and that these responsibilities have been satisfied. HUD's approval of the certification satisfies its responsibilities under NEPA and related laws and authorities, and allows IHFA to use

OBJECTIONS TO RELEASE OF FUNDS HUD will accept objections to its release of funds and IHFA's certification for a period of fifteen days following the anticipated submission date or its actual receipt of the request (whichever is later) only if they are on one of the following bases: (a) the certification was not executed by the Certifying Officer of the RE (b) the RE has omitted a step or failed to make a decision or finding required by HUD regulations at 24 CFR Part 58; (c) the grant recipient has committed funds or incurred costs not authorized by 24 CFR Part 58 before approval of a release of funds by HUD; or (d) another Federal agency acting pursu-ant to 40 CFR P art 1504 has submit-ted a written finding that the project is unsatisfactory from the standpoint of environmental quality. Objections must be prepared and submitted in accordance with the required procedures (24 CFR Part 58) and shall be addressed to HUD at CPD Director, 1220 SW 3rd Ave., Suite 400, Portland, OR 97204-2825, Potential objectors should contact HUD to verify the actual last day of the objection period

Cory Phelps, Vice President Project

Finance/Certifying Officer
Esta notificación en español
está disponible en el sitio de web de Idaho Housing and Finance Association, cual es https://www.ida-hohousing.com/federal-programs/ legal-notices-plans-and-reports/





EQUAL

and Finance

PUBLISH **IDAHO MOUNTAIN EXPRESS** MAY 6, 2020

# NOTICE OF HISTORIC DEMOLITION

On May 7, 2020, a 60-day waiting period begins for the historic demolition of the building at 660 N 4th Avenue (Lot 1, Block 1, W Ketchum Fadeaway Townhomes) built in 1943, The public is invited to comment through July 7, 2020 at 5:00 PM. Comments can be sent to participate@ketchumida-ho.org or sent to Ketchum Planning and Building, PO Box 2415, Ketchum, Idaho 83340

> PUBLISH IDAHO MOUNTAIN EXPRESS

NOTICE OF BOARD OF TRUSTEES VACANCY TRUSTEE ZONE NO. 4

Blaine County School District #61 Announces a Vacancy on the Board of Trustee In Trustee Zone No. 4

General Description of Trustee

Includes East of Big Wood River, North of Deer Creek Rd.; North of West Meadow Dr to Buttercup, West of Buttercup to Highway 75, West of Highway 75 to Ketchum, West of Trail Creek to rejoin Highway 75 near Big Wood Golf course, North to County

Anyone interested in this vacancy should contact: Vicki Pitcairn, Clerk of the Board Blaine County School District 118 West Bullion Street Hailey, ID 83333 (208) 578-5000 vpitcairn@blaineschools or

APPLICANT LETTERS OF INTEREST ARE DUE: Friday, May 29th at 4:00 P.M.

#### PUBLISH IDAHO MOUNTAIN EXPRESS MAY 6 & 13, 2020

LEGAL NOTICE BLAINE COUNTY BOARD OF COUNTY COMMISSIONERS MAY 26, 2020

Blaine County Board of County Commissioners will hold a public meeting upstairs in the Old County Courthouse located at 206 First Ave So, in Hailey, Items on their agenda include the following:

ACTION ITEM: Comprehensive Plan - Chapter 6, Public Services, Facilities and Utillies, Continuation (from March 17, 2020) of public hearing and consideration of proposed amendments to Title 8, Ch. 1, Comprehensive Plan. The proposed Chapter 6 would replace two sections of the current plan: Section 13, Public Services, Facilities and Utilities and Section 4, Governmental Agencies Affecting Blaine County. The chapter also covers School Facilities & Transportation and National Interest Electric Transmission Corridors, These are required elements of a comprehensive plan per Idaho Code Section 67-6508. The Planning & Zoning Commission recommended approval of the chapter on February 23, 2017.

This meeting is open to the public but attendees are STRONGLY ENCOURAGED to attend by web access rather than in person. The meeting agenda will be posted to the Blaine County website at www blainecounty.org by the Thursday prior to the hearing. Please check the meeting agenda for further instructions for digital web access.

The materials associated with this meeting are available for review at Land Use and Building Services locat-ed in the Blaine County Annex at 219 First Avenue South, Suite 208 in Hailey and on the Blaine County web page at <a href="https://www.blainecounty.org">www.blainecounty.org</a>. To receive adequate consideration, written comments in excess of one page should be forwarded to Blaine County at least 4 days prior to the public hearing by mail, e-mail to pzcounter@co.blaine.id.us. or by fax to (208) 788-5576

#### PUBLISH IDAHO MOUNTAIN EXPRESS MAY 6, 2020

The following application(s) have been filed to appropriate the public waters of the State of Idaho: 71-11002 STATES OF AMERICA ACTING THROUGH

USDA FOREST SERVICE 370 AMERICAN AVE JEROME, ID 83338-6162

Point of Diversion SWNE S7 T07N R14E BLAINE County Source GROUND WATER Tribulary Use: DOMESTIC 01/01 to 12/31 0.04 CFS

Total Diversion: 0.04 CFS Date Filed: 03-06-2020

Date Filed: 03-08-2020
Place Of Use: DOMESTIC
TOTN R14E S7 SWNE
Application for permit proposes to
divert 0.04 cfs from a proposed well
for domestic purposes for an existing
recreational summer home. Proposed point of diversion and place of use is located approximately 3.3 miles east and 18.3 miles south of the highway 21 & 75 intersection in Stanley. This applicalion proposes the diversion and use of water from ground water tributary to the Salmon River Wild & Scenic River. The decreed minimum stream flow rights for the federal Wild & Scenic Rivers are subordinate to certain categories of water use and to specific amounts of water use established after the minimum stream flow. The water use proposed in this application will benefit from the subordination provision because it is for domestic

#### NOTICE OF PROPOSED CHANGE OF WATER RIGHT TRANSFER NO. 83946

BLAINE COUNTY RECREATION DISTRICT, 1050 FOX ACRES RD STE 107, HAILEY, ID 83333-0020 has filed Application No. 83946 for changes to the following water rights

within BLAINE County(s): Right No(s) 37-23219, 37-23220, 37-23221, No(s), 37-23219, 37-23220, 37-23221, 37-23220, 37-23223. The purpose of the transfer is to change a portion of the above rights as follows: Application for transfer proposes to change the place of use (POU) and modify some points of diversion (POU) for two ground water and three Quigley Creek rights, with a total flow rale of 0.11 cfs. The ground water rights are currently authorized to divert from an existing well located approximately 0.9 existing well located approximately 0.9 mile east of the intersection of Bullion St and Main St in Hailey. The trans-fer proposes to add an existing well located approximately 1.2 miles east of Hailey to allow for diversion from two wells. One Quigley Creek right, which is currently diverted at a point approxi-mately 1,2 miles east and 0,1 mile north of Hailey, will change its POD to an existing diversion located approxi-mately 1.7 miles upstream on Quigley That right also proposes to change its irrigation storage POU from its current location on Quigley Creek, 1.2 miles east and 0.1 mile north o Hailey, to an existing reservoir 1.7 miles upstream on Quigley Creek transfer also proposes to change the rrigation POU for all five rights from its present location, approximately 1.6 miles east of Hailey, to a location approximately 1.2 miles east of Hailey.

Permits will be subject to all prior water rights. For additional information concerning the property locations, contact Southern Region office at (208) 736-3033; or for a full description of the rights &/or proposed transfer, please see https://research.idwr.idaho.gov Protests may be submitted based on the criteria of Sec 42-222 and 42-203A, Iden Code. Any protest against the approval of this application(s) must be filed with the Director, Dept. of Water Resources, Southern Region, 650 ADDISON AVE W, STE 500, TWIN FALLS, ID 83301-5858 together with a protest fee of \$25.00 for each application on or before May 26, 2020. The prolestant must also send a copy o the protest to the applicant

GARY SPACKMAN Director

PUBLISH **IDAHO MOUNTAIN EXPRESS** MAY 6 & 13, 2020

#### LEGAL NOTICE BLAINE COUNTY HEARING EXAMINER MAY 21, 2020 AT 6:30 P.M.

On Thursday, May 21, 2020, the Blaine County Hearing Examiner will hold a public meeting beginning at 6:30 p.m. upstairs in the main meeting room in the Old County Courthouse located at 206 First Ave. So., in Hailey Public comment will be taken and entered into the record for the public hearing on the following:

ACTION ITEM: 126 TIMBERLINE RD; VARIANCE: A continuation of a pub lic hearing and consideration of an application by Britlany Barker for a 9'3" variance (setback of 5'9") to the 15' front yard setback off of Timberline Road The applicant has constructed a front entrance in violation of the current required setbacks and wish es to obtain a variance to bring the new structure into compliance. The 3.391-acre property is Lot 76, Block
 Willowood Subdivision, also known as 126 Timberline Road and is zoned Low Density Residential District (R-1) with areas of Floodplain (FP), Riparian Setback (RS) and Mountain Overlay Districts (MOD)

ACTION ITEM: 150 BARLOW RD; SCENIC HIGHWAY OVERLAY SITE ALTERATION: A public hearing on and consideration of an application by Frank and Karen Willey, for a site of the public hearing the state of the sta alteration permit in the Scenic Highway Overlay (SHO) District for trees planted the summer of 2019 without a permit The 5 05-acre property is Lot 5, Barlow Subdivision, zoned Rural Residential District (R-2.5)

This meeting is open to the pu lic but attendees are STRONGLY ENCOURAGED to attend by web access rather than in person. The meeting agenda will be posted to the Blaine County website at www. blainecounty.org by the Tuesday prior to the hearing. Please check the meeting agenda for further instructions for digital web access.

The materials associated with this hearing are available for review at Land Use and Building Services located in the Blaine County Annex at 219 First Avenue South, Suite 208 in Hailey and on the Blaine County web page at www.blainecounty.org To receive adequate consideration, written com ment in excess of one page should be forwarded to Blaine County at least 4 days prior to public hearing by mail, email to pzcounter@co blaine.id.us. or by fax to (208) 788-5576.

PUBLISH IDAHO MOUNTAIN EXPRESS MAY 6, 2020

# NOTICE OF VIRTUAL PUBLIC HEARING

NOTICE IS HEREBY GIVEN that the Sun Valley Planning & Zoning Commission will hold a virtual public hearing on Thursday, May 21st, 2020 at 9:00 AM to hear comments from the public concerning the following applications: VISIT WWW. SUNVALLEYIDAHO GOV/NOTICES
FOR INSTRUCTIONS ON HOW TO
VIRTUALLY ATTEND AND TO READ THE CITY OF SUN VALLEY VIRTUAL PUBLIC MEETING PROTOCOL.
CONTACT ASSISTANT PLANNER,
LEWIS AT 208-622-4438 EXT. #133
FOR ASSISTANCE OR FURTHER

INSTRUCTION 1. Design Review 2019-076:

- Application for design review approval of a new single-family residence at 12 Backpay Way, Applicant: Elizabeth Conklin for David & Lily Strine Location: 12 Backpay Way; Backpay Way Subdivision No 2, Lot 6
- 2. Conditional Use Permit 2020-01: Application for conditional use approval for a proposed change of use of the Elkhorn Store to the Wood River Jewish Community Center in the Commercial Core (CC) Zoning District Applicant: Marty Lyons for the Wood River Jewish Community Location: 95 Badeyana Drive; Elkhorn Springs Block Plat Block 8 Building 1A
- 3. Design Review 2020-18: Application for design review approval of a remodel to the Lodge I Apartment buildings 1, 2, 3, 4, & 6. Applicants Michael Bulls for the Lodge Apartments Owner's Association Location: SV Lodge Apartments, Sun Valley Condo
- 4. Ordinance 543: Proposed ordi nance to amend existing City Code regarding exterior lighting regulations. Applicant: City Initiated, Location: City

At the aforementioned time, all inter esled persons may virtually attend and shall be given an opportunity to comment on the matters stated above. Comments and questions prior to the public meeting should be directed to the City of Sun Valley Community Development Department, preferably emailed to cdcounter@sunvalleyidaho gov or mailed to PO Box 416, Sur Valley, ID 83353 Written comments received prior to the meeting shall be made part of the public record at the meeting. Application materials are on file with the Community Development Department and can be shared for public inspection through email by request. Dated this 1st day of May, 2020 by Maya Lewis, City of Sun Valley Assistant Planner

> PUBLISH IDAHO MOUNTAIN EXPRESS MAY 6, 13 & 20, 2020

Proof of legal notice received from Idaho Mtn Express 5/4/2020

1 DM 5/4/2020



SOUTHERN Region · 650 ADDISON AVE W STE 500 · TWIN FALLS, ID 83301-5858

Phone: (208)736-3033 • Fax: (208)736-3037 • Website: www.idwr.idaho.gov

Gary Spackman Director

May 1, 2020

UNITED STATES OF AMERICA ACTING THROUGH USDA FOREST SERVICE 370 AMERICAN AVE JEROME, ID 83338-6162

RE: Application for Permit No. 71-11002

Dear Applicant(s):

The Department of Water Resources has received your water right application. Please refer to the number referenced above in all future correspondence regarding this application.

A legal notice of the application has been prepared and is scheduled for publication in the IDAHO MOUNTAIN EXPRESS on 5/6/2020 and 5/13/2020. Protests to this application may be submitted for a period ending ten (10) days after the second publication. Any protest against this application must be filed with the Department of Water Resources, together with a protest fee of \$25.00 for each application, on or before May 26, 2020.

If the application is protested, you will be sent a copy of each protest. All protests must be resolved before the application can be considered for approval. If the protest(s) cannot be resolved voluntarily, the Department will conduct a conference and/or hearing on the matter.

If the application is not protested, the Department will process your application and notify you of any action taken on the application. If your application is approved, the Department will send you a copy of the permit.

Please contact this office if you have any questions regarding the application.

Sincerely,

Denise Maline

Administrative Assistant

c: USDA Forest Service, Ogden UT

### Maline, Denise

From:

Maline, Denise

Sent:

Friday, May 01, 2020 11:51 AM

To:

Cindy Yenter

Subject:

Comment letter for 71-11002 - Forest Service

Attachments:

Comment Letter to WD170 for 71-11002.docx; 71-11002 Forest Service.pdf

Hi Cindy,

Attached is an application for permit currently being processed within Water Districts 71 & 170. Please review the information and provide any necessary comments within 21 days. Feel free to contact our office if you have any questions regarding this application.

Thank you & have a good weekend,

Denise

Denise Maline

Administrative Assistant

Idaho Dept of Water Resources, Southern Region

650 Addison Ave W, Ste 500

Twin Falls, ID 83301

(208) 293-9908

denise.maline@idwr.idaho.gov



SOUTHERN Region • 650 ADDISON AVE W STE 500 • TWIN FALLS, ID 83301-5858 Phone: (208)736-3033 • Fax: (208)736-3037 • Website: www.idwr.idaho.gov

Gary Spackman Director

May 1, 2020

WATER DISTRICT #170 **CINDY YENTER 102 S WARPATH SALMON ID 83467** 

RE: Application for Permit No. 71-11002

## Dear Cindy:

The Idaho Department of Water Resources (IDWR) is seeking written comment and/or recommendations from you regarding the above referenced water right application. You can find a copy of the application at:

https://idwr.idaho.gov/apps/ExtSearch/WRAJSearch/WRADJSearch.aspx. Please review the application, then complete the enclosed recommendation form and return it to this office within 21 days of the date of this letter.

If the application is approved, IDWR will include appropriate standard conditions of approval for a water right located within a water district, such as regulation by the watermaster, lockable controlling works, and/or measuring devices. Any special conditions or other concerns you have related to this application should be specifically addressed in your recommendation.

IDWR can finish reviewing an unprotested application as soon as the protest period has past. Your prompt response to this request will ensure that your recommendation can be considered. If IDWR has not received your written recommendation within 21 days from the date of this letter, IDWR will presume that you do not oppose approval of the application and that you have no comments for IDWR to consider.

Sincerely.

Denise Maline

Denise Maline Administrative Assistant 1

Enclosure(s)

### Maline, Denise

From: Maline, Denise

**Sent:** Friday, May 01, 2020 11:48 AM

To: Morgan Miller (WD 71)

Cc: 'Melodie Baker'

Subject: Comment Letter for Application 71-11002 - USDA Forest Service

Attachments: 71-11002 Forest Service.pdf; Comment Letter to WD71 for 71-11002.docx

#### Good morning,

Attached is an application for permit currently being processed within your Water District. Please review the information and provide any necessary comments within 21 days. Feel free to contact our office if you have any questions regarding this application.

Thank you & have a good weekend,

#### Denise

Denise Maline
Administrative Assistant
Idaho Dept of Water Resources, Southern Region
650 Addison Ave W, Ste 500
Twin Falls, ID 83301
(208) 293-9908
denise.maline@idwr.idaho.gov



SOUTHERN Region • 650 ADDISON AVE W STE 500 • TWIN FALLS, ID 83301-5858 Phone: (208)736-3033 • Fax: (208)736-3037 • Website: www.idwr.idaho.gov

Gary Spackman Director

May 1, 2020

WATER DISTRICT 71 MORGAN V MILLER 3594 HOTSPRINGS RD CHALLIS, ID 83226

RE: Application for Permit No. 71-11002

#### Dear Watermaster:

The Idaho Department of Water Resources (IDWR) is seeking written comment and/or recommendations from you regarding the above referenced water right application. You can find a copy of the application at:

https://idwr.idaho.gov/apps/ExtSearch/WRAJSearch/WRADJSearch.aspx. Please review the application, then complete the enclosed recommendation form and return it to this office within 21 days of the date of this letter.

If the application is approved, IDWR will include appropriate standard conditions of approval for a water right located within a water district, such as regulation by the watermaster, lockable controlling works, and/or measuring devices. Any special conditions or other concerns you have related to this application should be specifically addressed in your recommendation.

IDWR can finish reviewing an unprotested application as soon as the protest period has past. Your prompt response to this request will ensure that your recommendation can be considered. If IDWR has not received your written recommendation within 21 days from the date of this letter, IDWR will presume that you do not oppose approval of the application and that you have no comments for IDWR to consider.

Sincerely,

Denise Maline

Denise Maline Administrative Assistant 1

Enclosure(s)

### Maline, Denise

From:

Maline, Denise

Sent:

Friday, May 01, 2020 8:21 AM

To:

Idaho Mountain Express

Subject:

LEGAL NOTICE

Attachments:

Idaho Mtn Express cover letter.docx; Idaho Mtn Express ad.docx

Attached please find (1) legal notice being submitted for publication on May 6<sup>th</sup> & 13<sup>th</sup>, 2020. Please let me know if there are any questions or if you are not able to run the ad on the dates requested.

Thank you in advance,

Denise @ IDWR Twin Falls

Denise Maline

Administrative Assistant Idaho Dept of Water Resources, Southern Region 650 Addison Ave W, Ste 500

Twin Falls, ID 83301

(208) 293-9908

denise.maline@idwr.idaho.gov



SOUTHERN Region • 650 ADDISON AVE W STE 500 • TWIN FALLS, ID 83301-5858 Phone: (208)736-3033 • Fax: (208)736-3037 • Website: www.idwr.idaho.gov

Gary Spackman Director

May 1, 2020

LEGAL NOTICE DEPARTMENT IDAHO MOUNTAIN EXPRESS PO BOX 1013 KETCHUM, ID 83340

RE: Application for Permit No. 71-11002

RE: Transfer No. 83946

Water Right No(s). 37-23219, 37-23220, 37-23221, 37-23222, 37-23223

Dear Legal Notice Department:

Please publish the enclosed legal notice on the dates indicated (once a week for two consecutive weekly issues). If you cannot publish the notice on the proposed dates, please contact us immediately.

An affidavit of publication must be submitted to the Department along with the publication bill. Please send the affidavit and bill to this office before May 26, 2020. Your cooperation is appreciated.

Sincerely,

Denise Maline

Denise Maline Administrative Assistant

Enclosure(s)

The following application(s) have been filed to appropriate the public waters of the State of Idaho:

71-11002

UNITED STATES OF AMERICA ACTING THROUGH

**USDA FOREST SERVICE** 

370 AMERICAN AVE

JEROME, ID 83338-6162

Point of Diversion SWNE S7 T07N R14E BLAINE County Source GROUND WATER Tributary

Use: DOMESTIC 01/01 to 12/31 0.04 CFS

Total Diversion: 0.04 CFS Date Filed: 03-06-2020 Place Of Use: DOMESTIC T07N R14E S7 SWNE

Application for permit proposes to divert 0.04 cfs from a proposed well for domestic purposes for an existing recreational summer home. Proposed point of diversion and place of use is located approximately 3.3 miles east and 18.3 miles south of the highway 21 & 75 intersection in Stanley. This application proposes the diversion and use of water from ground water tributary to the Salmon River Wild & Scenic River. The decreed minimum stream flow rights for the federal Wild & Scenic Rivers are subordinate to certain categories of water use and to specific amounts of water use established after the minimum stream flow. The water use proposed in this application will benefit from the subordination provision because it is for domestic purposes.

#### NOTICE OF PROPOSED CHANGE OF WATER RIGHT TRANSFER NO. 83946

BLAINE COUNTY RECREATION DISTRICT, 1050 FOX ACRES RD STE 107, HAILEY, ID 83333-0020 has filed Application No. 83946 for changes to the following water rights within BLAINE County(s): Right No(s). 37-23219, 37-23220, 37-23221, 37-23222, 37-23223. The purpose of the transfer is to change a portion of the above rights as follows: Application for transfer proposes to change the place of use (POU) and modify some points of diversion (POD) for two ground water and three Quigley Creek rights, with a total flow rate of 0.11 cfs. The ground water rights are currently authorized to divert from an existing well located approximately 0.9 mile east of the intersection of Bullion St. and Main St. in Hailey. The transfer proposes to add an existing well located approximately 1.2 miles east of Hailey to allow for diversion from two wells. One Quigley Creek right, which is currently diverted at a point approximately 1.2 miles east and 0.1 mile north of Hailey, will change its POD to an existing diversion located approximately 1.7 miles upstream on Quigley Creek. That right also proposes to change its irrigation storage POU from its current location on Quigley Creek, 1.2 miles east and 0.1 mile north of Hailey, to an existing reservoir 1.7 miles upstream on Quigley Creek. The transfer also proposes to change the irrigation POU for all five rights from its present location, approximately 1.6 miles east of Hailey, to a location approximately 1.2 miles east of Hailey.

Permits will be subject to all prior water rights. For additional information concerning the property locations, contact Southern Region office at (208) 736-3033; or for a full description of the rights &/or proposed transfer, please see https://research.idwr.idaho.gov. Protests may be submitted based on the criteria of Sec 42-222 and 42-203A, Idaho Code. Any protest against the approval of this application(s) must be filed with the Director, Dept. of Water Resources, Southern Region, 650 ADDISON AVE W, STE 500, TWIN FALLS, ID 83301-5858 together with a protest fee of \$25.00 for each application on or before **May 26, 2020**. The protestant must also send a copy of the protest to the applicant.

GARY SPACKMAN, Director Published on May 6<sup>th</sup> & 13<sup>th</sup>, 2020

## Skinner, Corey

From:

Richman, Michelle

Sent:

Thursday, April 30, 2020 9:29 AM

To:

Skinner, Corey

Subject:

Fwd: New Application for Permit, Basin 71, Wild & Scenic

Sent from my iPhone

Begin forwarded message:

From: "Richman, Michelle" < Michelle.Richman@idwr.idaho.gov >

Date: April 28, 2020 at 3:56:05 PM MDT

To: "Clark, Cynthia Bridge" < Cynthia.Clark@idwr.idaho.gov > Subject: New Application for Permit, Basin 71, Wild & Scenic

Hi Cynthia,

We are forwarding a new application for permit, 71-11002, for advertising. The application will be in the papers in the next couple of weeks, and the file will be scanned and available in a few days. Application for permit proposes to divert 0.04 cfs of water for domestic use for an existing recreational cabin. Proposed point of diversion and place of use is located approximately 3.3 miles east and 18.3 miles south of the Highway 21/Highway 75 intersection in Stanley, Idaho.

Please let me know if you have any questions or concerns.

Thanks!

Michelle Richman



Southern Region • 650 Addison Ave W, Suite 500 • Twin Falls, Idaho 83301-5858 Phone: (208) 736-3033 • Fax: (208) 736-3037 • Website: www.idwr.idaho.gov

GARY SPACKMAN Director

March 18, 2020

UNITED STATES OF AMERICA USDA FOREST SERVICE 370 AMERICAN AVENUE JEROME ID 83338

RE: Application to Appropriate Water in the Upper Salmon River Basin

Dear Water Right Applicant:

The Department of Water Resources' (IDWR) records show you filed an application to establish a new use of water in the upper Salmon River basin. Idaho Code § 42-203A(5) requires IDWR to determine whether each water right application satisfies all the criteria necessary for appropriating water in Idaho. One statutory criterion requires IDWR to determine the local public interest relative to the proposed water use. Idaho Code § 42-202B(3) defines the local public interest as "the interests that the people in the area directly affected by a proposed water use have in the effects of such use on the public water resource." The local public interest has many facets, including the effects of a proposed water use on aquatic habitat for fish and wildlife resources.

The upper Salmon River basin is home to stocks of chinook salmon, sockeye salmon, steelhead trout, and bull trout, all of which are listed as threatened or endangered under the Endangered Species Act (ESA). Since the early 1990s, local water users, conservation districts, and federal and state agencies have cooperated to implement conservation measures intended to protect and restore habitat for ESA-listed species in the upper Salmon River watershed. For example, at the request of local water users the Idaho Legislature directed the Idaho Water Resource Board (IWRB) to establish a minimum stream flow in the lower Lemhi River for fish passage. The minimum stream flow is maintained through a water supply bank and temporary or permanent acquisition of additional water supplies by willing buyers from willing sellers.

Pursuant to the Snake River Water Rights Agreement of 2004, Idaho has been developing a long term conservation plan for the benefit of ESA-listed species in the Lemhi River basin. Improving conditions in flow-limited river reaches and streams is a fundamental component of the Lemhi plan. In addition to IDWR, numerous state agencies, including the Office of Species Conservation, Idaho Department of Fish and Game, Idaho Department of Environmental Quality, Idaho Soil and Water Conservation Commission, and Idaho Department of Lands, have committed and continue to commit significant resources toward this objective under the following programs:

- Columbia Basin Water Transactions Program
- National Marine Fisheries Service Pacific Coastal Salmon Recovery Fund
- U. S. Fish & Wildlife Service Aquatic Species Conservation Fund
- Salmon and Clearwater River Basins Habitat Fund
- 2008 Columbia Basin Fish Accords

A myriad of habitat restoration projects are being constructed/implemented in other parts of the upper Salmon River basin. These projects have been coordinated with the local communities and water users through the Upper Salmon River Basin Watershed Program and predecessor programs, including the model watersheds. Furthermore, the Snake River Water Rights Agreement of 2004 contemplates the development of additional conservation plans for other upper Salmon River basin watersheds. Accordingly, the draft Comprehensive State Water Plan under revision by the IWRB contains policies for the Salmon River basin that focus on the protection and restoration of instream habitat for ESA-listed species through voluntary participation in conservation programs.

Because of the ESA-listed species recovery efforts in the upper Salmon River basin, IDWR must determine on a case-by-case basis whether it is in the local public interest to authorize proposed water uses that would further deplete flow-limited stream reaches.

Pursuant to Rule 40.04.c of the Water Appropriation Rules (IDAPA 37.03.08.040.04.c), the applicant has the ultimate burden of persuasion regarding the items that must be evaluated in connection with each water right application. Before proceeding further with your application, IDWR requests you submit additional information about how your proposal invokes any local public interest concerns for ESA species recovery. Within 30 days, please submit any additional information you believe IDWR may need to evaluate and determine the local public interest in the water you propose to divert and use. If IDWR has not received a response from you within 30 days, IDWR will assume you have no comment regarding the local public interest, and processing of your application will resume with the information currently on file. Processing will include public notice and the potential for formal protests by other interested parties. Applications that are not in the local public interest will be denied. If you wish to withdraw your application before it is processed, please notify IDWR in writing.

If you have any questions, please call Angie Grimm at 208-287-4951, or email her at <a href="mailto:angie.grimm@idwr.idaho.gov">angie.grimm@idwr.idaho.gov</a>. For applications in administrative basins 73-75, you may also contact IDWR's Eastern Region office in Idaho Falls at 208-525-7161. For applications in administrative basins 71 or 72, you may also contact IDWR's Southern Region office in Twin Falls at 208-736-3033.

Sincerely,

Kent L. Aasa

Water Resource Agent, Senior

Wha