WATER SUPPLY BANK LEASE CONTRACT No. 1065

This Lease Contract ("Lease") is between the Idaho Water Resource Board ("Board"), and

LESSOR: FARM DEVELOPMENT CORP

PO BOX 1201

BOISE, ID 83701-1201

RECEIVED

APR 0 9 2020

DEPARTMENT OF WATER RESOURCES

RECITALS

- 1. The Board is authorized under chapter 17, title 42, Idaho Code to operate a water supply bank and to contract with lessors to act as an intermediary in facilitating the rental of water.
- The Lessor has filed a completed application to lease water rights described below into the Water Supply Bank on forms supplied by the Idaho Department of Water Resources and received by the Department on November 13, 2019.
- 3. The Director of the Idaho Department of Water Resources has reviewed the application for compliance with the Water Supply Bank rules and has approved the Lease subject to conditions listed below.

NOW, THEREFORE, in consideration of the mutual covenants and contracts herein contained, and other good and valuable consideration, the receipt of which is hereby acknowledged, the parties hereto agree as follows:

1. **WATER RIGHTS**: The Lessor shall lease and the Board shall accept into the Bank the Applicant's water rights described as follows:

Summary of Water Rights or Portions Leased to the Bank

Water Right No.	Priority Date	Source	Diversion Rate (CFS)	Diversion Volume (AF)	Acres (AC)
2-10579	12/6/1963	SNAKE RIVER, tributary to COLUMBIA RIVER	3.31	984	246
Combined L	ease Totals		3.31	984	246

2. **COMPENSATION**: The Lessor shall accept and the Board shall pay compensation determined by the amount of water rented under the following rental rate during such times as the water is rented from the Bank over the term of this Lease.

Minimum Payment Acceptable: Current Rental Rate

- 3. **TERM OF LEASE**: The term of this lease shall be January 1, 2020 to December 31, 2024. This Lease shall bind the parties and take effect when both parties have signed it.
- 4. WATER SUPPLY BANK CONDITIONS OF ACCEPTANCE: The Lessor shall abide by all terms and conditions contained in the Water Supply Bank Conditions of Acceptance, attached hereto as "Attachment A" and incorporated herein by this reference.

WATER SUPPLY BANK LEASE CONTRACT No. 1065

- 5. CHANGE OF WATER RIGHT: This lease specifies water right elements including but not limited to: diversion rates; diversion volumes; number of acres authorized to be irrigated; places of use; points of diversion; beneficial uses; and seasons of use. During the term of this lease, if a water right is administratively changed due to a water right split and renumbering, this lease may be reduced by an equal amount to reflect the water right elements as legally defined under the water right. If a lease contract cannot be reduced sufficient to reflect the legal definition of a water right as amended through a water right split and/or water right transfer, the Board may release the water right from the Water Supply Bank.
- 6. ASSIGNMENT OF CONTRACT: This lease is between the Board and the Lessor, who is the recognized owner or designated representative of the recognized owners of water rights described herein. Should ownership of any part of a water right herein described change during the term of this lease, either through a water right split, a water right transfer, sale of property to which the water right is appurtenant, or through any other recognized water right reassignment, the lease benefits and obligations to the conditions of acceptance for any such water rights will be assigned to the new owners.
- 7. **DUPLICATE ORIGINAL**: This Lease is executed in duplicate. Each of the documents with an original signature of each party shall be an original.

WATER SUPPLY BANK LEASE CONTRACT No. 1065

IN WITNESS WHEREOF, the parties have executed this Contract on the date following their respective signatures.

LECCOR.	
LESSOR:	FARM DEVELOPMENT CORP
	PO BOX 1201
	BOISE, ID 83701-1201
ву ДИ	en Noble
Title Prace	pipest
Date	31 2000

IDAHO WATER RESOURCE BOARD

322 East Front Street P.O. Box 83720 Boise, ID 83720-0098

Brian Patton, Acting Administrator Idaho Water Resource Board

Lease approved by IDWR

Date 5 21 7020

Date 5 21 7020

WATER SUPPLY BANK LEASE CONTRACT No. 1065

ATTACHMENT A WATER SUPPLY BANK CONDITIONS OF ACCEPTANCE

The water rights or portions thereof leased to the bank are described as follows:

Source and Location of Point(s) of Diversion for Water Right No(s): 2-10579

SNAKE RIVER L 4NWSW Sec. 34 Twp 05S Rge 09E ELMORE County

		Seas	on of	Use	Diversion	Volumo	
Water Right	Beneficial Use	From		То	Rate (CFS)	Volume (AF)	
2-10579	IRRIGATION	03/15	to	11/15	3.31 cfs	984 AF	
	=======================================			Totals:	3.31 cfs	984 AF	

PLACES OF USE TO BE IDLED UNDER THIS LEASE: IRRIGATION

Twp	Png	Dna	Soo		N	E			N/	Ν			SI	Ν			S	E		Totals
TWP	Rng	Sec	NE	NW	SW	SE	NE	NW	SW	SE	NE	NW	SW	SE	NE	NW	SW	SE	Totals	
07S	09E	11				0.5									40			37	77.5	
07S	09E	12							0.7	0.7	40	39	39	40		0.5	8.6		168.5	

Total Acres: 246.0

ADDITIONAL CONDITIONS OF ACCEPTANCE

- 1. The water rights referenced above will be rented from the bank at the current rental rate.
- 2. There is no rental payment to the lessor of the water right if the right or a part thereof is not rented from the bank.
- 3. While a right is in the bank, the lessor may <u>not</u> use the right without approval of the Department even if the right is not rented from the bank. Any violation of the terms of this lease may result in enforcement procedures pursuant to Idaho Code § 42-351 for illegal diversion and use of water and may include civil penalties pursuant to Idaho Code § 42-1701B.
- 4. A right accepted into the bank stays in the bank until the Board releases it, or the lease term expires. A right may be released from the bank upon request, provided the Board approves the release. Unless approved by the Department, leased rights may not be immediately available for release.
- 5. While a water right is in the bank, forfeiture provisions are stayed pursuant to Idaho Code § 42-223(5).
- 6. Rental of water under this right is subject to the limitations and conditions of approval of the water right.
- 7. Failure of the right holder to comply with the conditions of acceptance is cause for the Director to rescind acceptance of the lease.
- 8. Acceptance of a right into the bank does not, in itself, confirm the validity of the right or any elements of the water right, or improve the status of the right including the notion of resumption of use. It does not preclude the opportunity for review of the validity of this water right in any other Department application process.

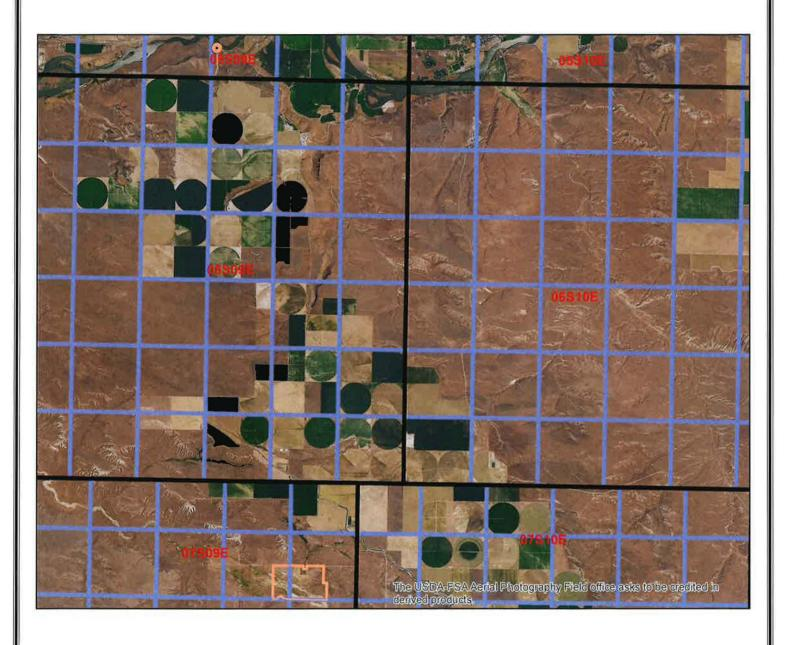
WATER SUPPLY BANK LEASE CONTRACT No. 1065


- 9. In accordance with Idaho Code § 42-248 and § 42-1409(6), all owners of water rights are required to notify the Department of any changes in mailing address or change in ownership of all or part of a water right. Notice must be provided within 120 days of the change.
- 10. If a water right leased into the Water Supply Bank is sold or conveyed during the lease term, and if the leased right was rented, the rental proceeds will be disbursed in the following manner regardless of any arrangements between the buyer(s) and seller(s) to the contrary:
 - a. Rental payments will go to the lessor(s) of record at the beginning of the rental season, even if the Department processes a Notice of Change in Water Right Ownership during the rental season.
 - b. New lessor(s) of record will receive payment for any subsequent rental seasons.
- 11. The water right(s) is leased to the bank subject to all prior water rights and shall be administered in accordance with Idaho law and applicable rules of the Department of Water Resources.
- 12. Place of use is within the service area of Grindstone Butte Mutual Canal Company as provided for under Idaho law. The place of use is generally located within T6S, R9E; T6S, R10E; T7S, R9E; and T7S, R10E, B.M.
- 13. The boundary encompassing the place of use for this water right is described with a digital boundary as defined by I.C. Section 42-202B(2) and authorized pursuant to I.C. Section 42-1411(2)(h). The data comprising the digital boundary are incorporated herein by reference and are stored on a CD-ROM disk issued in duplicate originals on file with the SRBA District Court and the Idaho Department of Water Resources. A map depicting the place of use is attached hereto to illustrate the place of use described by the digital boundary.
- 14. Use of water under this right may be regulated by a watermaster with responsibility for the distribution of water among appropriators within a water district. At the time of this approval, this water right is within State Water District No. 02.
- 15. The unleased portions of this right are limited to 15.98 cfs and 4,744 af for the irrigation of 1,186 acres
- 16. This right when combined with all other rights shall provide no more than 0.02 cfs per acre nor more than 4.0 afa per acre at the field headgate for irrigation of the lands above.
- 17. Pursuant to Idaho Code § 42-1412(6), this water right is subject to such general provisions necessary for the definition of the rights or for the efficient administration of water rights as determined by the Snake River Basin Adjudication court in the final unified decree entered 08/26/2014.

Idaho Water Resource Board Water Supply Bank Lease Contract No. 1065

2-10579 Effective until December 31, 2024

This map depicts the **place of use to be idled** pursuant to the lease contract and is attached to the contract solely for illustrative purposes.





Designated Applicant

STATE OF IDAHO WATER RESOURCE BOARD

NOV 2 7 2019

DEPARTMENT OF WATER RESOURCES

APPLICATION TO SELL OR LEASE A WATER RIGHT TO THE WATER SUPPLY BANK

Water Right No.

Corporation

Farm Development Corporation

	,,,,,,,,,,,,,,,,,,,,,,,,,,,,,,,,,,,,,,,	(Select	one owner – see item 1A on the application) (One water right per application)
ls this applicat	ion bei	ng subn	nitted with a rental application as a lease/rental package? Yes \(\subseteq \text{No } \overline{\mathcal{V}}
necessary docu	mentati	on has	pared in accordance with the minimum requirement checklist below. Use this checklist to ensure all been provided. This checklist is part of the lease application and must be included with the lease do not meet the minimum requirements will not be processed and may be returned or denied.
			MIMUMUM REQUIREMENT CHECKLIST
		All ite	ems must be checked as either Attached (Yes) or Not Applicable (N/A)
		Yes	
		V	Completed Application to Sell or Lease a Water Right to the Water Supply Bank
		V	Application filing fee of \$250.00 per water right. If you are submitting more than one lease application and the water rights have an overlapping, common place of use, or a common diversion rate or volume, the total fee for all water rights is \$500.00. For places of use, multiple water rights must be used to irrigate the same lands in order to qualify for the joint filing fee. Individual filing fees are required for water rights that share a common permissible place of use but which cover separate acres within the permissible place of use.
		V	Confirmation this form has been printed single sided, per requirement of the Water Supply Bank.
Attachment	N/A	Yes	
1A	V		Signatures and contact information for <i>all owners</i> of the water right to be leased or sold on this application.
1B	V		An Internal Revenue Service (IRS) Form W-9 for the Designated Applicant.
1C	V		Notice of Change in Water Right Ownership form (accessible from www.idwr.idaho.gov).
1 D		V	Contact information for an authorized representative and documentary proof they are authorized to represent the Designated Applicant on this application. If the Designated Applicant is a business, partnership, municipality, organization or association, include documents identifying officers authorized to sign or act on behalf of the entity.
2		V	Description of a water right portion offered to the Water Supply Bank.
3		V	A map that clearly outlines the specific location where irrigated acres will be dried up, or where a beneficial use of water will be suspended. You have the option of printing a map using the map tool on IDWR's website at: www.idwr.idaho.gov .
4A	V		Written consent from irrigation district or water delivery company.
4G		V	Evidence demonstrating the water right has not been forfeited pursuant to Section 42-222(2), Idaho Code.
Department U	se Only		220
Fee Amount \$	251)	Received By: Date Received: \\\\/77//9 Receipt #C \\\\\\\\\\\\\\\\\\\\\\\\\\\\\\\\\\\
W-9 received?	Yes	No [(Route W-9 to Fiscal) Name on W-9: The Delament

1504

APPLICATION TO SELL OR LEASE A WATER RIGHT

(Continued)

1. CONTACT INFORMATION

A.	This application must be completed by a Design to the Water Supply Bank. If there are addition to represent them on this application by complete to represent them.	onal current owners, the	ose individuals must a	uthorize the D	esignated Ap	
	Designated Applicant Farm Development Co	orporation				
	Mailing Address PO Box 1201	Boise	ID	83701		
	Street Email Address john@jmarshalllaw.com	City	S Phone Number 208	tate 3-991-2701	Zip Code	
	✓ The Designated Applicant is the sole own OR☐ The Designated Applicant is representing		ing sold or leased to the	he Water Suppl		
В.	Has the Designated Applicant submitted an IR If no, complete the form and attach to this application		partment within the la	ast 2 years?	Yes 🖊	No 🗌
C.	Are all applicants on this form listed in IDWR If no, attach a Notice of Change in Water Right Ow				Yes 🗾 chment 1C).	No 🗌
D.	Is this application being completed by an auth If yes, representatives (includes employees of Designof their authority to represent the Designated Appli	gnated Applicant compan			Yes 🗾	
	Name of Representative Allen Noble	Organi	zation Farm Develor	ment Corpora	ation	
		Email A				
	Mailing Address 575 W Bannock St, Boise,	ID 83702	Phone N	umber 208-99	1-2701	
	Send all correspondence for this applicati	on to the representative	e and not to the Design	nated Applicant		
	OR Send original correspondence to the Design	gnated Applicant and c	opies to the representa	ative.		
DE	SCRIPTION OF WATER RIGHT OFFERE	D TO THE BANK				
	The full water right is being offered to the Bar					
	OR					
V	A part of the water right is being offered to the If a portion of the water right is being offered, com					

3. MAP

2.

Attach a map of the point(s) of diversion and place(s) of use proposed to be idled by this lease application. Make sure the idled place of use is outlined and annotated with legal land descriptions (Township, Range, Section and Quarter-Quarters) or with GPS coordinates. For irrigation purposes, mark the number of acres you desire to idle. If the water right proposed for lease is located within a permissible place of use (PPU) and portions of the PPU will continue to receive water from non-leased water rights, clearly outline on a map the acres within the PPU that will continue to be irrigated, as well as acres that will be idled during the lease term. Label the map **Attachment 3**.

APPLICATION TO SELL OR LEASE A WATER RIGHT

(Continued)

4. GENERAL INFORMATION

A.	Is the diversion works or system owned or managed by an irrigation district or water delivery company? Yes No 🗸 If yes, provide written consent from the company, corporation or irrigation district authorizing the proposed sale or lease (Attachment 4A).
	If your water right is delivered through a canal, lateral or ditch operated by a canal company, irrigation district, or similar delivery entity, your lease request must include written consent from the company, district, or similar entity for your removal of water from its system pursuant to <u>Section 42-108, Idaho Code</u> and <u>IDAPA WSB Rule 37.02.03.25.02e</u> .
B.	Please provide a description of the current water diversion and delivery system.
	Pumps at river, penstocks and an open canal that feeds mainlines.
C.	Describe any other water rights used for the same purpose at the same place of use as the water right being offered to the Bank. None
D.	Are any of the water rights identified in Section 4C stacked with the water right proposed for lease? Yes No \(\sqrt{S}\) Stacked water rights are used together to achieve a common beneficial use, such as irrigation of the same lands. Stacked water rights cannot be separated and must be jointly leased to the Water Supply Bank. Stacked water rights qualify for the multiple fee payment of \$500.
E.	Will the present place of use continue to receive water from any other source? Yes No
	If yes, explain the relationship between the different water sources and how enlargement of the authorized use will not occur
	if this water right is leased.
F.	Identify annual volumes and/or rates of water diverted in the last 5 years to accomplish the beneficial use authorized by this water right. This right was decreed in the SRBA in 2008. Since that time the 13,432 acres authorized by the right have been irrigated or placed in the water bank. The acres identified in this application receive the proportional
	share of the water diverted under right 2-2262.
G.	Has any portion of this water right undergone a period of five or more consecutive years of non-use? Yes ☐ No ✓
	If yes, describe the circumstances and attach evidence to demonstrate how the water right has not been lost through forfeiture
	(Attachment 4G). See <u>Section 42-223, Idaho Code</u> for exceptions to forfeiture. Your application may be denied if forfeiture concerns are not addressed
Н.	Is this water right involved in any other IDWR process, such as an application for transfer or a mitigation plan?
	If yes, describe. Yes □ No ☑

APPLICATION TO SELL OR LEASE A WATER RIGHT

(Continued)

5.	SA	LE/LEASE AGREEMENT									
	A.	Is the water right, or portion thereof, offere	ed to the Idaho Water Resource Board (IWRB) for	sale or lease ?							
		If lease, specify the years when the use of	water will be suspended: 2019 to 2019 (maxi	mum lease period 5 calendar years).							
	B.	Show the minimum payment acceptable to	the seller/lessor. The minimum payment may be s	shown as the "current rental rate"							
		as established by the IWRB. Include the m Current rental rate	ethod of determining the minimum payment if oth	er than the current rental rate.							
		ssert that the information contained in this application is true to the best of my knowledge, and that I have the necessary to offer this water right for sale or lease to the Idaho Water Resource Board. esignated Applicant acknowledges the following: Payment to the Designated Applicant is contingent upon the sale or rental of the water right from the Bank. While a water right is in the Bank, the seller/lessor of the water right may not use the water right, even if the water right is not rented from the Bank.									
	The	Designated Applicant acknowledges the fo	llowing:								
		1. Payment to the Designated Applicant	is contingent upon the sale or rental of the water ri	ght from the Bank.							
			seller/lessor of the water right may not use the wa	ater right, even if the water							
		4. While a water right is in the Bank, for	feiture is stayed.								
		Acceptance of a water right into the B of the water right.	ank does not, in itself, confirm the validity of the	water right or any element							
	(Cen Wall	Allen Noble								
Sig	natu	re of Designated Applicant	Printed Name	Date							
Sig	natu	re of Authorized Representative	Printed Name	Date							

Mail to:

Idaho Department of Water Resources P.O. Box 83720 Boise, ID 83720-0098

Complete Attachment 2 if only a portion of the water right is offered to the Bank.


ATTACHMENT 2


DESCRIPTION OF A WATER RIGHT PORTION OFFERED TO THE WATER SUPPLY BANK


1.	2-10579	t Number	_	Nature of U			sed Rate (cfs)	Leased Volume (af) 4,700	Leased Acres (ac) 1,175	
			Tota	l Amounts:		-	15.82	4,700	1,175	
	Source of water Point(s) of diversic			Snake Rive	er	tribi	utary to	Columbia River		
•	Twp	Rge	Sec	Lot	1/4	1/4	1/4	Count	y	
	58	9E	34	4		NW	sw	Elmor		
									- 1	

Twn	Rng	Sec	Tract	Acres	Tract	Acres	Tract	Acres	Tract	Acres	s <u>Totals</u>	
06S	09E	22	NENE		SENE						0	
			NESE		SESE						0	
		23	SENE								0	
			NENW	8	NWNW	8	SWNW	3	SENW	8	27	Map I
			NESW		SESW						0	
			NESE		NWSE		SWSE		SESE		0	
		24	SWNW								0	
			NESW	37	NWSW	8	SWSW	5	SESW	8	58	
		25	NENE		NWNE	8	SWNE	8	SENE	8	24	
			NENW	8	NWNW	8	SWNW	8	SENW	8	32	
			NESW	8	NWSW	8	SWSW	8	SESW	8	32	
			NESE		NWSE		SWSE		SESE		0	Мар 2
		26	NENE		NWNE		SWNE		SENE		0	
			NENW		SWNW		SENW				0	
			NESW		NWSW		SWSW		SESW		0	
			NESE		SESE						0	
		27	SENE	8							8	1
			SWSW		SESW	8					16	
			NESE		SWSE		SESE				0	
		28	SWSW		SESW		0.20%				0	
			SWSE		SESE						0	Мар 3
		33	NENE		NWNE						0	,
1		55	NENW		NWNW						0).
		34	NENE		NWNE		SWNE		SENE		0	
		54	NENW		NWNW		SWNW		SENW		0	
			NESE	13	1411141		3 111111		DISTANT		13	li .
		35	NENE	8	NWNE	8	SWNE	8	SENE	8	32	1
		55	NENW	o	NWNW	O	SWNW	O.	SENW	Ü	0	
			NWSW	18	SWSW	7	2 MIAM		SISINW		25	
			SWSE	8		8					16	Map 2
		26	NENE		SESE	8	CMME	0	SENE	0	32	Wap 2
		50		8	NWNE	0	SWNE	8				
			NENW		NWNW		SWNW		SENW		0	
			NESW		NWSW		SWSW		SESW		0	
-	LOF	20	NESE	0	NWSE		SWSE		SESE		0	-
	10E	30	SWNW	8	SENW	6	0		aa		14	
			NESW		NWSW	8	SWSW	8	SESW		16	Map 4
			SWSE		SESE						0	
			NENE	8	NWNE		SWNE		SENE	8	16	-
			SESE	38							38	
		11	SWNE	39	SENE	38					77	
			NESW	40	SWSW	30	SESW	32			102	
		· · · · · · ·	NESE		NWSE	40	SWSE	37	SESE		77	
		12	NESW		NWSW		SWSW		SESW		0	Solosobal Map
		0457	SWSE	18		200	1270-227-11 D	Men	50000	5000	18	
		13	NENE	40	NWNE	40	SWNE	40	SENE	40	160	
			NENW	40	SENW	33					73	1
			NESE	36	NWSE	33					69	
-			NWNW	40							40	
			NENE	40							40	
		18	SWNW	40							40	Solosobal Map
			NESW	40	NWSW	40					80 Total: 1175	J

Total: 1175









SOLOSABOL MAP



State of Idaho DEPARTMENT OF WATER RESOURCES

322 E Front Street, Suite 648 • PO Box 83720 • Boise ID 83720-0098

Phone: (208) 287-4800 • Fax: (208) 287-6700

Website: idwr.idaho.gov • Email: idwrinfo@idwr.idaho.gov

BRAD LITTLE Governor

GARY SPACKMAN Director

May 26, 2020

FARM DEVELOPMENT CORP PO BOX 1201 BOISE ID 83701-1201

RE: WATER SUPPLY BANK LEASE CONTRACT 1065 & 1086

FOR WATER RIGHTS 2-10579

Dear Lessor:

Water rights 2-10579 was leased into the Water Supply Bank (Bank) as of January 1, 2019, (Contract 1086) and January 1, 2020 (Contract 1065) in accordance with the enclosed executed lease contract. Your water rights, as described on the lease contract, are considered leased into the Bank and should remain unused until they are formally released from the Bank. More information and further restrictions placed on your water rights while leased can be found in conditions of acceptance of the lease contract. Read the conditions of acceptance carefully.

The rights will automatically be released from the Bank on **December 31**, **2024**, unless the rights are released earlier by the Water Resource Board (Board). On behalf of the Board, the Department of Water Resources (Department) can evaluate an early release of the lease contract upon your request. To release the water rights from the Bank prior to the release date, submit a written request on the Request to Release a Water Right from the Bank form. This form is available on our public website at www.idwr.idaho.gov. Please note your water rights may not be available for immediate release if they have been rented or are being considered for a future rental. Furthermore, it is at the discretion of the Department whether or not a water right can be released early from a lease contract.

If you have questions regarding this matter, please contact this office at bank@idwr.idaho.gov or 208-287-4800.

Sincerely,

Water Supply Bank

Enclosure: Executed Lease Contract

c: IDWR- Western Region Water District No. 02

John Marshall- John Marshall Law PLLC



State of Id-ho DEPARTMENT OF WATER RESOURCES

322 E Front Street, Suite 648 • PO Box 83720 • Boise ID 83720-0098

Phone: (208) 287-4800 • Fax: (208) 287-6700

Website: idwr.idaho.gov • Email: idwrinfo@idwr.idaho.gov

BRAD LITTLE Governor GARY SPACKMAN Director

March 23, 2020

FARM DEVELOPMENT CORP PO BOX 1201 BOISE, ID 83701-1201

RE: APPLICATION TO LEASE WATER RIGHT 2-10579 TO THE WATER SUPPLY BANK CONTRACTS 1065 AND 1086

****TIME SENSITIVE RESPONSE REQUIRED***

Dear Applicant:

The Department of Water Resources has completed its review of your application to lease the above-mentioned water right to the Water Supply Bank. I have enclosed two original Water Supply Bank Lease Contracts for your review and signature. Please sign and return ALL Lease Contracts within 14 days. Upon signature and return of the contracts, the Department will also sign the original contracts and return an executed copy to you. The Lease Contract is not considered final until you and the Department have both signed.

The right will automatically be released from the Bank on **December 31, 2024,** unless the right is released earlier by the Board, or upon your request. To release the right from the Bank prior to the release date, submit a written request on the <u>Request to Release a Water Right from the Bank form.</u> To propose a new lease period, submit a new <u>Application to Sell or Lease a Water Right to the Water Supply Bank form along with applicable fees to the Department. These forms are available from any IDWR office or from our public website at http://www.idwr.idaho.gov. Please note your right may not be available for immediate release if it has been rented.</u>

Please review the conditions of acceptance listed on the Lease Contract, including #3 which says: "While a right is in the bank, **the lessor may <u>not</u> use the right** without approval of the department even if the right is not rented from the bank. Any violation of the terms of this lease may result in enforcement procedures pursuant to Idaho Code § 42-351 for illegal diversion and use of water and may include civil penalties pursuant to Idaho Code § 42-1701B."

If you have questions regarding this matter, please contact this office at bank@idwr.idaho.gov or 208-287-4800.

Sincerely,

Water Supply Bank

Enclosures:

Proposed Lease Contracts

Ophill

Receipt # C108026, C107928

Memorandum

To: Water Right 2-10579

From: Justin Ferguson

Date: December 26, 2019

Re: Water Supply Bank Lease Application 1484 & 1504

Purpose/Narrative: Two applications to lease portions of water right 2-10579 to the Water Supply Bank were received November 8th and 27th, 2019. The parent right, 2-2262 was decreed through the SRBA to Grindstone Butte Canal Company in 2008 and portions offered to the Bank beginning in 2012 through the end of the current contract in 2018.

Since the right is being offered again for lease without a span of time between contracts there is a reasonable defense against forfeiture. Should the right not continue to be offered at the expiration of this contract a review of the use prior to the initial lease in 2012 may be warranted to determine how many, if any, years elapsed without the right being put to beneficial use. While being leased to the Bank does toll the forfeiture period, it does not reset it to another five years. Review of the initial review memo for this right for the 2015 lease application indicates that there was evidence of irrigation but does not outline the extent or duration.

It is of note that, in this case, the water right is not appurtenant to the land that the place of use covers. Developed from Desert Land Entries converted for irrigation use, the water right application was initially submitted by the Sailor Creek Water Company in 1963 which was then re-assigned to the Grindstone Butte Canal Co in 1973. The water right was then developed under Grindstone Butte's ownership until the recent ownership split and transfer to Farm Development Corporation. Since the right had been developed under the Desert Land Entry program the land was never owned by Sailor Creek or Grindstone, rather it was held by the individuals to which the acres were transferred to from the BLM.

At the time of this review it appears that Global Ag II is the current owner of the acreage and has no claim to the water right itself. Through the approval process of this and any future leases IDWR may need affirmation from Farm Development Corp that, should Global Ag intend to use water on these acres, they will need to use a different water right.

Authority to File: The application was submitted on behalf of Farm Development Corp by John Marshall of John Marshall Law. The applications were signed on behalf of Farm Development Corp by Mr. Allen Noble, review of the Idaho Secretary of State information indicates Mr. Noble is an authorized agent. No concerns of applicant's authority to file.

Water Right Validity/Forfeiture Evaluation: The parent right was decreed in 2009 and placed into the Bank in 2012. Review of satellite imagery does indicate that there may have been some irrigation at this place of use but the extent is not clear. While a review of the imagery could not confirm validity, the right remains valid as there has not been a full five year period of non-use elapsed.

Injury Evaluation: No injury is apparent as the acres are intended to be idled under the lease contract.

Enlargement of Use: No concerns about enlargement. Affirmation may be required such that Global Ag, the current land owner, will have to use water under a different water right should they wish to irrigate.

Further, if the right is requested for rent, the decreed rate per acre and volume per acre ratios will need to be maintained in the amount allocated to rent such that enlargement does not occur as the ratio of the amounts offered for lease to the Bank feature a different ratio that the decree.

Local Public Interest: Staff are unaware of any local public interests that are averse to the lease.

Beneficial Use/Conservation of Water Resources: The lease appears consistent with the conservation of water resources in Idaho.

Department/Watermaster Comments: Watermaster and IDWR Western Region comments were requested and as of the date of this memo no response has been received.

Water Supply Bank Evaluation: Based on the information presented by the applicant, staff recommend the application be approved.

John Marshall Law PLLC

575 W Bannock, Suite B Boise, ID 83702 phone 208-991-2701 fax 208-906-8043 john@jmarshalllaw.com

November 27, 2019

Remington Buyer Idaho Department of Water Resources 322 East Front Street P.O. Box 83720 Boise, ID 83720-0098

NOV 2 7 2019

RECEIVED

DEPARTMENT OF WATER RESOURCES

Re: 2-2262 Water Bank Applications

Dear Mr. Buyer,

On behalf of Farm Development Corporation, I enclose an executed Water Bank Lease Application for water right 2-10579 along with a check for \$250.00 to cover the required fee. This application was delayed because of difficulty assessing the acreage that would not be irrigated this season due to a purchase transaction and then uncertainty over the allocation of the parent water right. Now that all of this is sorted out, we request processing of the attached application.

Sincerely.

John M. Marshall

John Marshall Law PLLC

575 W Bannock, Suite B Boise, ID 83702 phone 208-991-2701 fax 208-906-8043 john@jmarshalllaw.com

November 27, 2019

Remington Buyer Idaho Department of Water Resources 322 East Front Street P.O. Box 83720 Boise, ID 83720-0098

Re: 2-2262 Water Bank Applications

Dear Mr. Buyer,

NOV 2 7 2019
DEPARTMENT OF WATER RESOURCES

On behalf of Farm Development Corporation, I enclose an executed Water Bank Lease Application for water right 2-10579 along with a check for \$250.00 to cover the required fee. This application was delayed because of difficulty assessing the acreage that would not be irrigated this season due to a purchase transaction and then uncertainty over the allocation of the parent water right. Now that all of this is sorted out, we request processing of the attached application.

Sincerely.

John M. Marshall