BEFORE THE DEPARTMENT OF WATER RESOURCES OF THE STATE OF IDAHO

IN THE MATTER OF APPLICATION)	ORDER AUTHORIZING
FOR TEMPORARY CHANGE OF A)	TEMPORARY CHANGE
WATER RIGHT NOS. <u>34-28G & 34-191</u>)	
	TC-34-167
	·

WHEREAS, a drought emergency has been declared for Custer County to allow administrative actions to lessen the severe impacts of the drought conditions in the county; and

WHEREAS, section 42-222A, Idaho Code, provides that upon declaration of a drought emergency, the director of the Department of Water Resources ("Department") is authorized to allow temporary changes in the point of diversion, the place of use, and the purposes of use for valid existing water rights or temporary exchanges of water authorized under water rights when the director determines that such changes can be accomplished in accordance with the provisions of section 42-222A, Idaho Code; and

WHEREAS, on May 13, 2020, Loy Pehrson submitted the attached temporary change application TC-34-167 to the Department; and

WHEREAS, the Department has reviewed the application and has determined the application can be approved with certain conditions;

ORDER

IT IS HEREBY ORDERED that the application is APPROVED subject to the following conditions:

- 1. Diversion and use of the changed portions of rights 34-28G and 34-191 is authorized only at the point of diversion and place of use described on the application.
- 2. This temporary change approval does not authorize construction of a new well as a point of diversion.
- 3. The applicant assumes all risk of curtailment or mitigation should the diversion and use of water under the temporary change approval cause injury to other water rights, constitute an enlargement in use of the original right, be inconsistent with the conservation of water resources within the state of Idaho, or not be in the local public interest.
- 4. This temporary change approval may only be used to provide a replacement water supply to lands or other uses that normally have a full water supply, except for the drought conditions. This temporary change approval may not be used to provide water for new development or to allow expansion of the use of water under existing water rights.

ORDER - Pg 1 of 2

ORDER AUTHORIZING TEMPORARY CHANGE

TC-34-167


- 5. Right 34-28G is limited to the irrigation of 40 acres within the authorized place of use in a single irrigation season. Right 34-191 is limited to the irrigation of 12 acres within the authorized places of use in a single irrigation season. Rights 34-28G, 34-131B, 34-132B, 34-191, 34-12378 and 34-13829 when combined shall not exceed a total diversion rate of 5.98 cfs and the irrigation of 252 acres.
- 6. This temporary approval does not authorize the use of diversion works or a delivery system owned by or managed by a corporation or an irrigation district without the written consent of such corporation or irrigation district.
- 7. The applicants agree to hold the director and the state of Idaho harmless from all liability on account of the diversion and use of water under this temporary change approval.
- 8. This temporary change does not grant any right-of-way or easement to use the diversion works or conveyance works of another person or entity.
- 9. The Watermaster of Water District No. 34 is authorized to administer the temporary change approval.
- 11. This temporary change approval expires on October 15, 2020 unless rescinded or extended by the director. Thereafter, the water right shall revert to the point of diversion, place of use, and nature of use existing prior to the temporary change approval.

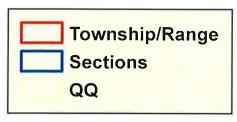
DATED this 26th day of May, 2020.


James Cefalo

Eastern Regional Manager

Temporary Change TC-34-167 (Pehrson) Authorized Place of Use for Changed Rights









STATE OF IDAHO DEPARTMENT OF WATER RESOURCES

TC-34-167



TEMPORARY CHANGE APPLICATION

(To change point of diversion, place of use, or purpose of use of a water right upon declaration of a drought emergency in accordance with Section 42-222A, Idaho Code.)

Nan	Name of Applicant Loy Pehrson (and Byron Pehrson, Lana Pehrson, Terri Pehrson) Phone 208-588-3380																		
Mail	ailing Address 4624 W 3700 N, Moore, ID 83255											Email							
A. F	URPO	SE OF	TRAN	SFER															
1	. 🔀 CI			f divers			Add di Other	ivers	ion po	oint(s)		⊠ CI	hange	place	of use	•			
2	. Desc	ribe the	e propo	osed ch	nange(s) and	expla	in th	e reas	on(s)	they a	re nee	eded.						
	Move	rights	from t	he 3-in-	-1 Ditcl	n to th	e Low	er B	urnett	Ditch 1	to min	imize	the sh	rink ch	narged	to the	ese rigi	nts. W	e are
	the o	nly righ	its left	in the 3	8-in-1 E	itch a	nd bea	ar all	the d	itch los	sses.								
	-																		
B. D	ESCRI	PTION	OF R	IGHT(S	S) OR I	PORT	ION T	HER	EOF,	AFTE	R THE	REQ	UEST	ED C	HANG	E			
1	Rig	ht Nun	<u>ıber</u>		<u>Pric</u>	rity			mount		Nat	ure of	Use			<u>Peri</u>	od of l	<u>Jse</u>	
	34-28	iG		8/3	1/1884	L			fs/ac-ft) O cfs		rrigati	on			5/1		_ to 10	/15	
	34-19				0/1897			-	3 cfs								_		
						0.00 cis imgation									to 10/15				
2.	Total a	mount	of wat	er bein	g trans	sferre	—— 1 0.												
																		-	
	Point(s																		
Twp	Rge	Sec	Govt	1 1/4	1/4	1/4		С	ounty		T		Soul	rce		Ĭ		al nam	
6N	25E	24	Lot	1	NW	NE	Custer Big Lost River							Lower Burnett Ditch					
	201	24		-	1400	INL	Cusi				Big	LUST	rivei			10	werbu	inett	JILCH
							 				1					+			
											1					1			
											_								
5.	Lands	irrigate	a or p																-
Twp	Rge	Sec	NE I	NE NW		SE	NE I	NW ¼		SE	SW 1/4 NE NW SW S		l er	NE		SE ¼		Acre Totals	
6N	26E	19	NE	1444	_	22	INE I	100	344	SE	NE	INV	SVV	3E	22	NVV	244	SE	44
						_	_												

STATE OF IDAHO DEPARTMENT OF WATER RESOURCES

RECEIVED MAY 13 2020

Department of Water Resources Eastern Region

TC-34-167

TEMPORARY CHANGE APPLICATION

(To change point of diversion, place of use, or purpose of use of a water right upon declaration of a drought emergency in accordance with Section 42-222A, Idaho Code.)

	10 01 7 4	plicali	LOY	enrsor	i (anu i	Бугоп	reniso	II, Lalia i	CHISO	n, rer	ri Peh	rson)		Phone	200-	088-33	880	
Mail	Mailing Address 4624 W 3700 N Moore, ID 83255											Email pehrsonlk@aol.com						
A. F	URPO	SE OF	TRAN	SFER														
1	. ⊠ Cł		point o				Add div	ersion po	oint(s)		☐ Cł	nange	place	of use	9			
2	. Desc	ribe th	e propo	sed cl	nange(s	s) and	explain	the reas	on(s)	hey a	re nee	ded						
	Move	rights	from tl	ne 3-in	-1 Ditcl	h to th	e Burne	tt Ditch a	nd Pe	hrson	Ditch	to min	imize	the sh	ırink cl	narged	to the	ese
	rights	. We	are the	only ri	ghts le	ft in th	e 3-in-1	Ditch ar	ıd beaı	all of	the di	tch los	sses.					
B. C	ESCRI	PTION	OF R	IGHT(S) OR I	PORT	ION TH	EREOF,	AFTE	R THE	E REQ	UEST	ED C	HANG	E			
1	Rig	<u>ht Ņun</u>	<u>nber</u>		<u>Pric</u>	ority		Amount (cfs/ac-ft)		<u>Nat</u>	ture of	Use			<u>Peri</u>	od of L	<u>Jse</u>	
	34-28	iG		8/3	31/1884	ļ		0.80	1	rrigati	on			5/1		to 10/15		
	34-131B 6/1/1888).50	rrigation				5/1		to 10	10/15				
34-132B			5/1	0/1897	7	1	1.60 lı			Irrigation			5/1 t		to 10	to 10/15		
	34-191			5/1	0/1897	,	0	0.24 I			Irrigation			5/1 to 10/15		/15		
2	T-4-1 -																	
	i otai a	amouni	of wat	er beir	ng trans	sferre	3 <u>.</u> 14	cul	oic fee	t per s	second	and/d	or		acı	re-feet	per a	nnum,
	Source				_	sferrec	3.14	cul			second to Sir				ac			
3.		e of wa	ter <u>Big</u>	Lost F	_	sferred	3.14	cul										
3.	Source	e of wa	ter <u>Big</u>	Lost F	_	sferred 1/4	3.14	County								Loca		e or
3. 4.	Source Point(s	e of was) of di	ter <u>Big</u> version Govt	Lost F	River		3.14 Custer	County		butary		Soui				Loca	al nam I numb	e or Der
3. 4. Twp 06N	Source Point(s	e of was) of di	ter <u>Big</u> version Govt	Lost F	River	1/4		County		butary	to <u>Sir</u>	Soui			Lov	Loca tag	al nam I numb	e or Der
3. 4. Twp	Source Point(s Rge 25E	s) of div	ter <u>Big</u> version Govt	Lost F	% NW	1/4 NE	Custer	County		butary	to <u>Sir</u> Lost R	Soui			Lov	Loca tag ver Bu	al nam I numb	e or Der
3. 4. Twp 06N	Source Point(s Rge 25E	s) of div	ter <u>Big</u> version Govt	Lost F	% NW	1/4 NE	Custer	County		butary	to <u>Sir</u> Lost R	Soui			Lov	Loca tag ver Bu	al nam I numb	e or Der
3. 4. Twp 06N 06N	Source Point(s Rge 25E	se of was of division of divis	version Govt Lot	Lost F	% NW NW	1/4 NE	Custer	County		butary	to <u>Sir</u> Lost R	Soui			Lov	Loca tag ver Bu	al nam I numb	e or Der
3. 4. Twp 06N 06N	Rge 25E 25E	se of was of directions of dir	version Govt Lot	Lost F	% NW NW use:	¼ NE NE	Custer	County	tri	Big	Lost R Lost R	Sour River River	rce		Lov Per	Loca tag ver Bu nrson [al nam I numb rnett D	e or Der
3. 4. Twp 06N 06N	Point(s Rge 25E 25E	se of was of division of divis	version Govt Lot	Lost F	% NW NW use:	¼ NE NE	Custer	County	tri	butary	Lost R Lost R	Soui Soui tiver	rce		Lov Per	Loca tag ver Bu	al nam I numb rnett D	e or per Ditch
3. 4. Twp 06N 06N	Rge 25E 25E	se of was of directions of dir	version Govt Lot	Lost F	% NW NW use:	¼ NE NE	Custer	County	tri	Big	Lost R Lost R	Sour River River	rce		Lov Per	Loca tag ver Bu nrson [al nam I numb rnett D	e or per Ditch
3. 4. Twp 06N 06N	Rge 25E 25E	se of was of directions of dir	version Govt Lot	Lost F	% NW NW use:	¼ NE NE	Custer	County	tri	Big	Lost R Lost R	Sour River River	rce		Lov Per	Loca tag ver Bu nrson [al nam I numb rnett D	e or per Ditch
3. 4. Twp 06N 06N	Rge 25E 25E	se of was of directions of dir	version Govt Lot	Lost F	% NW NW use:	¼ NE NE	Custer	County	tri	Big	Lost R Lost R	Sour River River	rce		Lov Per	Loca tag ver Bu nrson [al nam I numb rnett D	e or per Ditch

a. Who owns the water right to be changed? Lov and Byron Pehrson b. Describe the arrangement allowing use of the right. NA We've already obtained approval for this change from the irrigation district. c. Describe the affect on the land now irrigated if the change is approved pursuant to this application: Nechange in place of use. PLACE OF USE WILL CONTINUE TO BE INRIGHTED WITH RIGHTS 34-12378 AND 34-13324. d. Has the water right sought to be transferred been used this year? Yes No If yes, explain. e. Absent the changes, how would the right be used for the remainder of the year? Rights used on the same place of use through the original points of diversion. f. Describe other water rights used for the same purpose Ground water rights 34-12378, 34-13829 g. Remarks: I hereby assume all risk in accordance with Section 42-222A, Idaho Code, and assert that no one will be injured by such change and that the change does not constitute an enlargement in use of the original right. The information contained in this application is true to the best of my knowledge. I understand that any willful misrepresentations made in this application may result in voiding its approval. Signature of Applicant Date FOR DEPARTMENT USE ONLY Received by Application of Application Security that I have examined Temporary Change Application No. ACTION OF THE DIRECTOR, DEPARTMENT OF WATER RESOURCES This is to certify that I have examined Temporary Change Application No. and said application is hereby	6. Gene	ral Information:
the irrigation district. c. Describe the affect on the land now irrigated if the change is approved pursuant to this application: Nechange in place of use. PLACE OF USE WILL CONTINUE TO BE IRRIGATED WITH RIGHTS 34-12378 AND 34-13829 d. Has the water right sought to be transferred been used this year? Yes No If yes, explain. e. Absent the changes, how would the right be used for the remainder of the year? Rights used on the same place of use through the original points of diversion. f. Describe other water rights used for the same purpose Ground water rights 34-12378, 34-13829 g. Remarks: 1 hereby assume all risk in accordance with Section 42-222A, Idaho Code, and assert that no one will be injured by such change and that the change does not constitute an enlargement in use of the original right. The information contained in this application has projection is frue to the best of my knowledge. I understand that any willful misrepresentations made in this application may result in voiding its approval. Signature of Applicant Date FOR DEPARTMENT USE ONLY Received by Applicant ACTION OF THE DIRECTOR, DEPARTMENT OF WATER RESOURCES This is to certify that I have examined Temporary Change Application No	a. W	ho owns the water right to be changed? Loy and Byron Pehrson
C. Describe the affect on the land now irrigated if the change is approved pursuant to this application: No change in place of use. PLACE OF USE WILL CONTINUE TO BE IRRIGATED WITH RIGHTS 34-12378 AND 34-13829 d. Has the water right sought to be transferred been used this year? Yes No If yes, explain. e. Absent the changes, how would the right be used for the remainder of the year? Rights used on the same place of use through the original points of diversion. f. Describe other water rights used for the same purpose Ground water rights 34-12378, 34-13829 g. Remarks: I hereby assume all risk in accordance with Section 42-222A, Idaho Code, and assert that no one will be injured by such change and that the change does not constitute an enlargement in use of the original right. The information contained in this application is true to the best of my knowledge. I understand that any willful misrepresentations made in this application may result in voiding its approval. Signature of Applicant Date FOR DEPARTMENT USE ONLY Received by Application Date Watermaster recommendation ACTION OF THE DIRECTOR, DEPARTMENT OF WATER RESOURCES This is to certify that I have examined Temporary Change Application No, and said application is hereby subject to the following limitations and conditions: See Attacked OF ACC AND MAP	b. De	escribe the arrangement allowing use of the right. N/A We've already obtained approval for this change from
No change in place of use. PLACE OF USE WILL CONTINUE TO BE IRRI GATED WITH RIGHTS 34-12378 AND 34-13829 d. Has the water right sought to be transferred been used this year? Yes No If yes, explain	the	e irrigation district.
Absent the changes, how would the right be used for the remainder of the year? Rights used on the same place of use through the original points of diversion. f. Describe other water rights used for the same purpose. Ground water rights 34-12378, 34-13829 g. Remarks: I hereby assume all risk in accordance with Section 42-222A, Idaho Code, and assert that no one will be injured by such change and that the change does not constitute an enlargement in use of the original right. The information contained in this application is true to the best of my knowledge. I understand that any willful misrepresentations made in this application may result in voiding its approval. FOR DEPARTMENT USE ONLY Received by About State S	c. De	escribe the affect on the land now irrigated if the change is approved pursuant to this application:
Absent the changes, how would the right be used for the remainder of the year? Rights used on the same place of use through the original points of diversion. f. Describe other water rights used for the same purpose Ground water rights 34-12378, 34-13829 g. Remarks: I hereby assume all risk in accordance with Section 42-222A, Idaho Code, and assert that no one will be injured by such change and that the change does not constitute an enlargement in use of the original right. The information contained in this application is true to the best of my knowledge. I understand that any willful misrepresentations made in this application may result in voiding its approval. FOR DEPARTMENT USE ONLY Received by Absolute of Applicant Date FOR DEPARTMENT USE ONLY Received by Cathan Receipt No. E045 90 2 Recommend: approve deny Watermaster recommendation ACTION OF THE DIRECTOR, DEPARTMENT OF WATER RESOURCES This is to certify that I have examined Temporary Change Application No, and said application is hereby, subject to the following limitations and conditions: See attacked or der and Map Temporary Change Expiriation Date	- <u>N</u>	change in place of use. PLACE OF USE WILL CONTINUE TO BE IRRIGATED WITH
e. Absent the changes, how would the right be used for the remainder of the year? Rights used on the same place of use through the original points of diversion. f. Describe other water rights used for the same purpose Ground water rights 34-12378, 34-13829 g. Remarks: I hereby assume all risk in accordance with Section 42-222A, Idaho Code, and assert that no one will be injured by suct change and that the change does not constitute an enlargement in use of the original right. The information contained in this application is true to the best of my knowledge. I understand that any willful misrepresentations made in this application may result in voiding its approval. FOR DEPARTMENT USE ONLY Date		
of use through the original points of diversion. f. Describe other water rights used for the same purpose Ground water rights 34-12378, 34-13829 g. Remarks:	d. Ha	as the water right sought to be transferred been used this year? Yes No If yes, explain.
f. Describe other water rights used for the same purpose Ground water rights 34-12378, 34-13829 g. Remarks:	e. Ab	sent the changes, how would the right be used for the remainder of the year? Rights used on the same place
g. Remarks:	of	use through the original points of diversion.
I hereby assume all risk in accordance with Section 42-222A, Idaho Code, and assert that no one will be injured by suct change and that the change does not constitute an enlargement in use of the original right. The information contained in this application is true to the best of my knowledge. I understand that any willful misrepresentations made in this application may result in voiding its approval. Date	f. De	escribe other water rights used for the same purpose. Ground water rights 34-12378, 34-13829
change and that the change does not constitute an enlargement in use of the original right. The information contained in this application is true to the best of my knowledge. I understand that any willful misrepresentations made in this application may result in voiding its approval. Date	g. Re	emarks:
change and that the change does not constitute an enlargement in use of the original right. The information contained in this application is true to the best of my knowledge. I understand that any willful misrepresentations made in this application may result in voiding its approval. Date	_	
change and that the change does not constitute an enlargement in use of the original right. The information contained in this application is true to the best of my knowledge. I understand that any willful misrepresentations made in this application may result in voiding its approval. Date		
Received by A Date 5/13/2020 \$50 fee receipted by A Receipt No. E045 902 Recommend: approve deny Watermaster recommendation ACTION OF THE DIRECTOR, DEPARTMENT OF WATER RESOURCES This is to certify that I have examined Temporary Change Application No, and said application is hereby, subject to the following limitations and conditions: See attacked order and Map Temporary Change Expiritation Date	change and this application application	that the change does not constitute an enlargement in use of the original right. The information contained in this true to the best of my knowledge. I understand that any willful misrepresentations made in this may result in voiding its approval.
ACTION OF THE DIRECTOR, DEPARTMENT OF WATER RESOURCES This is to certify that I have examined Temporary Change Application No, and said application is hereby, subject to the following limitations and conditions: See attached order and Map Temporary Change Expiriation Date		FOR DEPARTMENT USE ONLY
ACTION OF THE DIRECTOR, DEPARTMENT OF WATER RESOURCES This is to certify that I have examined Temporary Change Application No, and said application is hereby, subject to the following limitations and conditions: See attached order and map Temporary Change Expiriation Date	Received by	CA Date 5/13/2020 \$50 fee receipted by C+ the Receipt No. E045 90 2
This is to certify that I have examined Temporary Change Application No, and said application is hereby, subject to the following limitations and conditions: See attached order and map Temporary Change Expiriation Date	Recommend:	
This is to certify that I have examined Temporary Change Application No, and said application is hereby, subject to the following limitations and conditions: See attached order and map Temporary Change Expiriation Date		
see attached order and map Temporary Change Expiriation Date	This	
See attached order and Map Temporary Change Expiriation Date		
Temporary Change Expiriation Date	аррисаціон і	s hereby, subject to the following limitations and conditions:
Temporary Change Expiriation Date		son attacked ander and was
		SEE ATTACKED OF WELL AND WAP
	<u>. </u>	
Signed this day of,,	Temporary (Change Expiriation Date
	Sigr	ned thisday of,,

12/99

STATE OF IDAHO DEPARTMENT OF WATER RESOURCES

RECOMMENDATION OF WATERMASTER

Application No:	TC-34-167
Applicant's Name:	LOY, BYRON, LANA, + TERRI PEHRSON
Watermaster's Rec	
a) <u>44</u>	I do not oppose approval of this application.
b)	I do not oppose approval of this application if it is conditioned as
	follows:
	week and the second
c)	I oppose approval of this application for the following reasons:
	ATTENDED TO A STATE OF THE STAT
-10	
d)	Additional Comment:
	Parer
	Dated this 15 day of May, 2020.
Water Distric	t No: 34
	Watermaster's Signature
Use reverse sid	e of page if you need more space.

Holliday, Michael

From:

General Manager

Striday, May 15, 2020 3:49 PM

Holliday, Michael

Sent:

To:

Subject:

Pehrson Temp Transfer

Michael,

The Big Lost River Irrigation District has no objections to the Pehrson TC-34-167 temporary transfer.

Thanks

Lucas Yockey General Manager Big Lost River Irrigation District P.O. Box 205 Mackay ID 83251

208-588-2231 - office 208-390-1447 - cell www.blrid.com