Page 1 of 10

STATE OF IDAHO DEPARTMENT OF WATER RESOURCES

TRANSFER OF WATER RIGHT TRANSFER NO. 83965

This is to certify that:

IDAHO FALLS FARMS LLC

1318 DALE ST

RALEIGH, NC 27605-1350

has requested a change to the water right(s) listed below. This change in water right(s) is authorized pursuant to the provisions of Section 42-222, Idaho Code. A summary of the changes is also listed below. The authorized change for each affected water right, including conditions of approval, is shown on the following pages of this document.

Summary of Water Rights Before the Proposed Changes

Water Right	Origin/Basis	Priority Date	Diversion Rate	<u>Diversion</u> <u>Volume</u>	Acre Limit	Total Acres	Source
35-2715	WR/DECREED	5/31/1962	9.110 cfs	N/A	970.0	1141.0	GROUND WATER
35-2853A	WR/DECREED	12/19/1966	5.470 cfs	N/A	275.0	1141.0	GROUND WATER
35-7563	WR/DECREED	12/15/1975	1.260 cfs	N/A	63.0	1141.0	GROUND WATER

Purpose of Transfer (Changes Proposed)

Current Number 35-2715 35-2853A 35-7563	<u>Split</u> YES YES YES	POD NO NO	POU YES YES	Add POD NO NO	Period of Use NO NO	NO NO
35-7563	YES	NO	YES	NO	NO	NO

Summary Of Water Rights After the Approved Change

Existing Right	New No. (Changed Portion)	Transfer Rate	Transfer Volume	Acre Limit	<u>Total</u> <u>Acres</u>	New No. (remaining portion)	Remaining Rate	Remaining Volume	Remaining Acre Limit	Remaining Total Acres
35-2715	35-14673	8.970 cfs	3819.0 af	954.8	1123.1	35-2715	0.140 cfs	61.0 af	15.2	17.9
35-2853A	35-14674	5.380 cfs	1083.0 af	270.7	1123.1	35-2853A	0.090 cfs	17.2 af	4.3	17.9
35-7563	35-14675	1.240 cfs	248.0 af	62.0	1123,1	35-7563	0.020 cfs	4.0 af	1.0	17.9
COMBINE	D TOTALS	12.280 cfs	4492.0 af	1123.1	1123.1		N/A	N/A	N/A	N/A

This water right(s) is subject to all prior water rights and shall be administered in accordance with Idaho law and applicable rules of the Department of Water Resources. Detailed Water Right Description(s) attached.

Dated this 29th day of Mai

2020

Regional Manager

Transfer No. 83965

Support Data In File # 35-2715

As Modified by Transfer No. 83965

In accordance with the approval of Transfer No. 83965, Water Right No. 35-2715 is now described as follows:

Right Holder:

GOLD EMBLEM FARMS

PO BOX 51780

IDAHO FALLS, ID 83405

Priority Date:

5/31/1962

Source:

GROUND WATER

BENEFICIAL USE IRRIGATION

From 4/01

Diversion Rate 0.140 cfs

0.140 cfs

Diversion Volume

61.0 af 61.0 af

LOCATION OF POINT(S) OF DIVERSION

GROUND WATER GROUND WATER

NWSWNE NENWNE

Sec 12 Twp 02N Rge 35E BONNEVILLE County Sec 13 Twp 02N Rge 35E BONNEVILLE County

Τо

to 11/01

PLACE OF USE: IRRIGATION

	Two Png Sec			N	ΙE		T Vin	N	W	ân,		S	W			S	F		ř
Twp		Sec	NE	NW	SW	SE	NE	NW	SW	SE	NE	NW	SW	SE	NE	NW	sw	SE	Totals
02N	35E	12	6,0					Ø.		6 1	E04.	123	0.0-10				077	-02	6.0
02N	36E	7					5.	404	700			20			2.6			9.3	11.9

Right Acre Limit:

15.2

POU Total Acres:

17.9

CONDITIONS OF APPROVAL

- 1. This right is limited to the irrigation of 15.2 acres within the authorized place of use in a single irrigation season.
- 2. Rights 35-2715, 35-2853A and 35-7563 when combined shall not exceed a total diversion rate of 0.2 cfs, a total annual maximum diversion volume of 72 af at the field headgate, and the irrigation of 17.9 acres.
- 3. Pursuant to Idaho Code § 42-1412(6), this water right is subject to such general provisions necessary for the definition of the rights or for the efficient administration of water rights as determined by the Snake River Basin Adjudication court in the final unified decree entered 08/26/2014.

Page 3 of 10

WATER RIGHT NO. 35-14673

As Modified by Transfer No. 83965

In accordance with the approval of Transfer No. 83965, Water Right No. 35-14673 is now described as follows:

Right Holder:

IDAHO FALLS FARMS LLC

1318 DALE ST

RALEIGH, NC 27605-1350

Priority Date:

5/31/1962

Source:

GROUND WATER

BENEFICIAL USE

IRRIGATION

From 4/01

To

Diversion Rate

Diversion Volume

3819.0 af

8.970 cfs 8.970 cfs

3819.0 af

LOCATION OF POINT(S) OF DIVERSION

GROUND WATER **GROUND WATER** NENWNE **NWSWNE** Sec 13 Twp 02N Rge 35E BONNEVILLE County Sec 12 Twp 02N Rge 35E BONNEVILLE County

PLACE OF USE: IRRIGATION

	Two Png Sec			N	E	- V	7000	N	W		- D.J. (S	W			S	E		Ī
Twp	Rng	Sec	NE	NW	SW	SE	NE	NW	SW	SE	NE	NW	SW	SE	NE	NW	SW	SE	Totals
02N	35E	12	34.0	40.0	40.0	40.0	- 7	A	450	100	500	TIVE	Sil. 19		40.0	40.0	40.0	39.0	313.0
02N	35E	13	38.0	40.0	40.0	39.0		00.	1000	17.1	. JOHN		1800a P		39.0	37.0	2.9	34.0	269,9
02N	35E	24	15.0	2,4			1		0.000	100	March.	- 1	NO. 15						17.4
02N	36E	7	3.1	37,0	40.0	5.5	37.0	3.2	36.0	40.0	40.0	40.0	40.0	36.0	37.0	40.0	24.0	26.0	484.8
02N	36E	18				-	- 311	38.0		Q7 100		-	B. B			10.0	2.110	20.0	38.0

Right Acre Limit:

954.8

POU Total Acres:

1123.1

CONDITIONS OF APPROVAL

- 1. This right is limited to the irrigation of 954.8 acres within the place of use described above in a single irrigation season.
- 2. Rights 35-14673, 35-14674, and 35-14675 when combined shall not exceed a total diversion rate of 12.28 cfs, a total annual maximum diversion volume of 4492 af at the field headgate, and the irrigation of 1123.1 acres.
- 3. Use of water under this right may be regulated by a watermaster with responsibility for the distribution of water among appropriators within a water district. At the time of this approval, this water right is within State Water District No. 120.

As Modified by Transfer No. 83965

CONDITIONS OF APPROVAL

- 4. Prior to the diversion and use of water under Transfer approval 83965, the right holder shall install and maintain acceptable measuring device(s) at the authorized point(s) of diversion in accordance with Department specifications, or shall obtain an approved variance from the Department to determine the amount of water diverted from power records or to maintain an existing measuring device.
- 5. Upon specific notification of the Department, the right holder shall install and maintain data loggers to record water usage information at the authorized point(s) of diversion in accordance with Department specifications.
- 6. The right holder shall accomplish the change authorized by this transfer within one year of the date of this approval.
- 7. Failure of the right holder to comply with the conditions of this transfer is cause for the Director to rescind approval of the transfer.
- 8. Pursuant to Section 42-1412(6), Idaho Code, this water right is subject to such general provisions necessary for the definition of the rights or for the efficient administration of water rights as may be determined by the Snake River Basin Adjudication court at a point in time no later than the entry of the final unified decree.

Page 5 of 10

WATER RIGHT NO. 35-2853A

As Modified by Transfer No. 83965

In accordance with the approval of Transfer No. 83965, Water Right No. 35-2853A is now described as follows:

Right Holder:

GOLD EMBLEM FARMS

PO BOX 51780

IDAHO FALLS, ID 83405

Priority Date:

12/19/1966

Source:

GROUND WATER

BENEFICIAL USE

IRRIGATION

From 4/01

To 11/01

Diversion Rate

Diversion Volume

17.2 af

0.090 cfs 0.090 cfs

17,2 af

LOCATION OF POINT(S) OF DIVERSION

GROUND WATER **GROUND WATER**

NWSWNE NENWNE

Sec 12 Twp 02N Rge 35E BONNEVILLE County

Sec 13 Twp 02N Rge 35E BONNEVILLE County

PLACE OF USE: IRRIGATION

				N	E		- 83	N'	W	9116	100	S	W			S	E		1
Twp	Rng	Sec	NE	NW	SW	SE	NE	NW	SW	SE	NE	NW	SW	SE	NE	NW	SW	SE	Totals
D2N	35E	12	6.0				, V	- 5	/ //		19905	449	(S)						6.0
02N	36E	7						200	(52)		100	- 50			2.6			9.3	11.9

Right Acre Limit:

4.3

POU Total Acres:

17.9

CONDITIONS OF APPROVAL

- This right is limited to the irrigation of 4.3 acres within the authorized place of use in a single irrigation season.
- Rights 35-2715, 35-2853A and 35-7563 when combined shall not exceed a total diversion rate of 0.2 cfs, a total annual maximum diversion volume of 72 af at the field headgate, and the irrigation of 17.9 acres.
- 3. Pursuant to Idaho Code § 42-1412(6), this water right is subject to such general provisions necessary for the definition of the rights or for the efficient administration of water rights as determined by the Snake River Basin Adjudication court in the final unified decree entered 08/26/2014.

As Modified by Transfer No. 83965

In accordance with the approval of Transfer No. 83965, Water Right No. 35-14674 is now described as follows:

Right Holder:

IDAHO FALLS FARMS LLC

1318 DALE ST

RALEIGH, NC 27605-1350

Priority Date:

12/19/1966

Source:

IRRIGATION

GROUND WATER

BENEFICIAL USE

100

From 4/01

To to 11/01 Diversion Rate 5.380 cfs

5.380 cfs

Diversion Volume

1083.0 af

1083.0 af

LOCATION OF POINT(S) OF DIVERSION

GROUND WATER GROUND WATER

NENWNE NWSWNE Sec 13 Twp 02N Rge 35E BONNEVILLE County

Sec 12 Twp 02N Rge 35E BONNEVILLE County

PLACE OF USE: IRRIGATION

	Turn Dng Coo			NE				N	W		183	S	W			S	E		1
Twp	Rng	Sec	NE	NW	SW	SE	NE	NW	SW	SE	NE	NW	SW	SE	NE	NW	sw	SE	Totals
02N	35E	12	34.0	40.0	40.0	40.0	T W	B	_ 60	100	125				40.0	40.0	40.0	39.0	313.0
02N	35E	13	38.0	40.0	40.0	39.0		31			1127	150	1836 B		39.0	37.0	2.9	34.0	269.9
02N	35E	24	15.0	2.4					1000	1000	To the	h. 34	557 H						17.4
02N	36E	7	3.1	37.0	40.0	5.5	37.0	3.2	36.0	40.0	40.0	40.0	40.0	36.0	37.0	40-0	24.0	26.0	484-8
02N	36E	18					101	38.0	(JOS)	W 4	VALUE	1000	NULL D						38.0

Right Acre Limit:

270.7

POU Total Acres:

1123.1

CONDITIONS OF APPROVAL

- 1. This right is limited to the irrigation of 270.7 acres within the place of use described above in a single irrigation season.
- 2. Rights 35-14673, 35-14674, and 35-14675 when combined shall not exceed a total diversion rate of 12.28 cfs, a total annual maximum diversion volume of 4492 af at the field headgate, and the irrigation of 1123.1 acres.
- 3. Use of water under this right may be regulated by a watermaster with responsibility for the distribution of water among appropriators within a water district. At the time of this approval, this water right is within State Water District No. 120.

As Modified by Transfer No. 83965

CONDITIONS OF APPROVAL

- 4. Prior to the diversion and use of water under Transfer approval 83965, the right holder shall install and maintain acceptable measuring device(s) at the authorized point(s) of diversion in accordance with Department specifications, or shall obtain an approved variance from the Department to determine the amount of water diverted from power records or to maintain an existing measuring device.
- 5. Upon specific notification of the Department, the right holder shall install and maintain data loggers to record water usage information at the authorized point(s) of diversion in accordance with Department specifications.
- 6. The right holder shall accomplish the change authorized by this transfer within one year of the date of this approval.
- 7. Failure of the right holder to comply with the conditions of this transfer is cause for the Director to rescind approval of the transfer.
- 8. Pursuant to Section 42-1412(6), Idaho Code, this water right is subject to such general provisions necessary for the definition of the rights or for the efficient administration of water rights as may be determined by the Snake River Basin Adjudication court at a point in time no later than the entry of the final unified decree.

Page 8 of 10

WATER RIGHT NO. 35-7563

As Modified by Transfer No. 83965

In accordance with the approval of Transfer No. 83965, Water Right No. 35-7563 is now described as follows:

Right Holder:

GOLD EMBLEM FARMS

PO BOX 51780

IDAHO FALLS, ID 83405

Priority Date:

12/15/1975

Source:

IRRIGATION

GROUND WATER

BENEFICIAL USE

From 4/01

11/01

Diversion Rate

0.020 cfs

0.020 cfs

Diversion Volume

4.0 af 4.0 af

LOCATION OF POINT(S) OF DIVERSION

GROUND WATER GROUND WATER

NWSWNE NENWNE

Sec 12 Twp 02N Rge 35E BONNEVILLE County

Sec 13 Twp 02N Rge 35E BONNEVILLE County

PLACE OF USE: IRRIGATION

				N	E	- 3	150	N	W	133	1	S'	W			S	Ę.		1
Twp	Rng	Sec	NE	NW	SW	SE	NE	NW	SW	SE	NE	NW	SW	SE	NE	NW	SW	SE	Totals
02N	35E	12	6.0					A 1			Desc.	-0010	1						6.0
02N	36E	7					-	490	80.0	1000	2000	1755			2.6			9.3	11.9

Right Acre Limit:

1.0

POU Total Acres:

17.9

CONDITIONS OF APPROVAL

- 1. This right is limited to the irrigation of 1 acre within the authorized place of use in a single irrigation
- Rights 35-2715, 35-2853A and 35-7563 when combined shall not exceed a total diversion rate of 0.2 cfs, a total annual maximum diversion volume of 72 af at the field headgate, and the irrigation of 17.9 acres.
- 3. Pursuant to Idaho Code § 42-1412(6), this water right is subject to such general provisions necessary for the definition of the rights or for the efficient administration of water rights as determined by the Snake River Basin Adjudication court in the final unified decree entered 08/26/2014.

As Modified by Transfer No. 83965

In accordance with the approval of Transfer No. 83965, Water Right No. 35-14675 is now described as follows:

Right Holder:

IDAHO FALLS FARMS LLC

1318 DALE ST

RALEIGH, NC 27605-1350

Priority Date:

12/15/1975

Source:

IRRIGATION

GROUND WATER

BENEFICIAL USE

From 4/01

To to 11/01 **Diversion Rate**

Diversion Volume

1.240 cfs 1.240 cfs

248.0 af 248.0 af

LOCATION OF POINT(S) OF DIVERSION

GROUND WATER GROUND WATER

NENWNE NWSWNE Sec 13 Twp 02N Rge 35E BONNEVILLE County Sec 12 Twp 02N Rge 35E BONNEVILLE County

PLACE OF USE: IRRIGATION

	Two Pra Soc			NE NE				N	W	300		S	W			S	E		1
Twp	Rng	Sec	NE	NW	SW	SE	NE	NW	SW	SE	NE	NW	SW	SE	NE	NW	SW	SE	Totals
02N	35E	12	34.0	40.0	40.0	40,0	-7	A	4.00	500	20074		6		40.0	40.0	40.0	39.0	313.0
02N	35E	13	38.0	40.0	40.0	39,0	1	24	525	0.50	1000	100	10 E		39.0	37.0	2.9	34.0	269.9
02N	35E	24	15,0	2.4			1 -		200	100	1776		U-00-11	_					17.4
02N	36E	7	3,1	37.0	40.0	5.5	37.0	3.2	36.0	40.0	40.0	40.0	40.0	36.0	37.0	40.0	24.0	26.0	484.8
02N	36E	18					700	38.0	AV 1	7.0%	134	13000	Ch. At	00,0	07.0	10.0	21.0	20.0	38.0

Right Acre Limit:

62.0

POU Total Acres:

1123.1

CONDITIONS OF APPROVAL

- 1. This right is limited to the irrigation of 62 acres within the place of use described above in a single irrigation season.
- 2. Rights 35-14673, 35-14674, and 35-14675 when combined shall not exceed a total diversion rate of 12.28 cfs, a total annual maximum diversion volume of 4492 af at the field headgate, and the irrigation of 1123.1 acres.
- 3. Use of water under this right may be regulated by a watermaster with responsibility for the distribution of water among appropriators within a water district. At the time of this approval, this water right is within State Water District No. 120.

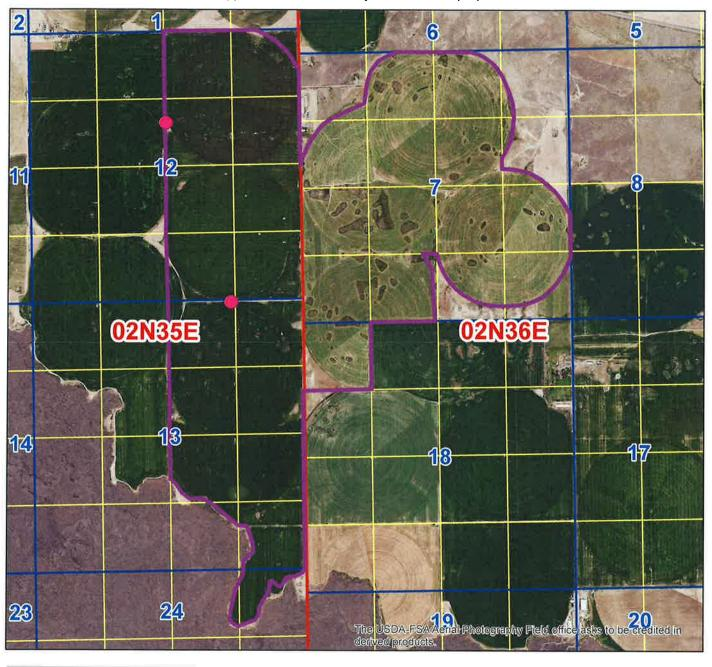
As Modified by Transfer No. 83965

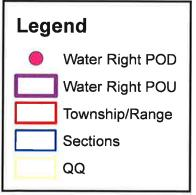
CONDITIONS OF APPROVAL

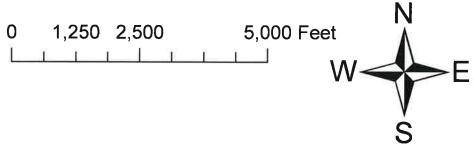
- 4. Prior to the diversion and use of water under Transfer approval 83965, the right holder shall install and maintain acceptable measuring device(s) at the authorized point(s) of diversion in accordance with Department specifications, or shall obtain an approved variance from the Department to determine the amount of water diverted from power records or to maintain an existing measuring device.
- 5. Upon specific notification of the Department, the right holder shall install and maintain data loggers to record water usage information at the authorized point(s) of diversion in accordance with Department specifications.
- 6. The right holder shall accomplish the change authorized by this transfer within one year of the date of this approval.
- 7. Failure of the right holder to comply with the conditions of this transfer is cause for the Director to rescind approval of the transfer.
- Pursuant to Section 42-1412(6), Idaho Code, this water right is subject to such general provisions
 necessary for the definition of the rights or for the efficient administration of water rights as may be
 determined by the Snake River Basin Adjudication court at a point in time no later than the entry of
 the final unified decree.

Attachment to Transfer Approval 83965

This map depicts the place of use boundary at the time of this transfer approval and is attached to the approval document solely for illustrative purposes.







Date: 5/29/2020



State of Idaho DEPARTMENT OF WATER RESOURCES

Eastern Region • 900 N Skyline Drive, Suite A • Idaho Falls ID 83402-1718

Phone: (208) 525-7161 • Fax: (208) 525-7177

Website: idwr.idaho.gov • Email: easterninfo@idwr.idaho.gov

BRAD LITTLE
Governor

GARY SPACKMAN Director

May 29, 2020

IDAHO FALLS FARMS LLC 1318 DALE ST RALEIGH NC 27605-1350

Re: Transfer No: 83965

Water Right No(s).: 35-2715, 35-2853A, 35-7563

Transfer Approval Notice

Dear Water Right Holder:

The Department of Water Resources has issued the enclosed approved Transfer of Water Right(s). Please be sure to thoroughly review the conditions of approval and remarks listed on the approval document.

The Transfer of Water Right(s) is a PRELIMINARY ORDER issued by the Department pursuant to section 67-5243, Idaho Code. It can and will become a final order without further action by the Department unless the APPLICANT petitions for reconsideration or files an exception and/or brief within fourteen (14) days of the service date as described in the enclosed information sheet.

ANY PERSON aggrieved by any decision, determination, order or action of the Department and who has not previously been afforded an opportunity for a hearing on the matter may request a hearing pursuant to section 42-1701A(3), Idaho Code. A written petition contesting the action of the Department and requesting a hearing shall be filed within fifteen (15) days after receipt of the denial or conditional approval.

If the transfer approval includes a condition requiring measuring and recording devices, such devices shall comply with specifications established by the

Department. Detailed specifications are available on the Department's home page on the Internet, or you can request a copy by contacting any office of the Department. Please be sure to thoroughly review the specifications to avoid unnecessary costs for reinstallation or modification due to non-conforming or improperly installed devices.

Please note that water right owners are required to report any change of water right ownership and/or mailing address to the Department within 120 days of the change. Failure to report these changes could result in a \$100 late filing fee. Contact any office of the Department or visit the Department's homepage on the Internet to obtain the proper forms and instructions.

If you have any questions, please contact me at (208) 525-7161.

Sincerely,

Christina Henman

Administrative Assistant

Enclosure

CC:

BROCKWAY ENGINEERING PLLC C/O GREG SULLIVAN 2016 N WASHINGTON ST STE 4 TWIN FALLS ID 83301

RABO AGRIFINANCE LLC 14767 N OUTER 40 RD STE 400 CHESTERFIELD MO 63017

GOLD EMBLEM FARMS PO BOX 51780 IDAHO FALLS ID 83405

EXPLANATORY INFORMATION TO ACCOMPANY A PRELIMINARY ORDER

(To be used in connection with actions when a hearing was **not** held)

(Required by Rule of Procedure 730.02)

The accompanying order or approved document is a "Preliminary Order" issued by the department pursuant to section 67-5243, Idaho Code. <u>It can and will become a final order without further action of the Department of Water Resources ("department") unless a party petitions for reconsideration, files an exception and brief, or requests a hearing as further described below:</u>

PETITION FOR RECONSIDERATION

Any party may file a petition for reconsideration of a preliminary order with the department within fourteen (14) days of the service date of this order. **Note: the petition must be <u>received</u> by the department within this fourteen (14) day period.** The department will act on a petition for reconsideration within twenty-one (21) days of its receipt, or the petition will be considered denied by operation of law. See Section 67-5243(3) Idaho Code.

EXCEPTIONS AND BRIEFS

Within fourteen (14) days after: (a) the service date of a preliminary order, (b) the service date of a denial of a petition for reconsideration from this preliminary order, or (c) the failure within twenty-one (21) days to grant or deny a petition for reconsideration from this preliminary order, any party may in writing support or take exceptions to any part of a preliminary order and may file briefs in support of the party's position on any issue in the proceeding with the Director. Otherwise, this preliminary order will become a final order of the agency.

REQUEST FOR HEARING

Unless a right to a hearing before the Department or the Water Resource Board is otherwise provided by statute, any person aggrieved by any final decision, determination, order or action of the Director of the Department and who has not previously been afforded an opportunity for a hearing on the matter may request a hearing pursuant to section 42-1701A(3), Idaho Code. A written petition contesting the action of the Director and requesting a hearing shall be filed within fifteen (15) days after receipt of the denial or conditional approval.

ORAL ARGUMENT

If the Director grants a petition to review the preliminary order, the Director shall allow all parties an opportunity to file briefs in support of or taking exceptions to the preliminary order and may schedule oral argument in the matter before issuing a final order. If oral arguments are to be heard, the Director will within a reasonable time period notify each party of the place, date and hour for the argument of the case. Unless the Director orders otherwise, all oral arguments will be heard in Boise, Idaho.

CERTIFICATE OF SERVICE

All exceptions, briefs, requests for oral argument and any other matters filed with the Director in connection with the preliminary order shall be served on all other parties to the proceedings in accordance with IDAPA Rules 37.01.01302 and 37.01.01303 (Rules of Procedure 302 and 303).

FINAL ORDER

The Director will issue a final order within fifty-six (56) days of receipt of the written briefs, oral argument or response to briefs, whichever is later, unless waived by the parties or for good cause shown. The Director may remand the matter for further evidentiary hearings if further factual development of the record is necessary before issuing a final order. The department will serve a copy of the final order on all parties of record.

Section 67-5246(5), Idaho Code, provides as follows:

Unless a different date is stated in a final order, the order is effective fourteen (14) days after its service date if a party has not filed a petition for reconsideration. If a party has filed a petition for reconsideration with the agency head, the final order becomes effective when:

- (a) The petition for reconsideration is disposed of; or
- (b) The petition is deemed denied because the agency head did not dispose of the petition within twenty-one (21) days.

APPEAL OF FINAL ORDER TO DISTRICT COURT

Pursuant to sections 67-5270 and 67-5272, Idaho Code, if this preliminary order becomes final, any party aggrieved by the final order or orders previously issued in this case may appeal the final order and all previously issued orders in this case to district court by filing a petition in the district court of the county in which:

- i. A hearing was held,
- ii. The final agency action was taken,
- iii. The party seeking review of the order resides, or
- iv. The real property or personal property that was the subject of the agency action is located.

The appeal must be filed within twenty-eight (28) days of this preliminary order becoming final. See section 67-5273, Idaho Code. The filing of an appeal to district court does not itself stay the effectiveness or enforcement of the order under appeal.

CERTIFICATE OF SERVICE

I hereby certify that on May 29, 2020 I mailed a true and correct copy, postage prepaid, of the foregoing PRELIMINARY ORDER (Approved Transfer) to the person(s) listed below:

Re: Transfer No.: 83965

Water Right No(s).: 35-2715, 35-2853A , 35-7563

IDAHO FALLS FARMS LLC 1318 DALE ST RALEIGH NC 27605-1350

BROCKWAY ENGINEERING PLLC C/O GREG SULLIVAN 2016 N WASHINGTON ST STE 4 TWIN FALLS ID 83301

RABO AGRIFINANCE LLC 14767 N OUTER 40 RD STE 400 CHESTERFIELD MO 63017

GOLD EMBLEM FARMS PO BOX 51780 IDAHO FALLS ID 83405

Christina Henman
Administrative Assistant