# IDAHO DEPARTMENT OF WATER RESOURCES Proof Report

#### Water Permit 45-7034

<b>Owner Type</b>	Name and Address
Current Owner	HOWARD E CONRAD
	325 S 1200 W
	MURTAUGH, ID 83344
	(208) 432-5444

Priority Date: 3/3/1969 Status: Closed

#### Source

UNNAMED STREAM

UNNAMED STREAM

Tributary SNAKE RIVER

Beneficial Use	<u>From</u>	<u>To</u>	<b>Diversion Rate</b>	<u>Volume</u>
IRRIGATION	3/15	11/01	2.940 CFS	580.0 AF
	<u>Total Di</u>	version	2.940 CFS	580.0 AF

### Source and Point(s) of Diversion

NENW

Sec. 9, Twp 11S, Rge 21E, CASSIA County

#### Place Of Use

**IRRIGATION** within CASSIA County

			NE				NW			1	S	w							
Twp	Rng	Sec	NE	NW	SW	SE	NE	NW	SW	SE	NE	NW	SW	SE	NE	NW	SW	SE	Totals
11S	21E	7																39,0	39.0
11S	21E	8		4.0	34.0	40.0				10.0		21,0				_			109.0

POU Total Acres: 148.0

#### **Conditions of Approval:**

1. AC. IRR.=147.1.

#### Comments:

1.cyenter6/4/2010PODPODID 38818 correlated from SpatialDataID 179861 to SpatialDataID 303160

2. mciscell 5/4/2011 POD Updated Shape

#### **Dates and Other Information**

Water District Number: TBD Mitigation Plan: False

Combined Use Limits




6/12/2020

# IDAHO DEPARTMENT OF WATER RESOURCES **Proof Report**

# <u>SubCase:</u> N/A

Water Supply Bank: N/A

lage 2 of Tru



# RELINQUISHMENT

TO WHOM IT MAY CONCERN:

I hereby relinquish to the State of Idaho, all my right, title and interest in and to Permit to Appropriate the Public Waters of the State of Idaho, No. \_\_\_\_45-7304\_\_\_\_. Signed at Burley Ida this 8 day of July , 19 86.

France

45-7304

Permit Holder

ATTEST:

45-7304



# STATE OF IDAHO

# DEPARTMENT OF WATER RESOURCES

140

SOUTHERN REGION

John V. Evans Governor

A. Kenneth Duum Director 1041 Blue Lakes Blvd. North Twin Falls, Idaho 83301 (208) 734-3578

June 30, 1986

Calvin C. Crane Rt. 3 Burley, ID 83318

Re: Permit No. 45-7304

Dear Mr. Crane:

Per our conversation of 6-27-86, we are enclosing a relinquishment form for the above-referenced permit.

The form should be signed before a witness and returned to this office for processing.

Thank you for your prompt attention to this matter.

Very truly yours,

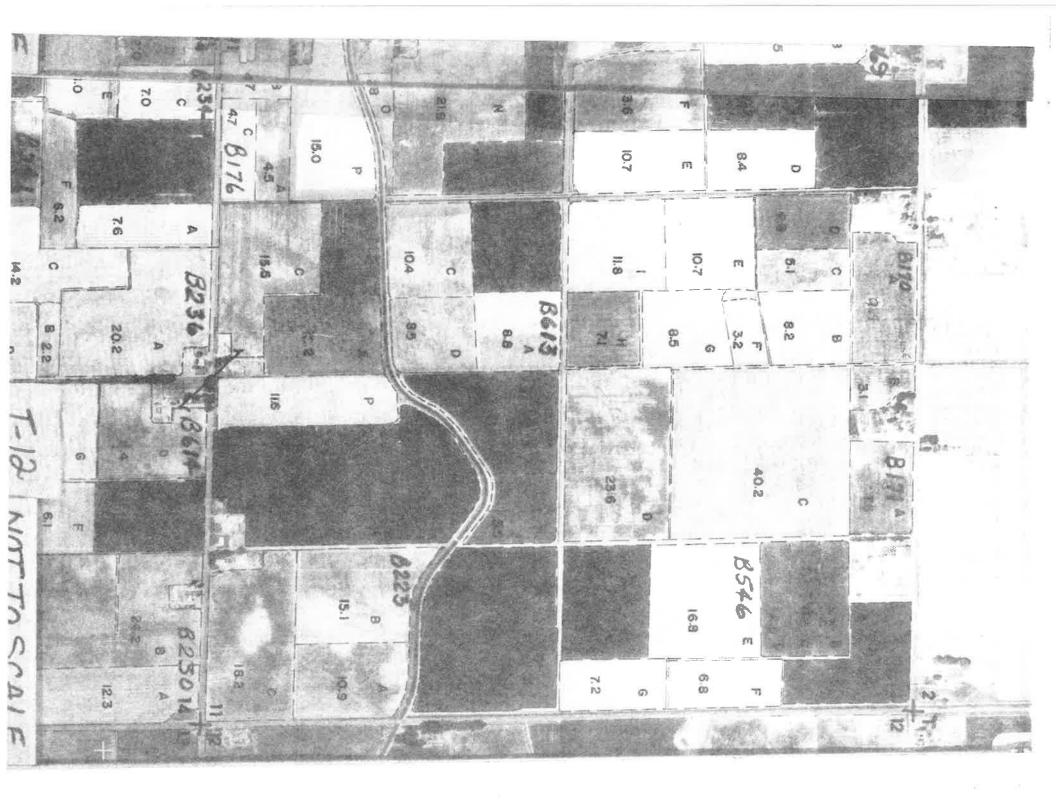
James E. Stanton Sr, Water Resource Agent

JS:MB

Encl:

DEPARTMENT OF WATER RESOURCES e Idaho Department of Water Resources will consider this card as a statement that the permit holder(s) has completed development to the extent shown below of Permit No. 457.3 c 4 Name(s) of Permit Holder: CALDIN C. CANK Post Office Address: RT#3 Bex 234 IdAhe Liguiner Tel. No. 678-585 Source of Water: Extent of Use: 63 Domestic (number of households) □ Stockwater (number and type of stock) 60 😰 Irrigation 200 (acres) Other 10 11.4 KMCW Measuring Device: **Required?** Yes 🗆 No Installed? 🗆 Yes 🖾 No 19 Access Port: **Required?** 🕅 Yes 🗆 No Installed? 🕱 Yes 🗋 No The above information is a true statement of the extent to which the above numbered permit has been developed. 82 un Date Signature of Permit Holder 11 P. Con DEPARTMENT OF WATER RESOURCES The Idaho Department of Water Resources will consider this card as a statement that the permit older(s) has completed development to the extent shown below of Permit No. 2/ 55-7 INName(s) of Permit Holder: Post Office Address: IchA Tel. No. We! Deep Source of Water: (number of households) Domestic (number and type of stock) Extent of Use: Stockwater (acres) R Irrigation Other Second This 13 Yes 🗆 No Installed? X Yes D No Measuring Device: Required? X Yes D No Installed? 🕅 Yes 🗆 No **Required?** The above information is a true statement of the extent to which the above numbered permit has Access Port: been developed. 18-Date 82 Signature of Permit Holder 





			No Prost Schall
			ALL N. Land
		Identification	Not Developed No.
			No. 45-7304
			He will allow it to
R	STATE OF IDAHO		6/17/82 ADA
100	APPLICATION FOR		DEMONA PERS
	JUL 7 1977 To Appropriate the Public Waters of t		
orb	(TYPE OR PRINT IN INK		ano
ŞQ	Utilet Lastron a		
١.	Name of applicant <u>Calvin Crane</u>		
	post office address Route #3, Burley		
2	Source of water supply_Groundwater which	is a tributary of _	
3.	a. Location of point of diversion is 1/4 of SE		
	Range 23E B.M. Cassia County; add	itional points of c	diversion if any:
	b. If water is not consumed, it will be discharged into		
	of ¼ of Section Township Rang	ge B.M	
	Water will be used for the following purposes:		
	Amount <u>1,60cfs</u> for irrigation purpose from Mar. 15 (cfs or acre-feet per annum)	5toNov.	15 _ (both dates inclusive
	Amount for purpose from	to	(both dates inclusive
	Amount for purpose from	to	(both dates inclusive
	Total quantity to be appropriated:		
	a. <u>1.60</u> cubic feet per second and/or		
	a. <u>1.60</u> cubic feet per second and/or bacre feet per annum.		
6	b acre feet per annum.	L, pump, spri	nkler
6	b acre feet per annum. Proposed diverting works:		
6	bacre feet per annum. Proposed diverting works: a. Description of ditches, flumes, pumps, headgates, etc. <u>we11</u>		
6	bacre feet per annum. Proposed diverting works: a. Description of ditches, flumes, pumps, headgates, etc. <u>we11</u>		
6	<ul> <li>acre feet per annum.</li> <li>Proposed diverting works:</li> <li>a. Description of ditches, flumes, pumps, headgates, etcwell</li> </ul>		
6	bacre feet per annum. Proposed diverting works: a. Description of ditches, flumes, pumps, headgates, etcwell	ty	acre feet; total reservoir
6	<ul> <li>bacre feet per annum.</li> <li>Proposed diverting works:</li> <li>a. Description of ditches, flumes, pumps, headgates, etcwell</li> <li>b. Height of storage damfeet, active reservoir capacitivacre feet, materials used in storage date</li> </ul>	tyam	acre feet; total reservoir
6	<ul> <li>bacre feet per annum.</li> <li>Proposed diverting works:</li> <li>a. Description of ditches, flumes, pumps, headgates, etcwell</li> <li>b. Height of storage damfeet, active reservoir capaci</li> </ul>	tyam	acre feet; total reservoir inclusive.
6	<ul> <li>bacre feet per annum.</li> <li>Proposed diverting works: <ul> <li>a. Description of ditches, flumes, pumps, headgates, etcwell</li> </ul> </li> <li>b. Height of storage damfeet, active reservoir capacit capacityacre feet, materials used in storage dat Period of year during which storage will occur(Mo, Day)</li> </ul>	ty am	acre feet; total reservoir inclusive.  feet.
6	<ul> <li>bacre feet per annum.</li> <li>Proposed diverting works: <ul> <li>a. Description of ditches, flumes, pumps, headgates, etcwell</li> </ul> </li> <li>b. Height of storage damfeet, active reservoir capacitiv</li></ul>	ty am	acre feet; total reservoir inclusive.  feet.
6	<ul> <li>bacre feet per annum.</li> <li>Proposed diverting works: <ul> <li>a. Description of ditches, flumes, pumps, headgates, etcwell</li> </ul> </li> <li>b. Height of storage damfeet, active reservoir capacit capacityacre feet, materials used in storage dat Period of year during which storage will occur(Mo, Day)</li> <li>c. Proposed well diameter is 16inches; proposed depth of v a Time required for the completion of the works and application.</li> </ul>	ty am	acre feet; total reservoir inclusive.  feet.
7	<ul> <li>bacre feet per annum.</li> <li>Proposed diverting works: <ul> <li>a. Description of ditches, flumes, pumps, headgates, etcwell</li> </ul> </li> <li>b. Height of storage damfeet, active reservoir capacit capacityacre feet, materials used in storage dat Period of year during which storage will occur(Mo,_Day)</li> <li>c. Proposed well diameter is 16inches; proposed depth of v</li> <li>a. Time required for the completion of the works and applicatio is5_years.</li> </ul>	ty am	acre feet; total reservoir inclusive.  feet.
6 7 3	<ul> <li>bacre feet per annum.</li> <li>Proposed diverting works: <ul> <li>a. Description of ditches, flumes, pumps, headgates, etcwell</li> </ul> </li> <li>b. Height of storage damfeet, active reservoir capacit capacityacre feet, materials used in storage dat Period of year during which storage will occur(Mo, Day)</li> <li>c. Proposed well diameter is 16inches; proposed depth of via Time required for the completion of the works and application isyears.</li> <li>b. Estimated construction cost is \$_5,000</li> </ul>	ty am	acre feet; total reservoir inclusive.  feet.
6 7 3	<ul> <li>bacre feet per annum.</li> <li>Proposed diverting works: <ul> <li>a. Description of ditches, flumes, pumps, headgates, etcwell</li> <li>b. Height of storage damfeet, active reservoir capacitic capacityacre feet, materials used in storage dat Period of year during which storage will occur(Mo, Day)</li> <li>c. Proposed well diameter is 16inches; proposed depth of v</li> <li>a. Time required for the completion of the works and application is5_years.</li> <li>b. Estimated construction cost is \$_5,000</li></ul></li></ul>	ty	acre feet; total reservoir inclusive. (Mo; Day) feet. the proposed beneficial use
6 7 3	<ul> <li>b:acre feet per annum.</li> <li>Proposed diverting works: <ul> <li>a. Description of ditches, flumes, pumps, headgates, etcwe11</li> </ul> </li> <li>b. Height of storage damfeet, active reservoir capacitic capacityacre feet, materials used in storage date. Period of year during which storage will occur(Mo, Day)</li> <li>c. Proposed well diameter is 16inches; proposed depth of via Time required for the completion of the works and application is5_years.</li> <li>b. Estimated construction cost is \$_5,000</li> </ul> <li>Description of proposed uses: <ul> <li>a. If water is net for irrigation:</li> </ul></li>	ty	acre feet; total reservoir inclusive. (Mo; Day) feet. the proposed beneficial use
6 7 3	<ul> <li>bacre feet per annum.</li> <li>Proposed diverting works: <ul> <li>a. Description of ditches, flumes, pumps, headgates, etcwell</li> </ul> </li> <li>b. Height of storage damfeet, active reservoir capacit capacityacre feet, materials used in storage dat Period of year during which storage will occur(Mo, Day)</li> <li>c. Proposed well diameter is 16inches; proposed depth of v <ul> <li>a. Time required for the completion of the works and applicatio is5_years.</li> <li>b. Estimated construction cost is \$_5,000</li></ul></li></ul>	ty am	acre feet; total reservoir inclusive. (MoDay) feet. the proposed beneficial use
6 7 3	<ul> <li>bacre feet per annum.</li> <li>Proposed diverting works: <ul> <li>a. Description of ditches, flumes, pumps, headgates, etcwell</li> </ul> </li> <li>b. Height of storage damfeet, active reservoir capacities capacityacre feet, materials used in storage date.</li> <li>b. Proposed well diameter is 16. inches; proposed depth of via Time required for the completion of the works and application is</li></ul>	ty	acre feet; total reservoir inclusive. feet. the proposed beneficial use Township head
6 7 3	<ul> <li>bacre feet per annum.</li> <li>Proposed diverting works: <ul> <li>a. Description of ditches, flumes, pumps, headgates, etcwell</li> </ul> </li> <li>b. Height of storage dam feet, active reservoir capacities capacityacre feet, materials used in storage date period of year during which storage will occur(Mo, Day)</li> <li>c. Proposed well diameter is 16. inches; proposed depth of via. Time required for the completion of the works and application isyears.</li> <li>b. Estimated construction cost is \$ 5,000</li> <li>Description of proposed uses: <ul> <li>a. If water is not for irrigation:</li> <li>(1) Give the place of use of water: 1/4 of 1/2 Range</li></ul></li></ul>	ty	acre feet; total reservoir inclusive. feet. the proposed beneficial use Township head
6 7 3	<ul> <li>bacre feet per annum.</li> <li>Proposed diverting works: <ul> <li>a. Description of ditches, flumes, pumps, headgates, etcwell</li> </ul> </li> <li>b. Height of storage damfeet, active reservoir capacitic capacityacre feet, materials used in storage date. Period of year during which storage will occur</li></ul>	ty	acre feet; total reservoir inclusive. inclusive. feet. the proposed beneficial use Township head.
6 7 8	<ul> <li>bacre feet per annum.</li> <li>Proposed diverting works: <ul> <li>a. Description of ditches, flumes, pumps, headgates, etcwell</li> </ul> </li> <li>b. Height of storage dam feet, active reservoir capacit capacityacre feet, materials used in storage dat Period of year during which storage will occur(Mo, Day)</li> <li>c. Proposed well diameter is 16. inches; proposed depth of v</li> <li>a. Time required for the completion of the works and application is</li></ul>	ty	acre feet; total reservoir inclusive. feet. the proposed beneficial use Township head
6 7 8	<ul> <li>bacre feet per annum.</li> <li>Proposed diverting works: <ul> <li>a. Description of ditches, flumes, pumps, headgates, etcwell</li> </ul> </li> <li>b. Height of storage damfeet, active reservoir capacit capacityacre feet, materials used in storage dat Period of year during which storage will occur(Mo, Day)</li> <li>c. Proposed well diameter is 16inches; proposed depth of v</li> <li>a. Time required for the completion of the works and applicatio is5_ years.</li> <li>b. Estimated construction cost is \$_5,0000</li> <li>Description of proposed uses: <ul> <li>a. If water is not for irrigation:</li> <li>(1) Give the place of use of water: 1/4 of 1/2 Range B.M.</li> <li>(2) Amount of power to be generated:hp under</li></ul></li></ul>	ty	acre feet; total reservoir inclusive. inclusive. feet. the proposed beneficial use Township head. 

45-1304

15	23E	9	NE <sup>1/4</sup>	NW1/4	SW1/4	SE1/4	NEV4	NW1/4	SW 1/4	SE <sup>1</sup> 4	NE <sup>1</sup> 4	NW14	5 W 1/4	St 4		1	1 1	5254 5-5-1	nol- cause feet
15	23E	9							1	ř i	20				1 1 0	î	1 )		
									*)					1	_40	40	land.		80
		12-00-00-0																	
			-	( and the second		(izerre)(i	a cale a		1		-					1			Ref. T.C.
											ieet s								
and a		11-71-0																	
											e								
					-			-								<u> </u>			
																	irrigat		
Ł	o. Who	owns	the la	ind to	be ir	rigate	ed or	place	of us	se Apr	plica	ant							· · · · · · · · · · · · · · · · · · ·
C	. If the	prope	rty is	owne	d by	a pe	rson c	other	than t	the a	pplica	ant, d	lescrit	oe th	e arı	range	ment	enab	ing the
	applic	ant to	таке	e inis :	riling														
								-											
																		1.00	· () · () · ()
10 R	Remarks																		
_																		*****	
-																			
_				-	-														
											<) - ++					0.0			
-	1.5.00 IV																		
2					1.2.17	-		-											
-																	-		
177																			
1					· · · · ·														
Site							6 mm 1												
T																			
-					-			er canac											
				*****							0(1)						1744 T. SAR		
12							1.000	+			an an an Ar		-						
-																			
						-													

\*\*\*

# b. If water is for irrigation, indicate acreage in each subdivision in the tabulation below:

i.

11. Map of proposed project: show clearly the proposed point of diversion, place of use, section number, township and range number.

	A N R,23	F	
T, IJs			
	Polnt of	Diversion	

Scale: 2 inches equal 1 mile

BE IT KNDWN that the undersigned hereby makes application for permit to appropriate the public waters of the State of Idaho as herein set forth.

Calini EGune

Proposed Priority 5/10/77 Received by QR Date 5-10-77 Time 10,30 MM Preliminary check by ADM Fee \$3522 \$3507 Receipted by Date 5-10-77 Publication prepared by SB Date 5/12/77 Published in South Idaho Press Publication dates 5/24 x 5/31/77 Publication approved m. Date 5/19/77 Priority reduced to \_\_\_\_\_ Reason Protests filed by: Copies of protests forwarded by\_\_\_\_ Hearing held by\_\_\_\_\_ Date\_ Recommended for approval denial by mls 10

### ACTION OF THE DIRECTOR, DEPARTMENT OF WATER RESOURCES

This is to certify that I have examined Application for Permit to appropriate the public waters of the State of Idaho No. <u>45-7304</u>, and said application is hereby <u>APPROVED</u>.


1. Approval of said application is subject to the following limitations and conditions:

- a. SUBJECT TO ALL PRIOR WATER RIGHTS.
- b. Proof of construction of works and application of water to beneficial use shall be submitted on or before \_\_\_\_\_June 1\_\_\_\_\_, 19\_82\_.
- c. Other: <u>A measuring device of a type approved by this Department shall be</u> permanently installed and maintained as part of the diverting works.

The rate of diversion of water for irrigation under this permit and all other water rights on the same land shall not exceed 0.02 cubic feet per second for each acre of land.

Witness my hand this \_\_\_\_\_ day of \_\_\_\_\_ June \_\_\_\_\_ 19\_77 .

Director





.

John V. Evans Governor

C. Stephen Allred Director

# STATE OF IDAHO DEPARTMENT OF WATER RESOURCES

1041 Blue Lakes Blvd. North Twin Falls, Idaho 83301 (208) 734-3578

December 14, 1982

Calvin C. Crane Rt. 3 Box 234 Burley, Idaho 83318

Re: Permit 45-7304

Dear Mr. Crane:

We acknowledge receipt of the affidavit submitted as proof of beneficial use for the above referenced permit.

Before a license can be issued, a field examination must be made by a representative of this Department. We cannot tell just when this examination will be made, but our examiner will try to contact you at the time he makes the examination so that you may show him the system.

Field examinations must be done while the system is in operation. For this reason we concentrate on irrigation permits during the summer months and do examinations on permits for other uses during the non-irrigating months.

If you have any questions regarding the field examination, please contact our office.

Sincerely,

Gary L. Funderburg Sr. Water REsource Agent

# BEFORE THE DEPARTMENT OF WATER RESOURCES

OF THE

# STATE OF IDAHO

- DEC 8 1982

IN THE MATTER OF PERMIT NO. 45-7304 IN THE THE NAME OF CALVIN CRANE Department of water Resources Southern District Office ORDER OF REINSTATEMENT

WHEREAS, the Department has issued the above-captioned permit with the condition that proof of construction of works and application of water to beneficial use be submitted on or before June 1, 1982; and,

)

WHEREAS, the Department has notified the permit holder by certified mail that proof was due and instructed the permit holder as to the steps to be taken to make said proof; and,

WHEREAS, the Department has notified the permit holder that the permit has lapsed for failure of the permit holder to submit proof of beneficial use; and,

WHEREAS, Section 42-218a of the <u>Idaho Code</u> provides that a permit may be reinstated upon a showing of reasonable cause within sixty days of the date of the notice of lapsing; and,

WHEREAS, the permit holder has provided a reasonable showing as to why said permit should be reinstated by submitting proof of beneficial use on June 7, 1982;

IT IS, THEREFORE, HEREBY ORDERED that Permit No. 45-7304 be REINSTATED and the priority advanced to May 16, 1977.

Dated this 8 day of December, 1982.

raylow J. Slew 2

L. GLEN SAXTON Chief, Operations Bureau

# BEFORE THE DEPARTMENT OF WATER RESOURCES

OF THE

# STATE OF IDAHO

DEC 8 1982

Department of Water Resource

IN THE MATTER OF PERMIT NO. 45-7304 IN THE THE NAME OF CALVIN CRANE

ORDER OF REINSTATEMENT

WHEREAS, the Department has issued the above-captioned permit with the condition that proof of construction of works and application of water to beneficial use be submitted on or before June 1, 1982; and,

WHEREAS, the Department has notified the permit holder by certified mail that proof was due and instructed the permit holder as to the steps to be taken to make said proof; and,

WHEREAS, the Department has notified the permit holder that the permit has lapsed for failure of the permit holder to submit proof of beneficial use; and,

WHEREAS, Section 42-218a of the <u>Idaho Code</u> provides that a permit may be reinstated upon a showing of reasonable cause within sixty days of the date of the notice of lapsing; and,

WHEREAS, the permit holder has provided a reasonable showing as to why said permit should be reinstated by submitting proof of beneficial use on June 7, 1982;

IT IS, THEREFORE, HEREBY ORDERED that Permit No. 45-7304 be REINSTATED and the priority advanced to May 16, 1977.

Dated this 8 day of December, 1982.

J. Slew Sayton

L. GLEN SAXTON Chief, Operations Bureau

# STATE OF IDAHO DEPARTMENT OF WATER RESOURCES LICENSING REPORT

Permit No.

#### 1. Measurement Calculations

a) Field Measurement Calculations (Include theoretical capacities and system capacity)

- b) Volume Calculations for Irrigation:
  - V<sub>LR</sub> = (Acres Irrigated) x (Irrigation Requirement) = \_\_\_\_\_ V<sub>D.R.</sub> = [Diversion Rate (cfs)] x (Days in Irrigation Season) x 1.9835 = \_\_\_\_\_ V = Smaller of V<sub>LR</sub> and V<sub>D.R.</sub> = \_\_\_\_\_
- c) Volume Calculations for Other Uses:

# 2. Overlap Review

- a) Other water rights with same place of use: \_\_\_\_\_
- b) Other water rights with same point of diversion: \_

c) Analysis:

# **RECOMMENDED AMOUNTS**

3.	Per	mit No.	Priorl	ty	Ап	nount	Ар	o. Date	Da	te Proo	f Submitt	ed	System Cap	acity
					1									
4.		t Holder:												
		ess:												
5.	Source: tributary to													
5.	Beneficial Use					Period of Use From To					Q (cfs)	ion Annual Volume V (afa)		
	<u></u>													
					— — A	llowable	e Maxii	nums:						
7.	Point	(s) of Dive	ersion:											
	No.	Govt. Lo	t ¼	1/4	1/4	Sec.		Тwp.		Rge.			County	
			_											
									-					
3.	Place	(s) of Use												
	Tw	p. Rge.	Sec.	NE 1/4	NE 1/4			1/4 SW1/4 SEI	/4 NE1/4	SW 1/			E 1/4 /4 SW1/4 SE1/4	Totals
		_		+			_							
	-	_												
												Tote	al Acres	
	L											1010		
9.	Reco	mmended	Conditio	ons/Re	emarks	s:				-				
									_	-				
										1				
	s									- 1				
Э.	Reco	mmended	Amendr	nents										
		hange P.D	. as refle	cted a	bove	🗆 Add	P.D. a	s reflec	ted ab	ove [	] None			
		-												
1.		niner's Sig												
		ked in Re												
		oved in St												
	whhi			5 5 y 🖿								_ 4.0		