Form 42-248/42-1409(6) Rev. 1/15

Water Right/Claim No.

### STATE OF IDAHO **DEPARTMENT OF WATER RESOURCES**



Leased to Water

Split?

### Notice of Change in Water Right Ownership

1. List the numbers of all water rights and/or adjudication claim records to be changed. If you only acquired a portion of the water right or adjudication claim, check "Yes" in the "Split?" column. If the water right is leased to the Water Supply Bank, check "Yes". If you are not sure if the water right is leased to the Water Supply Bank, see #6 of the instructions.

Water Right/Claim No.

Leased to Water

Supply Bank?

Split?

	Water Right Chilm No.	Spire:	Supply Bank?	Water regat/Center No.	Shutt	Supply Bank?					
	72-32E	Yes 🗌	Yes 🗌		Yes 🗌	Yes 🗌					
	72-2147B	Yes 🗌	Yes 🗌		Yes 🗌	Yes 🗌					
	72-2149H	Yes 🗌	Yes 🗌		Yes 🗌	Yes 🗌					
	72-4158	Yes 🗆	Yes 🗌		Yes 🗌	Yes 🗍					
		Yes 🗌	Yes 🗌		Yes 🗌	Yes □					
2.	Previous Owner's Name:		STRAND water right holder/cla	imant	7.						
3.	New Owner(s)/Claimant(s): KE Enten prices, L.L.C.										
	Now supports) as listed on the company of demand.										
	P.O. Box 377			1/4/11/5	<u> </u>	II. 8-312(					
	Mailing address	<b>3</b>	City	CHAIL'S D. 83226  City State ZIP  edstrand ecustortel. Net.  Email							
	208-940-1099 edstrand ecustertel. Net.  Telephone Email										
_	-										
<ul> <li>If the water rights and/or adjudication claims were split, how did the division occur?</li> <li>The water rights or claims were divided as specifically identified in a deed, contract, or other conveyance doc</li> </ul>											
				nned in a deed, contract, or							
5.	Date you acquired the water	rights and/or claim	ne listed above.	6-1-2020	(0) 01 000 000	·					
				wnership of a water right wil		•					
	completed <u>IRS Form W-9</u> for rights with multiple owners	or payment to be is must specify a de	sued to an owner. signated lessor, usi	revenue generated from any r A new owner for a water right ing a completed <u>Lessor Desig</u> , compensation for any rental	t under lease sl nation form. B	nall supply a W-9. Water eginning in the calendar					
7.	This form must be signed and submitted with the following REQUIRED items:  A copy of the conveyance document — warranty deed, quitclaim deed, court decree, contract of sale, etc. The conveyance document must include a legal description of the property or description of the water right(s) if no land is conveyed.  Plat map, survey map or aerial photograph which clearly shows the place of use and point of diversion for each water and/or claim listed above (if necessary to clarify division of water rights or complex property descriptions).  Filing fee (see instructions for further explanation):  \$\int \text{\$\frac{1}{2} - \frac{3}{3} \text{\$\infty}\$}\$										
	32 E										
	<ul> <li>\$100 per split water right.</li> <li>No fee is required for pending adjudication claims.</li> </ul>										
	☐ If water right(s) are lear	sed to the Water S	upply Bank AND ti	ere are multiple owners, a Les							
	☐ If water right(s) are lea IRS Form W-9.	sed to the Water S		dividual owner or designated le		plete, sign and submit an					
8.	Signature:	owner/claimant		E ENTERPINES, Pro	sident =	6/1/20					
	, ,	/ Owner/claimant	110	е, и аррисаоне	L	ate					
	Signature:	v owner/claimant	Test	e, if applicable		ate					
			110	ο <sup>ν</sup> τι αήλτισασιο	L	CIL.					
	IDWR Office Use Only: Receipted by	18	7-2020 Rece		Receip	t Amt					
	Active in the Water Supply Bank	x? Yes 🔲 No 🗹	If yes, forward	to the State Office for processing		received? Yes No					
	Name on W-9		_ Approved by	Processed by	Date Date	6-18-2020					

#### **QUITCLAIM DEED**

FOR VALUE RECEIVED, Eric Strand, a single man, the Grantor, does hereby convey, release, remise and forever quitclaim unto KE Enterprises, LLC, an Idaho limited liability company, the Grantee, whose address is P.O. Box 377, Challis, ID 83226, all of his right, title and interest in the following water rights 72-32E, 72-2147B, 72-2149H and 72-4158, which are or will be associated with the real property in Custer County, Idaho described on Exhibit A attached hereto.

TO HAVE AND TO HOLD the said water rights unto Grantees and their successors or assigns forever.

DATED: June 17, 2020.

**GRANTOR:** 

Eric Strand

STATE OF IDAHO

County of Ada

On this 11 day of June, 2020, before me, a Notary Public in and for the State of Idaho, personally appeared ERIC STRAND, known or identified to me to be the person whose name is subscribed to the within instrument and acknowledged to me that he executed the same.

IN WITNESS WHEREOF, I have hereunto set my hand and affixed my official seal the day and year first above written.

NOTARY PUBLIC for Idaho

Residing at WWW

My commission expires:

#### **EXHIBIT A**

#### **Property Description**

A parcel of land located in the E1/2NE1/4 of Section 20, T. 14 N., R. 19 E., Boise Merldian, Custer County, Idaho, more particularly described as follows.

BEGINNING at the 3.25 inch brass capped monument set by PLS 4107, marking the NE Corner of said Section 20, from which the 2.5 inch aluminum capped monument set by PLS 10344, marking the E 1/4 Corner of Section 20, bears, 5 00°02'16" E, 2640.25 feet, Basis Of Bearing of this description;

Thence along the easterly boundary of Section 20 and the easterly of the 79.74 acre parcel shown on Record Of Survey (R.O.S.) Instrument Number 237660, recorded in Custer County Records, \$ 00°02'16" E, 2591.38 feet, to a 5/8" rebar with a yellow plastic cap set by PLS 10344;

Thence, N 85°24'03" W, 200.99 feet, to a 5/8" rebar with a yellow plastic cap set by PLS 10344; Thence, N 53°23'59" W, 23.76 feet, to a 5/8" rebar with a yellow plastic cap set by PLS 10344; Thence, N 25°00'51" W, 32.41 feet, to a 5/8" rebar with a yellow plastic cap set by PLS 10344; Thence, N 21°07'23" W, 537.65 feet, to a 5/8" rebar with a yellow plastic cap set by PLS 10344; Thence, N 27°42'11" W, 240.68 feet, to a 5/8" rebar with a yellow plastic cap set by PLS 10344; Thence, N 37°57'52" W, 132.61 feet, to a 5/8" rebar with a yellow plastic cap set by PLS 10344; Thence, N 19°49'55" W, 88.39 feet, to a 5/8" rebar with a yellow plastic cap set by PLS 10344; Thence, N 14°20'38" E, 71.67 feet, to a 5/8" rebar with a yellow plastic cap set by PLS 10344; Thence, S 71°54'29" E, 168.69 feet, to a 5/8" rebar with a yellow plastic cap set by PLS 10344; Thence, N 16°00'15" W, 267.70 feet, to a 5/8" rebar with a yellow plastic cap set by PLS 10344; Thence, S 79°06'07" W, 65.86 feet, to a 5/8" rebar with a yellow plastic cap set by PLS 10344; Thence, S 30°18'47" W, 78.22 feet, to a 5/8" rebar with a yellow plastic cap set by PLS 10344; Thence, 5 16°00'11" W, 58.25 feet, to a 5/8" rebar with a yellow plastic cap set by PLS 10344; Thence, \$ 05°35'51" W, 142.62 feet, to a 5/8" rebar with a yellow plastic cap set by PLS 10344; Thence, S 19°42'33" E, 100.87 feet, to a 5/8" rebar with a yellow plastic cap set by PLS 10344; Thence, S 37°58'22" E, 140.88 feet, to a 5/8" rebar with a yellow plastic cap set by PLS 10344; Thence, S 27°19'48" E, 229.15 feet, to a 5/8" rebar with a yellow plastic cap set by PLS 10344; Thence, \$ 21°05'47" E, 228.65 feet, to a 5/8" rebar with a yellow plastic cap set by PLS 10344;

Thence, N 89°54'03" W, 948.32 feet, to a 5/8" rebar with a yellow plastic cap set by PLS 10344 marking a point on the westerly boundary of the E1/2NE1/4 of said Section 20 and a point on the westerly boundary of the parcel shown on said R.O.S.;

Thence along the westerly on said R.O.S, and E1/2NE1/4, N 00°04'45" W, 2235.75 feet, to a 5/8 inch rebar set by PLS 5080 marking the NW Corner of said E1/2NE1/4;

Thence along the northerly boundary of Section 20, N 89°12'06" E, 1321.78 feet, to the POINT OF BEGINNING.

Parcel Contains 68.94 Acres

RECEIVED

JUN 0 9 2020

DEPARTMENT OF WATER RESOURCES 258135

Custer County Req. of

Time 9:47 AM Date (0-5, 2021

Lura H. Baker, Clerk

Janue Vangner \$ 15.00

WHEN RECORDED RETURN TO:

THOMAS E. DVORAK GIVENS PURSLEY LLP PO BOX 2720 BOISE, IDAHO 83701

### **QUITCLAIM DEED**

FOR VALUE RECEIVED, Eric Strand, a single man, the Grantor, does hereby convey, release, remise and forever quitclaim unto KE Enterprises, LLC, an Idaho limited liability company, the Grantee, whose address is P.O. Box 377, Challis, ID 83226, all of his right, title and interest in the following described premises in Custer County, Idaho, to wit:

See Exhibit A attached hereto.

TO HAVE AND TO HOLD the said premises, with their appurtenances unto Grantees and their successors or assigns forever.

DATED: June 65, 2020.

**GRANTOR:** 

Eric Strand

STATE OF IDAHO

County of CUSTER )

On this 57 day of June, 2020, before me, a Notary Public in and for the State of Idaho, personally appeared ERIC STRAND, known or identified to me to be the person whose name is subscribed to the within instrument and acknowledged to me that he executed the same.

IN WITNESS WHEREOF, I have hereunto set my hand and affixed my official seal the day and year first above written.

NOTARY PUBLIC for Idaho

Residing at CHALLIT, IDOMO

My commission expires: 2U-23

RYAN E MILLICK

NOTARY PUBLIC - STATE OF IDAHO
COMMISSION NUMBER 20170561
MY COMMISSION EXPIRES 9-21-2023

258135

#### **EXHIBIT A**

### **Property Description**

A parcel of land located in the E1/2NE1/4 of Section 20, T. 14 N., R. 19 E., Boise Meridian, Custer County, Idaho, more particularly described as follows.

BEGINNING at the 3.25 inch brass capped monument set by PLS 4107, marking the NE Corner of said Section 20, from which the 2.5 inch aluminum capped monument set by PLS 10344, marking the E 1/4 Corner of Section 20, bears, 5 00°02'16" E, 2640.25 feet, Basis Of Bearing of this description;

Thence along the easterly boundary of Section 20 and the easterly of the 79.74 acre parcel shown on Record Of Survey (R.O.S.) Instrument Number 237660, recorded in Custer County Records, S 00°02'16" E, 2591.38 feet, to a 5/8" rebar with a yellow plastic cap set by PLS 10344;

Thence, N 85°24'03" W, 200.99 feet, to a 5/8" rebar with a yellow plastic cap set by PLS 10344; Thence, N 53°23'59" W, 23.76 feet, to a 5/8" rebar with a yellow plastic cap set by PLS 10344; Thence, N 25°00'51" W, 32.41 feet, to a 5/8" rebar with a yellow plastic cap set by PLS 10344; Thence, N 21°07'23" W, 537.65 feet, to a 5/8" rebar with a yellow plastic cap set by PLS 10344; Thence, N 27°42'11" W, 240.68 feet, to a 5/8" rebar with a yellow plastic cap set by PLS 10344; Thence, N 37°57'52" W, 132.61 feet, to a 5/8" rebar with a yellow plastic cap set by PLS 10344; Thence, N 19°49'55" W, 88.39 feet, to a 5/8" rebar with a vellow plastic cap set by PLS 10344; Thence, N 14°20'38" E, 71.67 feet, to a 5/8" rebar with a yellow plastic cap set by PLS 10344; Thence, S 71°54'29" E, 168.69 feet, to a 5/8" rebar with a yellow plastic cap set by PLS 10344; Thence, N 16°00'15" W, 267.70 feet, to a 5/8" rebar with a yellow plastic cap set by PLS 10344; Thence, S 79°06'07" W, 65.86 feet, to a 5/8" rebar with a yellow plastic cap set by PLS 10344; Thence, S 30°18'47" W, 78.22 feet, to a 5/8" rebar with a yellow plastic cap set by PLS 10344; Thence, \$ 16°00'11" W, 58.25 feet, to a 5/8" rebar with a yellow plastic cap set by PLS 10344; Thence, S 05°35'51" W, 142.62 feet, to a 5/8" rebar with a yellow plastic cap set by PLS 10344; Thence, S 19°42'33" E, 100.87 feet, to a 5/8" rebar with a yellow plastic cap set by PLS 10344; Thence, S 37°58'22" E, 140.88 feet, to a 5/8" rebar with a yellow plastic cap set by PLS 10344; Thence, S 27°19'48" E, 229.15 feet, to a 5/8" rebar with a yellow plastic cap set by PLS 10344; Thence, S 21°05'47" E, 228.65 feet, to a 5/8" rebar with a yellow plastic cap set by PLS 10344;

Thence, N 89°54′03″ W, 948.32 feet, to a 5/8″ rebar with a yellow plastic cap set by PLS 10344 marking a point on the westerly boundary of the E1/2NE1/4 of said Section 20 and a point on the westerly boundary of the parcel shown on said R.O.S.;

Thence along the westerly on said R.O.S. and E1/2NE1/4, N 00°04'45" W, 2235.75 feet, to a 5/8 inch rebar set by PLS 5080 marking the NW Corner of said E1/2NE1/4;

Thence along the northerly boundary of Section 20, N 89°12'06" E, 1321.78 feet, to the POINT OF BEGINNING.

Parcel Contains 68.94 Acres

JUN 0 9 2020

# State of Idaho Department of Water Resources

### Water Right

DEPARTMENT OF WATER RESOURCES


72-32E

**IRRIGATION** 

The map depicts the place of use for the water use listed above and point(s) of diversion of this right as currently derived from interpretations of the paper records and is used solely for illustrative purposes. Discrepancies between the computer representation and the permanent document file will be resolved in favor of the actual water right documents in the water right file.

	West		No.	NESA I	OWNEE	MESE	DEVASOR	MINESWAN	ECAUSE:	California APS	and the second	THE PERSON NAMED IN	
Class	1)	836S	decorate feath.	8,11500	50063	8998	B. (1947)	egen, <sup>6</sup>	6//62	STST	BURBU	A SIMW	SWEI
KIROF	Notes	ONTAR	(lete) pliviting		DIVACES	Maxis	00000000	DOTE GROW	DEXCENSE	000000	01007/150	ON MARKON	(MW)E
63)87	<b>SWITTE</b>	8/90/19	Lating passumer)	8800	8413	<b>SCHOOL</b>	<b>4000</b>	4300		<b>SANG</b>	<b>SXXION</b>	<b>810)(0</b>	ewill:
Mass		RIESE	horace.	DOCTORSSON	0.0000855	NIDSE -	DIEGOSTO	0.000	DECOME	DUSTR	1000	07.005557	0000815
8,340	<b>2053</b>	\$653	(Let-4	Saste	SXV83	8333	SWIEW	SIEW	6003	CESE	avav	898W	SWST
0170100	(100)3			Manne	(100))3	MAKE	PRESCRIPT	MINN	DOWNE	NONE	CERTICO	DEFENSE	DESTRIE
0/2007	exace 18	14400		SILW 1	<i>6</i> 37/13	SPIE		SING	<b>5</b> 0001	SECT	ewaw.	231W	SMILE
DTERSOR	((606)	DIBSE	Leaf-C Carolesco	(MESC)	Lete (113432)	Ledi (Mess	n/Krakkr	DEFENT	0.00003	Mess	OTOTERN)	NEW	DIWGS
GBSW	80083	8767	Let? process	SESW	<b>ERWS</b>	8.55	ENEW	835W	SWAG	MESE.	exex	CISW	Swar
DIEVEN	KAMB	QUENTS.	(MANAGE)	NEW		NENE	Cope Chickling	(MINKS)			VELEZEV	003000	CONVE
SCEARS	88AGE 24	85/6	(eta) pervitan	SELLOS C	80013 0	8313	SKNAN	SHIN	SWIE 16		600000	20W 21	SWIE
(Alessor	(000)	wise	фи <b>совий</b> [703 <b>2</b> 9	Mesw	(1008)	MOSE	((WSM)	MEEK	(0.083	01983	MEMI	9036507	OWE
SESW	8888	8763	(SIUSIA)	SIRSW	5W51	8 <b>9</b> 8E			ewse J Fireksyc	2000	EMSW Mrs. paks	enavo io ira oradi	EMSE led in derived
NEWS .	DESCRIPTION OF THE PERSON	DIEGE	80	In His	與發起	WEIE	श्रामुक्त	MENNY	nw)je	DEDE	UNAMO	MILEN	MONE

1.05



Date prested 6 2/2020

Point of Diversion
Place of Use Boundary

Townships

PLS Sections

Quarter Quarters



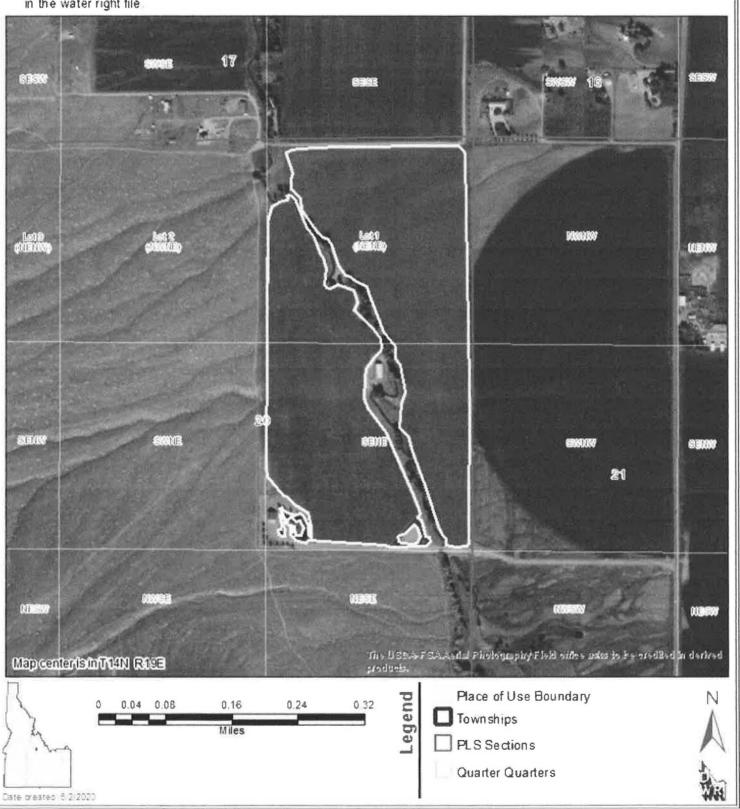
# State of Idaho Department of Water Resources

### Water Right

72-2147B

### IRRIGATION FROM STORAGE

The map depicts the place of use for the water use listed above and point(s) of diversion of this right as currently derived from interpretations of the paper records and is used solely for illustrative purposes. Discrepancies between the computer representation and the permanent document file will be resolved in favor of the actual water right documents in the water right file.



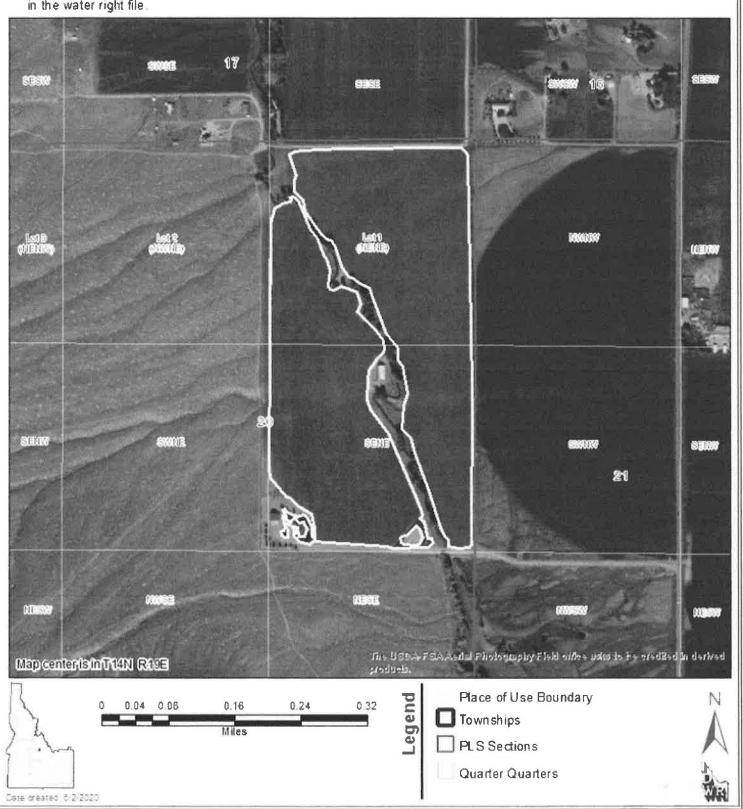
# State of Idaho Department of Water Resources

### Water Right

72-2149H

#### IRRIGATION FROM STORAGE

The map depicts the place of use for the water use listed above and point(s) of diversion of this right as currently derived from interpretations of the paper records and is used solely for illustrative purposes. Discrepancies between the computer representation and the permanent document file will be resolved in favor of the actual water right documents in the water right file.



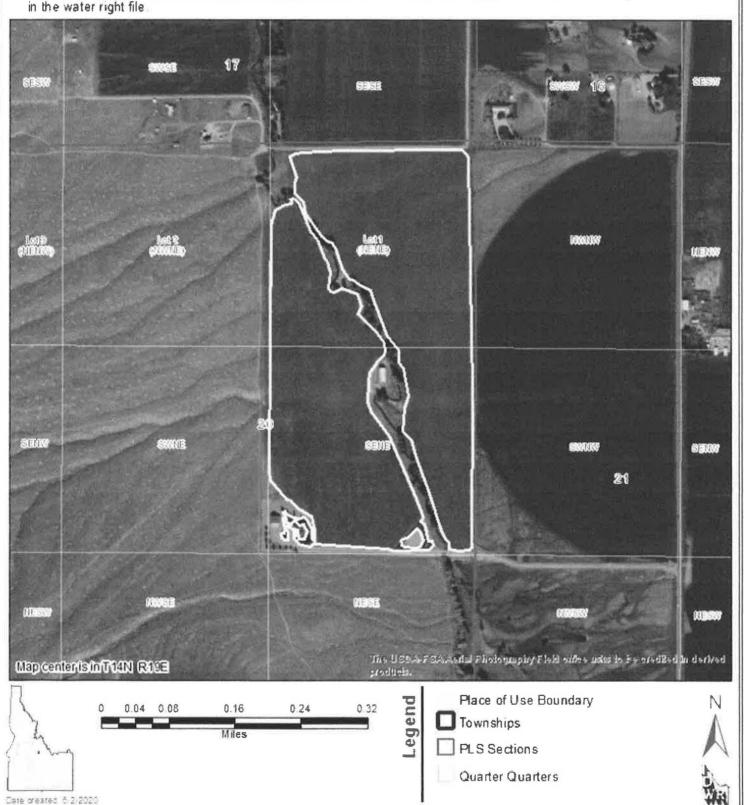
# State of Idaho Department of Water Resources

### Water Right

72-4158

### **IRRIGATION**

The map depicts the place of use for the water use listed above and point(s) of diversion of this right as currently derived from interpretations of the paper records and is used solely for illustrative purposes. Discrepancies between the computer representation and the permanent document file will be resolved in favor of the actual water right documents in the water right file.





# State of Idaho DEPARTMENT OF WATER RESOURCES

322 E FRONT ST STE 648 PO BOX 83720 • BOISE, ID 83720-0098

Phone: (208)287-4800 • Fax: (208)287-6700 • Website: www.idwr.idaho.gov

Brad Little Governor

Gary Spackman Director

June 18, 2020

KE ENTERPRISES, LLC PO BOX 377 CHALLIS ID 83226-0377

Re: Change in Ownership for Water Right No(s): 72-32E, 72-2147B, 72-2149H & 72-4158

Dear Water Right Holder(s):

The Department of Water Resources (Department) acknowledges the receipt of correspondence changing ownership of the above referenced water right(s) to you. The Department has modified its records and has enclosed a computer-generated report for you.

Updating the ownership record for a water right does not reconfirm the validity of the right. When processing a Notice of Change in Water Right Ownership, the Department does not review the history of water use to determine if the right has been forfeited or deliberately abandoned through five years or more of non-use. To read more about water right forfeiture, including how to protect a water right from forfeiture, please see Idaho Code §§ 42-222 and 42-223.

Please note, water right owners are required to report any change of water right ownership and any change of mailing address to the Department within 120 days of the change. Reporting forms are available from any office of the Department, or from the Department's website.

If you have any questions concerning the enclosed information, please contact me at (208) 287-4942.

Sincerely.

Jéan Hersiey

**Technical Records Specialist 2** 

Enclosure(s)

c: Water District No. 72A and 170

JUN 0 9 2020

DEPARTMENT OF WATER RESOURCES

### ERIC STRAND

P.O. Box 377 • Challis, Idaho 83226 (208) 940-1099

Alex:

Please, find enclosed

A check for \$100.0 for
the 4 water Rights.

Also, the maps, quickded

& Application.

THANK To for your
help & support.

Any questions, call me
at 208-940-1099.