6/17/2020

IDAHO DEPARTMENT OF WATER RESOURCES Proof Report

Water Permit 47-7415

Owner Type Current Owner Name and Address CARL S HANSEN

4865 N 700 E BUHL, ID 83316

סטווב,

WARREN E HANSEN

RT 3

BUHL, ID 83316

Status: Relinquished

Original Owner

Source

Tributary

Beneficial Use

From To

Diversion Rate

Volume

Source and Point(s) of Diversion

Place Of Use

Conditions of Approval:

Comments:

Dates and Other Information

Water District Number: TBD Mitigation Plan: False

Combined Use Limits

N/A

SubCase:

N/A

Water Supply Bank:

N/A



From: DWR60::JONES

11-JAN-1990 09:54:25.35

To: DWR03::LUKE

CC: JONES

Subj: DLE/CA APPS

ECKERT'S WATER RIGHT, 47-7228, FOR DLE FILING I-7401 WAS AMENDED IN '86 AND WE APPARENTLY HAVE THE ORIGINAL. I WILL SEND THE ORIGINAL TO YOU IF YOU LET ME KNOW THAT YOU WANT IT, OR WHERE TO ROUTE IT. PRESUMABLY THE BLM WILL BE CLASSINEXT.

HANSENS WATER RIGHT, 47-7415, FOR CAREY ACT FILING 47-CA-06, COVERS THIS SAME GROUND. CANCELLATION WILL PROBABLY BE THE FATE OF THIS APPLICATION IF THEY DON'T HAVE POSSESSORY INTEREST IN THE PLACE OF USE. SOUTHERN REGION HAD MISTAKE APPLICATION IS STILL IN OUR FILE.

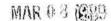
I WILL AWAIT WORD ON WHETHER YOU WANT THE ORIGINALS OF THE AMENDMENTS MADE ON THESE FILES, BEFORE TAKING ANY ACTION

DOUG JONES, SOUTHERN



FEB 24 1989

State of Idaho Department of Water Resources



Department of Wister Resources Southern Region Office

ASSIGNMENT OF PERMIT

Department of Water Resources

Jucher	W. COCION	14								
I,	34	Warren Hansen , here	by assign to <u>Carl S. Hansen</u>							
of	f Rt	. 3 Box 387, Buhl, ID 83316								
CHECK ONE		All my right, title, and interest to appropriate the public waters								
CHEC		The following described portion of my right, title, and interest in and to Pern No to appropriate the public waters of the State of Idaho.								
¥4.			emit being assigned by listing the acreage within int of diversion and the amount of water in cubic sion, or acre feet for storage)							
		A STATE OF THE STA								
M	lade this	day of Janua	19 89.							
	E B E	OVED	Warren of tansen Permit Holder							
	MAY 18	3 1989	Puth of Thomas en							
		Vater Resources egion Office	Spouse of Permit Holder							
S	tate of Id	Tabolaho) Box Elder) ss.	4							
		·	, 19 89 , personally							
a			ove instrument, who duly acknowledged to me							
ti	at he	(she) (they) executed the same.	3							
			Kinna C. Gardner							
	s e a l		Notary Public residing at Riverede, Utah							
M		ission expires:	The same of the sa							

DATE 7/6/89

FROM LA

TO Doug _

SUBJECT 47.7415

This mail have been advertised in after. This is a Carel het & the how was held Pending the applicant getting the to the land under the Catel Act. If he has Since gotan title from 84th by other memors we need verification. If he doesn't from title me must continue to hold.

SIGNATURE

CONVERSATION MEMORANDUM

(8)	NAME OF PARTY Delores Hilde DATE 12/8/89 EMPLOYEE DOUGLAS JONES FILE 47-2465
# ************************************	RE: Carey Act. by Hansen, Warrenov Cool
oRei	* BIM does not have record of a Carry Atlor Driling For land in 85 13E Sec 22 1/25W/4 by Han
	* BLM does have a DLE For E/2 NE/4 Sec 28 in the Hansen's Jone #18290
	* In telecon w/ Sharla: IDWR has record of Carey Act in Hansen name # 47-CA-06 (5)
	* Original App Filed 7/18/1977, Amended to include wastewater, 2/24/1989
	* 47-CA-06 Not Filed w/ BLM
(I	* This ground is in process of being classified "a vitable for Entry" under Elkin's DLE I7401 (WR'S 47-7228 & 47-8044)
	(wes 47-7228 4- 47-8044)
÷	
i i	

Form No. 202a 4/87

STATE OF IDAHO DEPARTMENT OF WATER RESOURCES

APPLICATION FOR PERMIT ANALYSIS SHEET

INITIAL REVIEW BY DATE 5/16/87 APPLICATION NUMBER 47-74/5
REQUIRED INFORMATION
Name (If applicant is a corporation or partnership, names must be provided for the director, officers, & other partners.) Address
Source (See USGS Quad for names of water sources) Point of Diversion (10 acres for spring, lot & block descriptions for subdivisions, local name, flow and/or volume) County
Quantity (flow and/or volume) Period of Use
Nature of proposed use (Include description of use.) Description of diverting works Time required for beneficial use of water
Place of use or acres irrigated
Signature (If applicant is corp. partnership, or minicipality, title of signator is required) Fee
YesNo* In form to receipt
ADDITIONAL INFORMATION
Overlapping place of use (Describe source & relationship to present application on the back.)
Overlapping point of diversion Yes No Field check required
Field check by No Field report attached
Yes No Critical groundwater area Yes Wo Groundwater management area
YesNo Send dam safety information
Yes No Send power requirement letter
Yes No Send fish farm requirement letter Yes No Power residency affidavit
Yes No Power efficiency form
YesNo Within trustwater boundary (If yes, attach trust water
<pre>supplementary analysis sheet.)</pre>
Yes No Diversion greater than 5 cfs or 500 acre ft. (If yes,
attach large diversion supplementary analysis sheet.) See reverse side for additional information
*REQUEST THE FOLLOWING ADDITIONAL INFORMATION FROM THE APPLICANT
Date Requested

PROCESSING		No In form for advertising No Statewide advertising No Fee amount, receipt date & No. recorded on application
SEND COPIE	S TO	Idaho Dept. of Health & Welfare Idaho Dept. of Fish & Game Idaho Dept. of Lands Adjudication Bureau Unit U.S. BLM U.S. Forest Service Water District Other
FINAL REGI	ONAL	PROCESSING REVIEW
Yes Yes	No	Affidavit of publication received Application published correctly. If not, record action taken.
YesYes	No	Publication dates & paper, recorded on application Protests received Final date for protest
Yes Yes Yes Yes Yes Yes Yes	No	Protests, dates, resolution of protest, recorded on application
Date o	f pri	ority recommended Date
STATE OFF	ICE R	EVIEW
Ву		See below for additional informationDate
ADDITIONAL	INFO	PRMATION Lications For Corona and a refer
	1 1	47-7365 (3.255) out of well
		in NESW Sect?

LOCAL PUBLIC INTE	REST Comments received from	1:
City County Reservations Project impacts/	Idaho Fish & Game Idaho Health & Welfare Division of Environment implications report	Irrigation District Canal Company Other
COMMENTS		

STATE OF IDAHO DEPARTMENT OF WATER RESOURCES Amended APPLICATION FOR PERMIT

To appropriate the public waters of the State of Idaho

1.	Name of applicant <u>Carl S. Hansen</u> Phone <u>543-6612</u>
	Post office address Rt. 3 Box 387, Buhl, ID 83316 Waste Water Sinks
2	Waste Water Source of water supply Groundwater which is a tributary of
3.	Location of point of diversion is1/4 ofSE1/4 ofNW1/4, Govt. Lot
	Sec. 27 Township 8S Range 13E B.M. Twin Falls County; additional
	points of diversion if any: NE날SW날 Sec. 27 T. 8S R. 13E
4.	Water will be used for the following purposes:
	Amount 1.6cfs for Irrigation purposes from Mar 15 to Nov 15 (both dates inclusive)
	Amount for purposes from to (both dates inclusive)
	Amount for purposes from to (both dates inclusive)
	Amount for purposes from to (both dates inclusive)
5.	Total quantity to be appropriated is (a) 1.6 and/or (b) acre feet per annum
6.	Proposed diverting works:
	a. Description of ditches, flumes, pumps, headgates, etc. Well & pump. Pump in existing wastewate
	pond. Common mainline to sprinklers
	b. Height of storage dam feet; active reservoir capacity acre-feet; total
	reservoir capacity acre-feet; period of year when water will be diverted to storage:
	to inclusive.
	c. Proposed well diameter is10_or12 inches; proposed depth of well is300 feet.
	d. Is ground water with a temperature of greater than 90°F being sought?
7.	Time required for the completion of the works and application of the water to the proposed beneficial use is
	three years (minimum 1 year).

	a. Hyd b. Stoo	-																	-
			_																
	d. Don																		
	e. Oth																		
	_																		
	_																		
9.	Descri	ption	of pla	ace o	f use:														
	a. If w	ater i	s for	irriga	tion,	indic	ate a	crea	ge in	each	subo	divisio	on in	the t	abula	ation	belov	v.	
	b. If w	ater i	s use	d for	othe	rpur	poses	s, pla	ce a s	symb	ol of	the u	se (<i>e</i> :	xamp	le: D	for D	omes	<i>tic</i>) in	the corres-
	pon	ding p	lace o	of use	belov	w. Se	e inst	tructio	ons fo	r sta	ndard	l syml	bols.						
_				- N11	≣1/4	_		NIV	N1/4			SV	V¹/4			SI	E1/4		
NΡ	RANGE	SEC.	NE1/4	NW1/4		SE1/4	NE¼		SW1/4	SE1/4	NE1/4			SE1/4	NE1/4	NW1/4		SE1/4	TOTALS
_	7.05	00									40	40							80
S	13E	22									40	40							
					S.														
											-								
											_								
_						L				1	1				_			1	
												Total	num	ber o	facre	es to b	oe irri	gated	80
10	. Descri																		
			None																
11	. a. Wh	o owr	ns the	prop	erty a	t the	point	of di	versi	on? =	II.								
																			nabling the
	G. II t	dicant	to m	okatl	wiie fili	na na	Car	ev A	ct f	ilin	ıg a	7,71100	iii, at	300111	,	J 4			
	ahl	nicarii	10 111	מאט נו	113 1111	iig.													
11	Roma	rke:	Appl	icat	ion	is b	eina	ame	nded	to	add	wast	e wa	ter	as a	a sou	ırce.	Th	is water i
1 4																			ater my la
																			s on my ca
	to w	hich	the	shar	es a	re d	pput	CCITO	11101	<u> </u>	ICC (TIC I	113 00			0,1			9 011 110

13. Map of proposed project: show clearly the proposed point of diversion, place of use, section number, township and range number.

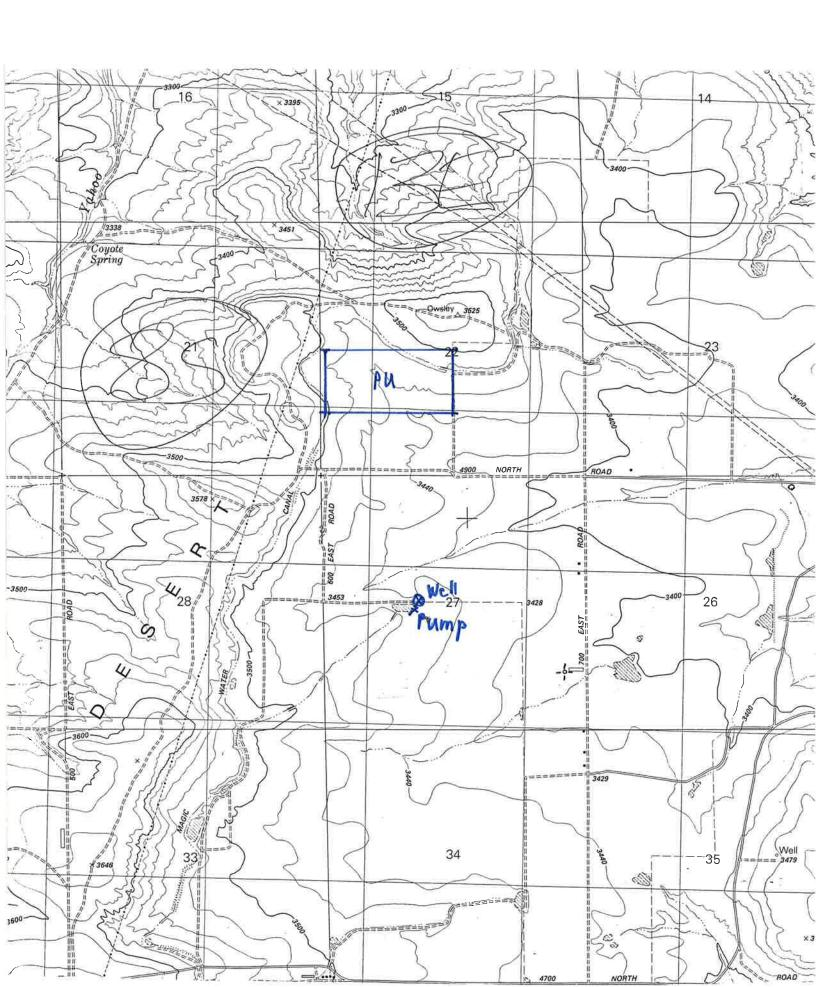
		$\overline{}$	 			 		
				Ā				
					 <u> </u>		 	

Scale: 2 inches equal 1 mile.

BE IT KNOWN that the undersigned hereby makes application for permit to appropriate the public waters of the State of Idaho as herein set forth.

(Applicant)

Received by JE Stanton Date 2/24/89 Time 500 Preliminary check by
Fee \$ 20.00 Receipted by # 5006382 Date 2/24/88
Fee \$ 2000 Receipted by TB # 5006382 Date 2/24/88 Publication prepared by M. Baldwin Date 5/15/89 Published in Times News Publication approved Llyd R Paye Date 6.22-89
ACTION OF THE DIRECTOR, DEPARTMENT OF WATER RESOURCES
This is to certify that I have examined Application for Permit to appropriate the public waters of the State of
Idaho No, and said application is hereby
1. Approval of said application is subject to the following limitations and conditions:
a. SUBJECT TO ALL PRIOR WATER RIGHTS.
b. Proof of construction of works and application of water to beneficial use shall be submitted on or before
, 19
c. The rate of diversion, if water is to be used for irrigation under this permit, when combined with all other water rights for the same land shall not exceed 0.02 cubic feet per second for each acre of land.
d. The water right acquired under this permit if for hydropower purposes shall be junior and subordinate to all rights to the use of water, other than hydropower, within the State of Idaho that are initiated later in time than the priority of this permit and shall not give rise to any right or claim against any future rights to the use of water, other than hydropower, within the State of Idaho initiated later in time than the priority of this permit.
e. Other:



State of Idaho Department of Water Resources

AMENDMENT ANALYSIS SHEET

INITIAL	REVIEW BY: DEL
Righ	t Number 47-7415 Applicant Hansen, Carl S.
Purp	ose of Amendment: 🗆 Change point of diversion. 💢 Add diversion point(s).
ļ	☐ Increase amount. ☐ Change place of use. ☐ Other
CHECK:	
	Description of amended point(s) of diversion.
D.V	Amount, nature and period of use. If increased, delay date of priority.
N/KARIN	Description of amended places of use. If expanded, delay date of priority.
lacktriangledown	Ownership of point of diversion and place of use.
✓/	Map.
ø/	Signature (must be permit holder).
V	Fee.
SZÍ.	Existing water rights from the same source, amended place of use.
₩ ,	Right number(s#7-2365
W	Yes □ No Should amendment be advertised?
	Yes No Should date of priority be delayed? If yes, to what date?
FINAL R	EGIONAL PROCESSING REVIEW:
	Affidavit of publication received.
	Amendment published correctly.
	Protests processed.
	Approve.
	Deny.
_	Conditions
	By Date
STATE C	OFFICE PROCESSING:
	Amendment correct and complete. By Date
	Approved copy sent to applicant and to Region. By Date

POINT OF DIVERSION AND STREAM INDEX INFORMATION

	TRACT	SEC TWP	RGE	gov't rediv. lot (R)	REACH	
		IDAHO ST	REAM CO	DE INDEX		
			• -			
SAN HELD THE RESERVED OF THE	TRACT	SEC TWP	RGE	gov't rediv. lot (R)	REACH	
				101 (h)		
		IDAHO ST	REAM CO	DE INDEX		
		·				_ •
	TRACT	SEC TWP	RGE	gov't rediv. lot (R)	REACH	
		IDAHO ST	REAM CO	DE INDEX		
*				*		
			10 mg 10	West of the State	a many to the second	
25	TRACT	SEC TWP	RGE	gov't rediv. lot (R)	REACH	.e
		IDAHO STE	REAM COD	E INDEX		
			•			
				62		
第三分的 经上海 计图像 也		THE PARTY OF THE P				· · · · · · · · · · · · · · · · · · ·
	TRACT	SEC TWP	RGE	gov't rediv. lot (R)	REACH	
		IDAHO ST	REAM CO	DE INDEX		
			• -			
					2	

15-May-1989

Times News P.O. Box 548 Twin Falls, ID 83301

Re: Amended Application for Permit No. 47-7415

Gentlemen:

Enclosed you will find a legal notice which we wish to have published once a week for two consecutive weekly issues of your newspaper. We have inserted the publication dates allowing ample time for you to submit us a galley proof for review before publication.

After sending us a galley proof, proceed with the publication on the dates we have inserted, assuming the notice is correct. If we have any corrections, we will notify you before the first publication. If you cannot publish the notice on the proposed dates, please contact us immediately.

In order to receive payment, an affidavit of publication must be submitted to the Department along with the publication bill.

Very truly yours,

Mary Baldwin Secretary/Office Coordinator

Enclosure

NOTICE OF AMENDED APPLICATION FOR WATER PERMIT

Notice is hereby given that the following application for permit to appropriate the public waters of the State of Idaho has been amended as follows:

47-7415

Carl S. Hansen Rt. 3 Box 387 Buhl, ID 83316

White the comment of the

Date Amended: 2/24/89

Source: Groundwater

Waste Water Tributary to Sinks

Diversion Pt: SE1/4NW1/4, S27, T8S, R13E; NE1/4SW1/4, S27, T8S, R13E; Twin Falls County.

Use: Irrigation (1.6 cfs)

In: 80 acres within N1/2SW1/4, S22, T8S, R13E.

The permit (s) will be subject to all prior water rights. Protests must be filed with the Director, Dept. of Water Resources, Southern Region, 2148 Fourth Avenue East., Twin Falls, ID 83301 on or before June 12, 1989.

R. Keith Higginson, Director

Published in Times News on 5/25 & 6/1/89.

NOTICE OF AMENDED
APPLICATION FOR
WATER PERMIT
Notice is hereby given that the following application for permit to appropriate the public waters of the State of Idaho has been amended as follows:
47-7415
CARL S. HANSEN
Rt. 3 Box 387
Buhl, ID 83316
Date Amended: 2/24/1989
Source: Groundwater
Waste Water Tributary to Sinks
Diversion Pt. SE'/ANW'/A
S27, T8S, R13E; NE'/ASW'/A, S27, T8S, R13E; Twin Falls County.
Use: Irrigation (1.6 cfs)
In: 80 acres within N'/2SW'/A, S22, T8S, R13E.
The permit (s) will be subject to all prior water rights. Protests must be filed with the Director, Dept. of Water Resources, Southern Region, 2148
Fourth Avenue East, Twin Falls, ID 83301 on or before June 12, 1989.
R. Keith Higginson Director
PUBLISH: Thursday, May 25 and June 1, 1989.

	Affidavit of Publication STATE OF IDAHO COUNTY OF TWIN FALLS SS.	Nº	19887
	and say that I am of the TIME Twin Falls, Idaho, and do solemnly swear that a copy of the reclipping attached, was published in the regular and entire issue	otice of advertise	shed daily, at
OK	any supplement thereof, for Two consecutive C	eleles.	
flog	and ending with the issue dated and ending with the issue dated Ocene		19 <u>39</u> , 19 <u>39</u> .
P33-80	And I do further certify that said newspaper is a consolidation, effective Evening Times, published theretofore daily except Sunday, and the Twin Falls I cept Monday, both of which newspapers prior to consolidation had been published county continuously and uninterruptedly during a period of more than twelve on NEWS, since such consolidation, has been published as a daily newspaper exception which time said newspaper began daily publication under said name in said uninterruptedly. And I further certify that pursuant to Section 60-108 Idaho Code, Thursd as the day on which legal notice by law or by order of any court of competent j to be published weekly, will be published; and that at the head of the editorial cand in each issue thereof, Thursday is announced as the day on which said legal notice by the content of the editorial cand in each issue thereof, Thursday is announced as the day on which said legal notice the candidate of the editorial candidate.	News, published there hed under said name consecutive months, a sept Saturday, until 3 d city and county county of each week has urisdiction within the folumn of said combination of said combiners.	etofore daily ex- s in said city and nd said TIMES- fuly 31, 1978, at ontinuously and been designated e state of Idaho, ned newspapers,
	STATE OF IDAHO COUNTY OF TWIN FALLS On this day of in a Notary Public, personally appeared known or identified to me to be the person whose name subscribed to the with duly sworn, declared that the statements therein are true, and acknowledged Notary Public for Idaho Residing at Talk	in instrument, and b	before me, peing by me first ted the same.

My commission expires:

5/19/94



ews/Leamil saft

P.O. Box 548 • Twin Falls, Id. 83303-0548

June 20, 1989

Idaho Water Resources 2148 4th Ave East Twin Falls ID 83301

REGEIVED

JUN 21 1989

Department of Water Resources

Southern Region Office

RIGHT #47-7415

Two Times

May 25, 1989, 36 lines @ .36- - -\$12.96 June 1, 1989, 36 lines @ .28- - -\$10.08

TOTAL DUE

\$23.04

INVOICE 19887



NEE CET WED

ACE PTG.

15-May-1989

Carl S. Hansen Rt. 3 Box 387 Buhl, ID 83316

Re: Amended Application for Permit No. 47-7415

Dear Mr. Hansen:

The Department of Water Resources acknowledges receipt of your amended application for permit.

This office will be advertising the application in the Times News on 5/25 & 6/1/89. A period of ten days following the second publication will be allowed for the submittal of protests.

If the application is protested you will be sent a copy of the protest. The protest must be resolved before the application is approved or denied. If the protest is not resolved voluntarily, this Department will conduct a conference and/or hearing on the matter.

If the application is not protested, it will be forwarded to our State Office in about five weeks. State office personnel will conduct a complete review prior to final processing of the application and will notify you of the outcome of this review. A typical processing time for an unprotested application is about eight weeks.

Please feel free to contact this office if you have any questions regarding this procedure.

Very truly yours,

Douglas Jones, E. I. T. Water Resources Engineer

DJ:MB



FEB 24 1989

State of Idaho

Department of Water Resources

Department of Water Resources Southern Region Office

ASSIGNMENT OF PERMIT

I,		<u>Warren Hansen</u> , here b	y assign to	Carl S. Hansen								
of	R+	. 3 Box 387, Buhl, ID 83316	3	2"								
-		Addı	ress									
[-]			Applicat	ion for								
CHECK ONE		All my right, title, and interest										
0		to appropriate the public waters	of the State of	Idaho.								
CK		The state of the s										
图				itle, and interest in and to Permit								
CE		No to approp	riate the publi	c waters of the State of Idaho.								
		Describe that portion of the per	mit being assi	gned by listing the acreage within								
		each 40 acre subdivision, the poi	nt of diversio	n and the amount of water in cubic								
		feet per second for direct divers										
		- ·										
												
		· ·	€ 1									
	12			The state of the s								
			×									
		\wedge										
M	ade this	_ 4 day of Janua	MI	, 19 <u>89</u> .								
	20,			011								
		, ·	all and	8660000								
			Narre	not among								
			Permit Holde	er '								
-												
			\sim	• 1 ()								
			/ (the S. Hansen								
			Spouse of Per	rmit Holder								
			300									
100	/	17.1										
St	ate of #	dohe \	4									
Di	ate or a	P e 1 1 , 88.	1	· ·								
C	ounty of	Box Elder) BB.	€01									
			~~	, 19 <u>89</u> , personally								
-		before me the signer(s) of the ab	ove metrumer	it, who duly acknowledged to me								
th	at he	(she) (they) executed the same.	2 0									
		an T	14.	PMI								
		-	Henona	C. Gardner								
8	eal		Notary Publi	c residing at								
+500			Rice	de, Utal								
	50		- Jane	- 1 51 5000								
M	ly comn	nission expires:										
	2	- Q A										

Identification No.,	
Application No	47-7415

STATE OF IDAHO DEPARTMENT OF WATER RESOURCES

APPLICATION FOR PERMIT

To Appropriate the Public Waters of the State of Idaho
(TYPE OR PRINT IN INK)

2. Source of water supply Groundwater which is a tributary of	ז	Name of applicant Warren Hawsen Phone: 543-6612	
2. Source of water supply Groundwater which is a tributary of Range 13 E B.M. Twin Falls County; additional points of diversion if any: b. If water is not consumed, it will be discharged into at a point in of W of Section Township Range B.M. 4. Water will be used for the following purposes: Amount for purpose from March 5 to Walls (both dates inclusing the section purpose from to township to township to township to township to township to the place of water annual purpose from township to township to township township to township to township township township township to township township to township t	١.	post office address Rt-#3 Bubl. Idaho 83316	
3. a. Location of point of diversion is NE	^	Source of water supply Ground water which is a tributary of	
b. If water is not consumed, it will be discharged into	۷. م	Source of water supply	b
b. If water is not consumed, it will be discharged into	J.	a. Location of point of diversion is	
of		Range 132 B.M. 10110 Taris Coomy, additional points of diversion well,	
of			
of		he life water is not consumed it will be discharged into	_ 1/4
4. Water will be used for the following purposes: Amount Locate for Text action purpose from March 15 to Nouls (both dates inclusing the server per annum) purpose from to both dates inclusing for the following purpose from to both dates inclusing for the server per annum purpose from to to both dates inclusing for the server per annum purpose from to to to the dates inclusing for the server per annum purpose from to to to the dates inclusing for the server per annum to to the dates inclusing for the server per annum. 5. Total quantity to be appropriated: a. Locate feet per second and/or be acre feet per annum. 6. Proposed diverting works: a. Description of ditches, flumes, pumps, headgates, etc. Locate per per per per per per per per per pe		b. If water is not consumed, if will be districted into	
Amount Lie CSS for Enrication purpose from March 15 to Noul 5 (both dates inclusing Amount Count Count of Count	,		
Amount for purpose from 10 (discrete feet per annum)	4.	water will be used for the following purposes: March 15 to March 5 (both dates inclus	ive)
Amount		(cfs or acre-feet per annum)	ive)
cubic feet per second and/or b acre feet per annum. 6. Proposed diverting works: a. Description of ditches, flumes, pumps, headgates, etc Pump and b. Height of storage dam feet, active reservoir capacity acre feet; total reserv capacity acre feet, materials used in storage dam: Period of year during which storage will occur to		Amount for purpose from to (boin dates meles	140)
cubic feet per second and/or b acre feet per annum. 6. Proposed diverting works: a. Description of ditches, flumes, pumps, headgates, etc Pump and b. Height of storage dam feet, active reservoir capacity acre feet; total reserv capacity acre feet, materials used in storage dam: Period of year during which storage will occur to		Amountforpurpose fromtotototo in dates inclus	100)
b acre feet per annum. 6. Proposed diverting works: a. Description of ditches, flumes, pumps, headgates, etc Dump and Sprinkley System b. Height of storage dam feet, active reservoir capacity acre feet; total reserv capacity acre feet, materials used in storage dam: to inclusice. Period of year during which storage will occur (Mo. Day) to	5.	Total quantity to be appropriated:	
b. Height of storage dam		acubic feet per second and/or	
b. Height of storage damfeet, active reservoir capacity acre feet; total reserv capacity acre feet, materials used in storage dam: Period of year during which storage will occur to		b acre feet per annum.	
b. Height of storage dam	6.	Proposed diverting works:	
b. Height of storage dam		a. Description of ditches, flumes, pumps, headgates, etc. Well, Yump and	-
b. Height of storage dam		Sprinkler System	
Period of year during which storage will occur			
Period of year during which storage will occur			
Period of year during which storage will occur		b. Height of storage damfeet, active reservoir capacityacre feet; total reservoir	voir
Period of year during which storage will occur			
c. Proposed well diameter is 20 inches; proposed depth of well is 300 feet. 7. a. Time required for the completion of the works and application of the water to the proposed beneficial is 5 years. b. Estimated construction cost is \$ 8,000. 8. Description of proposed uses: a. If water is not for irrigation: (1) Give the place of use of water: 1/4 of 1/4 of Section 1/4 of Sect			
7. a. Time required for the completion of the works and application of the water to the proposed beneficial is		c. Proposed well diameter is 20 inches; proposed depth of well is 300 feet.	
is	7		use
b. Estimated construction cost is \$\textit{8,000}\$. 8. Description of proposed uses: a. If water is not for irrigation: (1) Give the place of use of water:	, .		
8. Description of proposed uses: a. If water is not for irrigation: (1) Give the place of use of water:		120 071	
a. If water is not for irrigation: (1) Give the place of use of water:	0		
(1) Give the place of use of water:	٥.		
Range B.M. (2) Amount of power to be generated: hp under feet of head. (3) List number of each kind of livestock to be watered, or number of families to supplied with domestic water,			
(2) Amount of power to be generated:			
(3) List number of each kind of livestock to be watered			
(4) Name of municipality to be served, or number of families to supplied with domestic water		(2) Amount of power to be generated:hp underteet of nead.	
supplied with domestic water		(3) List number of each kind of livestock to be watered	
supplied with domestic water		(4) Never of supplied by to be sorved or number of families to	be
(5) It water is to be used for other purposes describe:			
		(5) It water is to be used for other purposes describe:	-

b. If water is for irrigation, indicate acreage in each subdivision in the tabulation below:

NE1/4 NW1/4 SW1/4 SE1/4 NE1/4 NW1/4 SW1/4 SE1/4

NE1/4

TWP.

RANGE

SEC

NW1/4

SE1/4

NE1/4 NW1/4 SW1/4 SE1/4

TOTALS

SW1/4

NE1/4 NW1/4 SW1/4 SE1/4

		-	 				-			-	1				-	T .	+	†	00
S.	13£	22									40	40							80
																-	-	-	
											1								
		1				-			-	-	-		-		-	-	-	-	
																1			
		-					-										1		
									10										-
															1.5				
															-		-	-	
															Ì	1			
-		-								-	İ					1			
																			20
											Tota	al nun	nber	of ac	res to	o be	irriga	ted	80
												- 1	.1	ı	l				
	c. Desc	ribe an	y othe	er wa	ter rig	ghts u	sed f	or the	e sam	e pur	poses	as d	escrib	ed a	bove.				
	199									1	00	1.	:11						
9.	a. Who	owns	the p	ropert	y at t	the p	oint c	of div	ersior	1	150	LCA	NT						
	b. Who	owns	the la	nd to	be ir	rigate	ed or	place	of us	se_L	56	M							
													lescrit	ne th	ne ar	range	ment	enab	ling the
	C. 11 1111	e brobe	erry is	OWITE	a by	a pc	0.0		Λ.	-L	1 /	•				,			
	laga	icant to	make	this	filing.	_ (HK	EL	HC	τ_{-}	1-11	NO							
	10				Ū							-							
																	_		
																		- V	
					-			_	_			_	_	_					
10.	Remark	s																	
												19							
		-	_																
	-																		
	-													-			_		
2																			
	-																		
- 5																			
11 8																			
11 8	•																		
1 8 9																			
1 8 1 8																			
5 1 8 8																			
1 8 9																			

11. Map of proposed project: show clearly the proposed point of diversion, place of use, section number, township and range number. Sec 22 point of Diversion

Scale: 2 inches equal 1 mile

BE IT KNOWN that the undersigned hereby makes application for permit to appropriate the public waters of the State of Idaho as herein set forth. Marrin Effanten

	Received by B Date	1 1 11 22		
			3:00 pwi	
	Preliminary check by Dh		000 - 985	
	Receipted by Date	Y /	*	
1 100	Publication prepared by	In Date 7/27/	77	
	Published in Jimes			
	Publication dates8/4			
	Publication approved):	
Sinterior I to - A	Priority reduced to			
(2.5)	Priority reduced to	Reason		
				4
			4-4-4-4	
	Protests filed by:			
	Copies of protests forward	ded by		
	Hearing held by		17	
	Recommended for appro	_	y /s	
	Recommended for appro	oval denial by Z	70.5	
				165
٨٥٦	FION OF THE DIRECTOR, DE		TED DECOLIDATE	
70	HOIVOI THE BILLETON, BE	I AITIMEIT OF WA	TETT NESCOTIONS	
This is to certify the	at I have examined Applicatio	n for Permit to appro	priate the public wate	rs of the State of
	, and said application is he			
2. 2.	d application is subject to the			
, pprove of		Total Williams	dia conditions.	
a. SUBJECT TO	ALL PRIOR WATER RIGHTS.		10	
b. Proof of cons	struction of works and applica	ation of water to be	neficial use shall be	submitted on or
before	, 19			
c. Other:				
			*	
14				
1				
2. Denial of said ag	oplication is for the following	reasons:	3	
·	7 7			
	<u> </u>		8 3	
Witness my hand thi	s day of	19_	 •	
	e.		Pirector	G.

APPLICATION FOR TEMPORARY WITHDRAWAL

We the undersigned request temporary withdrawal of 80 acres of desert land which joins a farm already owned by us. This land has been personally examined and has been found to be nonmineral. The records in Boise have been checked and this land has been found to be within the public domain. Legal description and maps are attached.

We plan to finance the development of this land with money from the \$400,000 equity which we have in the adjoining property.

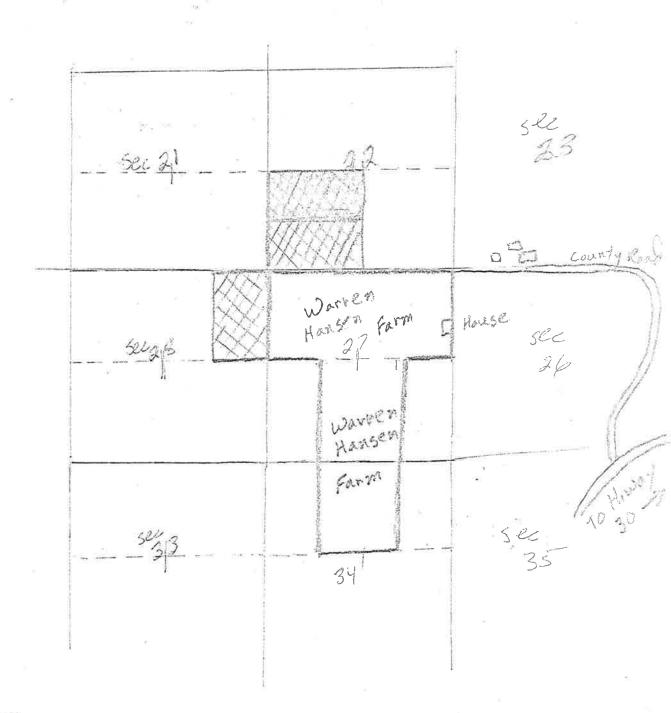
The guaranteed deposit of \$250.00 was sent in with a previous application. We are making a joint application in order to obtain a more feasible economic unit.

Warren E. Hansen

Ruth S. Hansen Rt. 3, box 286 Buhl, Idaho 83316

MAP OF LAND APPLIED FOR

This 80 Acre of land is the north \$\frac{1}{2}\$ of the southwest \$\frac{1}{2}\$ of section 22 township 8 south range 13 east.





ground applied for by Warren and Ruth Hansen ground applied for in this application.

August 24, 1977

Fir. Warren Hansen Route #3 Buhl, ID 83316

Re: Application for Permit No. 47-7415

Dear Mr. Hansen:

Please be advised that notice of your application for permit has been published and that no protests against the application were received.

However, since the application is filed in connection with a Carey Act project, no further action will be taken until such time as the temporary withdrawal is approved by BLM and the feasibility of the project is determined by approved studies. When this determination is made, the Director may or may not request segregation of the lands from the Eureau of Land Management and at that time will take final action on your application.

Very truly yours,

Michael L. Steele Southern Region Supervisor

MLS:sm

cc: Bureau of Land Management

bc: Engineering Bureau State Office - IDWR