## BEFORE THE DEPARTMENT OF WATER RESOURCES OF THE STATE OF IDAHO

IN THE MATTER OF APPLICATION FOR TEMPORARY CHANGE OF A WATER RIGHT NOS.: 34-2377	)	ORDER AUTHORIZING TEMPORARY CHANGE
	3	<u>TC-34-173</u>

WHEREAS, a drought emergency has been declared for Butte County to allow administrative actions to lessen the severe impacts of the drought conditions in the county; and

WHEREAS, section 42-222A, Idaho Code, provides that upon declaration of a drought emergency, the director of the Department of Water Resources ("Department") is authorized to allow temporary changes in the point of diversion, the place of use, and the purposes of use for valid existing water rights or temporary exchanges of water authorized under water rights when the director determines that such changes can be accomplished in accordance with the provisions of section 42-222A, Idaho Code; and

WHEREAS, on June 16, 2020, Brett Williams submitted the attached temporary change application TC-34-173 to the Department; and

WHEREAS, the Department has reviewed the application and has determined the application can be approved with certain conditions;

#### **ORDER**

IT IS HEREBY ORDERED that the application is APPROVED subject to the following conditions:

- 1. Diversion and use of the portion of right no. 34-2377 included in this application is authorized only at the place of use described on the application.
- 2. This temporary change approval may only be used to provide a replacement water supply to lands or other uses that normally have a full water supply, except for the drought conditions. This temporary change approval may not be used to provide water for new development or to allow expansion of the use of water under existing water rights.
- 3. This temporary change approval does not authorize construction of a new well as a point of diversion.
- 4. The applicant assumes all risk of curtailment or mitigation should the diversion and use of water under the temporary change approval cause injury to other water rights, constitute an enlargement in use of the original right, be inconsistent with the conservation of water resources within the state of Idaho, or not be in the local public interest.

# ORDER AUTHORIZING TEMPORARY CHANGE

#### TC-34-173

- 5. Rights 34-2377, 34-486A, and 34-889 when combined shall not exceed a total diversion rate of 2.04 cfs and the irrigation of 78 acres.
- 6. This temporary approval does not authorize the use of diversion works or a delivery system owned by or managed by a corporation or an irrigation district without the written consent of such corporation or irrigation district.
- 7. The applicants agree to hold the director and the state of Idaho harmless from all liability on account of the diversion and use of water under this temporary change approval.
- 8. This temporary change does not grant any right-of-way or easement to use the diversion works or conveyance works of another person or entity.
- 9. The Watermaster of Water District No. 34 is authorized to administer the temporary change approval.
- 10. This temporary change approval expires on October 31, 2020 unless rescinded or extended by the director. Thereafter, the water rights shall revert to the point of diversion, place of use, and nature of use existing prior to the temporary change approval.

DATED this 18th day of June, 2020.

**James Cefalo** 

Eastern Regional Manager

## STATE OF IDAHO DEPARTMENT OF WATER RESOURCES

RECEIVED JUN 16 2020

Department of Water Resources Eastern Region

## **TEMPORARY CHANGE APPLICATION**

TC-34-173

(To change point of diversion, place of use, or purpose of use of a water right upon declaration of a drought emergency in accordance with Section 42-222A, Idaho Code.)

	ne of A <sub>l</sub>						W	111	MA	15			A		Phone	20	8-5	89-	1324
Mai	ling Add	dress_	30	160	N	- 7	358	0 V	J	me	oche	Jo	1 8	3253	Email				
A. F	PURPO	SE OF	TRA	NSFEF	₹														
ŕ		hange hange					Add Oth		sion po	int(s)		⊠ Cł	nange	place	of use	)			
2	2. Desc	ribe th	e prop	e AC	change U	e(s) ar	tev	olain th	e reas	on(s)	they a	re nee	ded	J.J.	lov	e.	Co	-NO	27
В. [	ESCR	PTION	OF F	RIGHT	(S) OF	R POR	RTION	THER	REOF,	AFTE	R THI	E REQ	UEST	ED C	HANG	E			
1	1. Right Number Price					riority			mount	mount Nature of Us			Use			Peri			
	34-23	377 7/22/1960												4/01	to 10/31				
	8																		
	·-		-	-2 5-				e e		_ ,				-			_ to		
	ē			_													_ to		-
	Total a						ed <u>U.</u>		cub	ic fee	t per s	second	l and/d	οr <u>37</u>		acı	re-fee	t per a	nnum
	Source Point(s			ound \	Water							/ to							
4.				n: t <sub>1/4</sub>	T	_	_					/ to	Sour				Loc	al nam	e or
4.	Point(s	s) of di	versio	n: t <sub>1/4</sub>	T	_	_					/ to					Loc		e or
4.	Point(s	s) of di	versio	n: t <sub>1/4</sub>	T	_	_					/ to					Loc	al nam	e or
4.	Point(s	s) of di	versio	n: t <sub>1/4</sub>	T	_	_					/ to					Loc	al nam	e or
4. Twp	Point(s	Sec	Gov Lot	n:	1/4	_	_					, to					Loc	al nam	e or
4. Twp	Point(s	Sec	Gov Lot	n: t 1/4	f use:	_	_	C	county				Sour				Loc taç	al nam	e or
4. Twp 5.	Point(s	Sec	Gov Lot	n: t 1/4  blace o	1/4 f use:	1/4		NV	County	tri	butary	sw	Sour	ce		SE	Loc taç	al nam g numb	e or per
4. Twp  5.	Rge  Lands	Sec Sec	Gov Lot	n: t 1/4	f use:	_	_	C	county				Sour				Loc taç	al namg numb	e or per Acre Totals
4. Twp  5.	Rge  Lands	Sec Sec	Gov Lot	n: t 1/4  blace o	1/4 f use:	1/4		NV	County	tri	butary	sw	Sour	ce		SE	Loc taç	al nam g numb	e or per
4. Twp	Rge  Lands	Sec Sec	Gov Lot	n: t 1/4  blace o	1/4 f use:	1/4		NV	County	tri	butary	sw	Sour	ce		SE	Loc taç	al namg numb	e or per Acre Totals

6. G	eneral Information;
a.	Who owns the water right to be changed? Dan Mc Intosh
b.	Describe the arrangement allowing use of the right
	Change rights to Brett Williams
C.	Describe the affect on the land now irrigated if the change is approved pursuant to this application:
	Not Irrigatery corners Due to using
	Not Irrigatern corners due to using
d.	Has the water right sought to be transferred been used this year? 🛛 Yes 🗌 No If yes, explain.
	Absent the changes, how would the right be used for the remainder of the year?
	Describe other water rights used for the same purpose. BLRI WATER FIGHTS  Remarks: LANDI MAY BE CUT OFF DUTING WATER
f.	Describe other water rights used for the same purpose. BLRI WATER FIGHTS
g.	Remarks: <u>CANDI</u> may be cut off During water
	<u> Season</u>
l bosobii	
nereby change	assume all risk in accordance with Section 42-222A, Idaho Code, and assert that no one will be injured by such and that the change does not constitute an enlargement in use of the original right. The information contained in
this app	lication is true to the best of my knowledge. I understand that any willful misrepresentations made in this
	on may result in voiding its approval.
D	e of Applicant Date
Signatur	e of Applicant Date
	FOR DEPARTMENT USE ONLY
Received	by Ca the Date 6/16/2020 \$50 fee receipted by CA the Receipt No. E046 623
	end: approve deny Watermaster recommendation
	ACTION OF THE DIRECTOR, DEPARTMENT OF WATER RESOURCES
-	This is to certify that I have examined Temporary Change Application No, and said
	on is hereby, subject to the following limitations and conditions:
<b>арр</b> поин	, subject to the following infiltrations and conditions.
	See attached order
	o co vi nerea o de
_	
Tempora	ry Change Expiriation Date
	ry Change Expiriation Date

# IDAHO DEPARTMENT OF WATER RESOURCES Proof Report

#### Water Right 34-2377

Owner Type Current Owner Name and Address DAN MC INTOSH 4100 W 4107 N

MACKAY, ID 83251 (208) 588-2647

**Priority Date: 7/22/1960** 

Basis: Decreed Status: Active

Source

**Tributary** 

**GROUND WATER** 

 Beneficial Use
 From 4/01
 To 10/31
 Diversion Rate 1.600 CFS
 Volume 273.0 AF

 Total Diversion
 1.600 CFS
 273.0 AF

Source and Point(s) of Diversion

**GROUND WATER** 

NESWNE

Sec. 7, Twp 06N, Rge 26E, BUTTE County

#### Place Of Use

IRRIGATION within BUTTE County

NE					NW				SW				SE						
Twp	Rng	Sec	NE	NW	SW	SE	NE	NW	SW	SE	NE	NW	SW	SE	NE	NW	SW	SE	Totals
06N	26E	7			40.0						38,0								78,0

POU Total Acres: 78,0

#### Conditions of Approval:

 USE OF THIS RIGHT WITH THE RIGHTS LISTED BELOW IS LIMITED TO A TOTAL COMBINED DIVERSION RATE OF 2.04 CFS.

COMBINED RIGHT NOS.: 34-00486A AND 34-00889.

2. USE OF THIS RIGHT WITH THE RIGHTS LISTED BELOW IS LIMITED TO THE IRRIGATION OF A COMBINED TOTAL OF 78 ACRES IN A SINGLE IRRIGATION SEASON.

COMBINED RIGHT NOS.: 34-00486A AND 34-00889.

3. C18 THIS PARTIAL DECREE IS SUBJECT TO SUCH GENERAL PROVISIONS

NECESSARY FOR THE DEFINITION OF THE RIGHTS OR FOR THE EFFICIENT

ADMINISTRATION OF THE WATER RIGHTS AS MAY BE ULTIMATELY


DETERMINED BY THE COURT AT A POINT IN TIME NO LATER THAN THE ENTRY

OF A FINAL UNIFIED DECREE. SECTION 42-1412(6), IDAHO CODE.

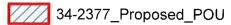
4. RIGHT NO. 34-02431 IS ALSO DIVERTED THROUGH POINT OF DIVERSION DESCRIBED ABOVE.

#### **Dates and Other Information**

Decreed Date: 12/14/2001 Civil Case Number: 39576




## Legend



Township/Range

Sections

QQ



1 inch = 833 feet



12/99

# STATE OF IDAHO DEPARTMENT OF WATER RESOURCES

# RECOMMENDATION OF WATERMASTER

Application No:	TC-34-173
Applicant's Name:	BRETT WILLIAMS
Watermaster's Rec	commendation:
a) <u>LY</u>	I do not oppose approval of this application.
b)	I do not oppose approval of this application if it is conditioned as
	follows:
c)	I oppose approval of this application for the following reasons:
%	- And the second
d)	Additional Comments
u)	Additional Comment:
	1.62
	Dated this 18 day of June 2020
Water District	No: 34
	Watermaster's Signature
Use reverse side	e of page if you need more space.

### Holliday, Michael

From:

General Manager <br/>
<br/>
Stridgm@atcnet.net>

Sent:

Thursday, June 18, 2020 7:34 AM

To:

Holliday, Michael

Subject:

RE: Brett Williams temp change app

Hi Michael,

The BLRID has no objections with Brett Williams temporary transfer.

**Thanks** 

From: Holliday, Michael < Michael. Holliday@idwr.idaho.gov>

Sent: Wednesday, June 17, 2020 2:32 PM

To: watermaster34@atcnet.net; blridgm@atcnet.net

Cc: waterdist34@atcnet.net

Subject: Brett Williams temp change app

Hi Lucas.

Another temporary change app is attached for your comments. Thanks.

Michael Holliday Water Rights Supervisor Phone: 208-525-7161

Fax: 208-525-7177