# IDAHO DEPARTMENT OF WATER RESOURCES Proof Report

6/22/2020

#### Water Permit 47-7619

Owner Type Current Owner

Name and Address
FRED MONTGOMERY

, ZZ

**Status:** Cancelled

Source

Tributary

**Beneficial Use** 

<u>To</u>

**From** 

**Diversion Rate** 

**Volume** 

Source and Point(s) of Diversion

Place Of Use

**Conditions of Approval:** 

Comments:

**Dates and Other Information** 

Water District Number: TBD Mitigation Plan: False

**Combined Use Limits** 

N/A

SubCase:

N/A

Water Supply Bank:

N/A

STATE OF IDAHO DEPARTMENT OF WATER RESOURCES

Fat	Office Usa
SIS FEE	Receipted by
Date	12 22 200
<b>Ресеірт</b>	1 2-1-1-2

NOV 19 1987

### REQUEST FOR EXTENSION OF

REGELVER

Department of Water Resources roylde additional time in which to submit proof of beneficial use for a water right permit

NOV 17 1987

The Idaho Department of Water Resources will consider this form as a reques an additional period of time in which to complete development of a water 42-204, Idaho Code.	t that the permit helder(s) be grant right under the provisions of Section
Permit No. 47-7619	JUL - 6 1989
Name(s) of Permit Holder: Fred Montgomery	Department of Water Resource Southern Region Office
Post Office Address: c/o Dan Montgomery, P. O. Box 1731.	
Telephone No	3-1601
Date Proof is Due: December 1, 1987	300
Describe what work has been completed toward the development of this water r  (This must be filled out! If no work has been complet	
I have started to construct a road into the point of diversion	n
	Costing \$1000.
The permit holder(s) has been unable to complete the remainder of the work f	or the following reasons:
Permission to cross private land between my property and the	point of diversion has not been
granted at this time. The private land is owned by absentee	owners, and I have not been able ad the stream to be heavily
to contact them to ask permission to cross their land, pollut	ed with wastewater; I need to
Permit holder(s) request an extension to <u>December 1</u> , 1992 . for fi	this before the water is usable
To	*IF OTHER THAN PERMIT HOLDER,
FEE: \$15.00	POWER OF ATTORNEY MUST BE SUPPLIED.
ACTION OF THE DEPARTMENT OF WATER RESOUR	
IT IS HEREBY ORDERED that the above request for extension of time be Dicancellings Permit dated June 30, 1989.	inter pursuant to Under

Signed this 30th day of June **19** 89 KEITH HIGGINSON

OF THE

STATE OF IDAHO

JUL - 6 1989

Department of Water Resources Southern Region Office

IN THE MATTER OF PERMIT

NO. 47-7619 IN THE NAME OF

FRED MONTGOMERY

ORDER CANCELLING PERMIT

This matter having come before the Idaho Department of Water Resources (Department) as a requirement of Section 42-203D, Idaho Code, the Department finds, concludes and orders as follows:

#### FINDINGS OF FACT

- 1. Permit No. 47-7619 (permit) authorized the diversion of 0.36 cfs of water from Orchalara Tunnel tributary to Rock Creek for the irrigation of 18 acres of land.
- 2. The Department mailed notice to the permit holder(s) on April 6, 1989 informing them that Permit no. 47-7619 was subject to the review requirements of Section 42-203D, Idaho Code. The notice further informed the permit holder(s) that he must submit to the Department within 30 days either the readvertisement fee required by Section 42-221F, Idaho Code and Water Appropriation Rule 4,2,3,3., or evidence that the development proposed by the permit was completed prior to July 1, 1985.
- 3. The permit holder(s) failed to submit the required readvertisement fee or evidence of development completed prior to July 1, 1985.

#### CONCLUSIONS OF LAW

1. Water Appropriation Rule 4,2,3,4. specifies that failure to pay the required readvertisement fee within 30 days after the permit holder is notified to do so is cause for the Director of the Department to cancel the permit.

47-7619

2. The permit should be cancelled as provided in Water Appropriation Rule 4,2,3,4.

ORDER

IT IS HEREBY ORDERED that Permit No. 47-7619 be CANCELLED as provided in Water Appropriation Rule 4,2,3,4.

Dated this 30th day of Jule, 1989.

R. KEITH HIGGINSON

Director

#### CERTIFICATE OF MAILING

HEIDI M. MIKEL, Clerical Assistant



# State of Idaho DEPARTMENT OF WATER RESOURCES

1301 North Orchard Street, Statehouse Mail, Boise, Idaho 83720 - (208) 327-7900

May 23, 1989

CECIL D. ANDRUS

GOVERNOR

Fred Montgomery c/o Dan Montgomery P.O. Box 1731 Twin Falls, ID 83301

Re: Permit No. 47-7619

Dear Permit Holder(s):

REGENERAL MECENSON

MAY 25 1989

Department of Water Resources Southern Region Office

NOTICE OF PENDING ORDER CANCELLING PERMIT

On December 11, 1980, the Department of Water Resources (Department) issued Permit No. 47-7619 which authorized the diversion of 0.36 of water from Orchalara Tunnel tributary to Rock Creek for the irrigation of 18 acres.

The Department mailed a letter and questionnaire to you on April 6, 1989 in connection with the permit. The letter provided notice that the Department was reviewing the permit in connection with development which was not complete prior to July 1, 1985.

This letter also requested that you return the Department's questionnaire concerning any prior development under the permit and/or your plans for pursuing completion of the proposed project. The correspondence further requested that you submit with the questionnaire either a re-advertisement fee in the amount of twenty dollars (\$20) and/or evidence showing that development under the permit was complete prior to July 1, 1985. Finally, the letter notified you that failure to submit the required fee or information within thirty (30) days of the date of the letter was cause for the Department to cancel the permit.

The purpose of this letter is to provide a second and final opportunity for you to submit the requested information. If you fail to respond to this inquiry within fifteen (15) days of the date of this letter, the Department will issue an order cancelling the permit pursuant to Water Appropriation Rule 4,2,3,4.

If no development has been completed as authorized by the permit, and you are no longer interested in pursuing the development, please complete and return the enclosed relinquishment form.

Please feel free to contact me if you have any questions concerning this matter.

Sincerely,

TIM LUKE

Sr. Water Resource Agent

Enclosure cc: Region

## BEFORE THE DEPARTMENT OF WATER RESOURCES

OF THE



STATE OF IDAHO

IN THE MATTER OF PERMIT NO. 47-7619 IN THE NAME OF FRED MONTGOMERY

ORDER

WHEREAS, the Department issued the above-captioned permit with the condition that proof of construction of works and application of water to beneficial use be submitted on or before June 1, 1987; and,

WHEREAS, proper notice was not given to the permit holder sixty days prior to the date that proof of beneficial use of water was due as required by section 42-204, Idaho Code;

IT IS, THEREFORE, HEREBY ORDERED that the time within which to submit proof of beneficial use be extended to December 1, 1987.

Dated this 20 day of September, 1987.

L. GLEN SAXTON

Chief, Operations Bureau

6194-27

# STATE OF IDAHO DEPARTMENT OF WATER RESOURCES D REQUEST FOR EXTENSION OF TIME

BEST THROUGH OF PRESE SOCIETY

SHOWER DISTRICT

DEC 11 1985

To provide additional time in which to submit proof of beneficial use on a water right permit

Department of Water Resourcer

Dan Montgomery	of _P.	0. Box 1	731	Twin Falls, Idah	10 83301
(Name)			(	Address)	
State of, depo	ses and says:				
That he is the holder, or the duly author	ized agent of	the holder*,	, of Per	rmit to Appropriate	the Public
Waters of the State of Idaho No. 47-7619	•				
That under the terms and conditions of s	aid permit, wo	rk thereunde	er was	required to be comp	oleted on or
before <u>December 1</u> , 19	_85•				
That he has heretofore performed the following	wing work de	scribed unde	er said ¡	permit:	
Right-a-way for road to property and	easement ha	as been so	ught ·	for completion	
					2
				Costing $\frac{1,000}{}$	,00
That he is unable to complete the rema	nder of the v	vork within	the re	equired time for th	e following
reasons, to-wit: Has been held up because	se of the co	ompletion (	of the	e right-a-way ar	nd the
death of the original permit holder					
death of the original permit horder	(Tacher).	LState Ha.	3 Deel	ii sectied	
_ 2					
Wherefore, he asks that the Departmen	t of Water R	esources ext	tend th	ne time for the cor	npletion of
obligations under said permit toDecember :	<u> </u>		, 19_9	90.	
		) ]			
	$\mathcal{Q}_{\mathcal{U}}$	- MC	(Si	gnature)*	
				<i>f</i>	W (12)
				4	

#### ACTION OF THE DIRECTOR, DEPARTMENT OF WATER RESOURCES

IT IS HEREBY ORDERED that the above application for extension of time be APPROVED and the time within which to submit proof of beneficial use is extended to June 1, 1987. IT IS FURTHER ORDERED that the permit be REINSTATED and the priority advanced to January 1, 1980. The permit is subject to the review provisions of Sec. 42-203D, Idaho Code and is subject to applicable conditions to protect the public interest.

December

IF OTHER THAN HOLDER, Power of Attorney must be supplied.

# DEPARTMENT OF WATER RESOURCES APPLICATION FOR PERMIT

To appropriate the public waters of the State of Idaho

	U	Southward to a cution
1. Name of applicant Fred Montgomery	Phone _	733-7336
Post office address Route #4, Twin Falls, Idaho 83301	Ľ.	
2. Source of water supply <u>Orchalara Tunnel</u> which is a	tributary of	Rock Creek
3. Location of point of diversion is $NW$ 4 of $SW$ 4 of Section	8	Township 10S
Range B.M Twin_Falls County, addit	tional points (	of diversion if any:
4. Water will be used for the following purposes:		*
Amount 6.0 cfs for fish prop. purposes from Jan 1 to (cfs or acre-feet per annum)	Dec 31	(both dates inclusive)
Amount <u>0.36 cffor</u> <u>irrigation</u> purposes from <u>Mar 15</u> to (cfs or acre-feet per annum)	o Nov 15	(both dates inclusive)
Amount for purposes from to the control of the cont		
Amount for purposes from t	:0	(both dates inclusive)
5. Total quantity to be appropriated:		
a cubic feet per second and/or b		acre-feet per annum,
6. Proposed diverting works:	8	<del></del>
b. Height of storage dam feet, active reservoir capacity capacity acre-feet, materials used in storage dam:		
Period of year when water will be diverted to storage (Month/Day)	to	(Month/Day) inclusive.
c. Proposed well diameter is inches; proposed depth of well		
7. Time required for the completion of the works and application of the	he water to t	the proposed beneficial
use is years (minimum 1 year — maximum 5 years).		
8. Description of proposed uses: a. If water is not for irrigation: NW SW (1) Give the place of use of water: SE ¼ of SE ¼ of Section Range 17E B.M.	8 on	Township 10s
(2) Amount of power to be generated: horsepower	er under	feet of head
(3) List number of each kind of livestock to be watered		
(4) Name of municipality to be served		
supplied with domestic water		
(5) If water is to be used for other purposes describe:Commercial	L fish prop	agation
e v		23

b. If water is for irrigation, indicate acreage in each subdivision in the tabulation below:

NW¼

NE¼ NW¼ SW¼ SE½ NE½ NW¼ SW¼ SE½ NE½ NE¾ NW¼ SW¾ SE½ NE½ NW¼ SW¾ SE¾

SW1/4

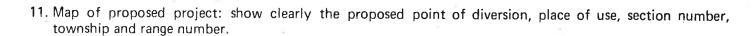
TOTALS

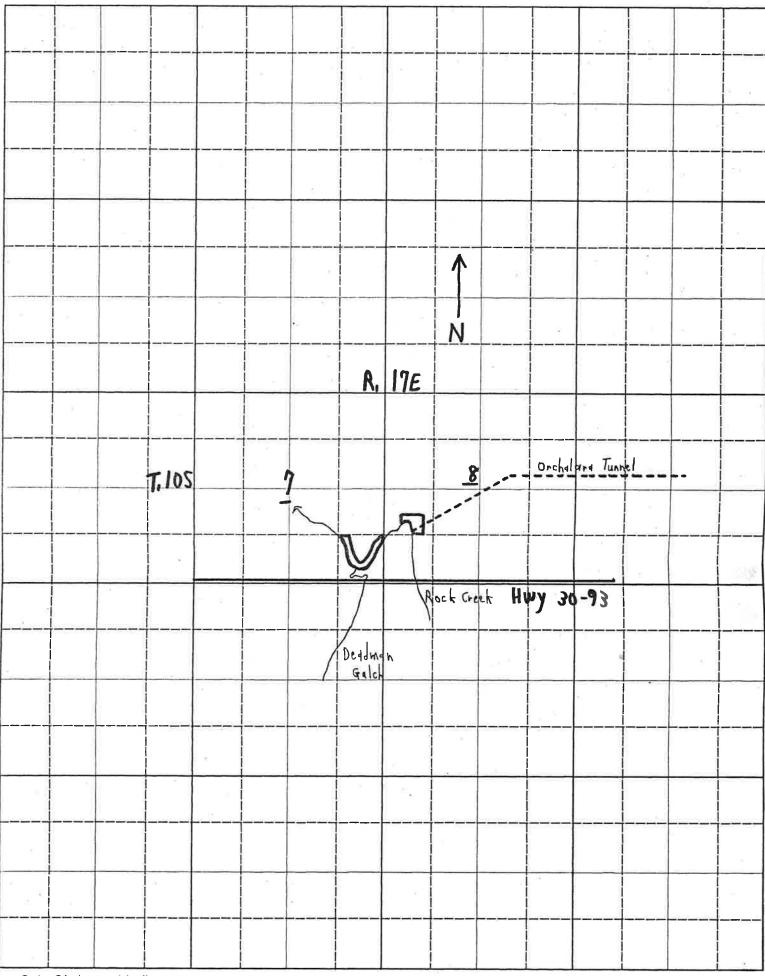
NE%

SEC.

RANGE

		_	_	_	-	-	_							-	-	15	15
	8									3							3
* 0																	
												V 1					
			+	+	<u> </u>			-						+			
				_	.1	L				[	num	ber of	L	s to b	o irri	] gated	18
-		d			-												
9. a. Wł	no owns	the p	opert	y at th	e poir	nt of d	iversi	on _	App1	ican	t						
b. Wi	no owns	the la	nd to	be irri	gated	or pla	ce of	use _		"							
	the pro					- 11											
	plicant					25			E.				e V		×	×	
ap	plicant												8 	7	×	×	
ap	plicant								-				8 X	-	*	×	
ap	plicant					11		N.					8	-	*	8	
ap	plicant												8		*	×	
ap	plicant														*	4	
ap	plicant														*	* H	
ap	plicant														*		
ap	plicant																
ap	plicant																
ap	plicant																
ap	plicant																
ap	plicant																
ap	plicant																
ap	plicant														,		






Scale: 2 inches equal 1 mile.

BE IT KNOWN that the undersigned hereby makes application for permit to appropriate the public waters of the State of Idaho as herein set forth.

Applicant)

	y ,
roposed Priority	-7-1980
reposed i nonty	Received by Date 1-7-80 Time 1/am
	Preliminary check by TGS Fee \$ 85.00 # 17054
	Receipted by marya Date 1/1/80
	Publication prepared by ADM Date 1/9/80
	Published in times news
	Publication dates 1/34 + 1/31/80
	Publication approved marya Date 1/15/80
	Protests filed by:
	Copies of protests forwarded by
	Hearing held by Date.
	Recommended for approval denial by 294
	recommended for approval definal by 24
<ol> <li>Approval</li> <li>SUBJ</li> <li>Proof</li> <li>fore</li> <li>The ra</li> </ol>	of said application is subject to the following limitations and conditions:  ECT TO ALL PRIOR WATER RIGHTS.  of construction of works and application of water to beneficial use shall be submitted on or be-  December 1 , 19 85 .  te of diversion, if water is to be used for irrigation under this permit, when combined with all
	water rights for the same land shall not exceed 0.02 cubic feet per second for each acre of land.
	: (1) Measuring devices of a type approved by the Department shall be
The Marie and Art and	anently installed and maintained at the point of diversion and the point
of e	ffluent discharge. (2) The permit shall not be assigned or sold without first
secu	ring the written approval of the Department of Water Resources. (3) Return
wate	r shall be treated to insure that the effluent meets Idaho Water Quality
Stan	dards.
Witness my ha	nd thisday of December, 1980.
	Chief, Operations Burgar
	Chief, Operations Burgar



November 24, 1987

Fred Montgomery c/o Dan Montgomery P. O. Box 1731 Twin Falls, ID 83301

Dear Mr. Montgomery:

Re: Permit No. 47-7619

The department has reviewed the request for extension of time submitted in connection with the above referenced permit. The department will hold the request without action until the permit is reprocessed in compliance with the provisions of Sec. 42-203D, <u>Idaho Code</u>. Upon completion of reprocessing, an appropriate development period will be granted if the permit is to be continued.

Please feel free to contact this office if you have any questions.

Sincerely,

L. GLEN SAXTON Chief, Operations Bureau

LGS:rf

cc: region

47-7619