Page 1 of 14

# STATE OF IDAHO **DEPARTMENT OF WATER RESOURCES**

#### TRANSFER OF WATER RIGHT TRANSFER NO. 83687

This is to certify that:

JEFFREY BUCKWALTER 3724 ANTELOPE RD MOORE, ID 83255

has requested a change to the water right(s) listed below. This change in water right(s) is authorized pursuant to the provisions of Section 42-222, Idaho Code. A summary of the changes is also listed below. The authorized change for each affected water right, including conditions of approval, is shown on the following pages of this document.

#### Summary of Water Rights Before the Proposed Changes

Water Right	Origin/Basis	Priority Date	Diversion Rate	<u>Diversion</u> <u>Volume</u>	Acre Limit	<u>Total</u> <u>Acres</u>	Source
34-14355	WR/DECREED	5/30/1883	1.870 cfs	N/A	93.7	196.0	ANTELOPE CREEK
34-14357	WR/DECREED	5/15/1908	0.430 cfs	N/A	N/A	196.0	ANTELOPE CREEK
34-14359	WR/DECREED	5/22/1911	0.440 cfs	N/A	N/A	196.0	ANTELOPE CREEK
34-14361	WR/DECREED	9/30/1879	0.750 cfs	N/A	37.4	196.0	ANTELOPE CREEK
34-14363	WR/DECREED	5/1/1904	0.400 cfs	N/A	20.2	196.0	ANTELOPE CREEK
34-14365	WR/DECREED	5/15/1904	0.820 cfs	N/A	N/A	196.0	ANTELOPE CREEK

# Purpose of Transfer (Changes Proposed)

Current Number 34-14355 34-14357 34-14359 34-14361 34-14363	Split NO NO NO NO	POD NO NO NO NO	POU YES YES YES YES	Add POD NO NO NO NO	Period of Use NO NO NO NO	No NO NO
34-14363	NO	NO	YES	NO	NO	NO
34-14365	NO	NO	YES	NO	NO	NO

# Summary Of Water Rights After the Approved Change

Existing Right	New No. (Changed Portion)	Transfer Rate	<u>Transfer</u> <u>Volume</u>	Acre Limit	Total Acres	New No. (remaining portion)	Remaining Rate	Remaining Volume	Remaining Acre Limit	Remaining Total Acres
34-14355	34-14355	1.870 cfs	N/A	93.7	177.0	N/A	N/A	N/A	N/A	N/A
34-14357	34-14357	0.430 cfs	N/A	N/A	177.0	N/A	N/A	N/A	N/A	N/A
34-14359	34-14359	0.440 cfs	N/A	N/A	177.0	N/A	N/A	N/A	N/A	N/A
34-14361	34-14361	0.750 cfs	N/A	37.4	177.0	N/A	N/A	N/A	N/A	N/A
34-14363	34-14363	0.400 cfs	N/A	20.2	177.0	N/A ·	N/A	N/A	N/A	N/A
34-14365	34-14365	0.820 cfs	N/A	N/A	177.0	N/A	N/A	N/A	N/A	N/A
COMBINE	D TOTALS	4.710 cfs	N/A	N/A	177.0		N/A	N/A	N/A	N/A

Support Data In File # 34-14355

Page 2 of 14

# STATE OF IDAHO DEPARTMENT OF WATER RESOURCES

#### TRANSFER OF WATER RIGHT TRANSFER NO. 83687

This water right(s) is subject to all prior water rights and shall be administered in accordance with Idaho law and applicable rules of the Department of Water Resources. Detailed Water Right Description(s) attached.

Dated this 23rd day of JUNE 2020

Regional Manager



Support Data In File # 34-14355

# As Modified by Transfer No. 83687

In accordance with the approval of Transfer No. 83687, Water Right No. 34-14355 is now described as follows:

Right Holder:

JEFFREY BUCKWALTER

3724 ANTELOPE RD MOORE, ID 83255

**Priority Date:** 

5/30/1883

Source:

ANTELOPE CREEK

Tributary:

**BIG LOST RIVER** 

BENEFICIAL USE

IRRIGATION STOCKWATER **From** 05/01 01/01

To to 10/15 to 12/31 Diversion Rate 1.870 cfs

0.020 cfs 1.870 cfs

# LOCATION OF POINT(S) OF DIVERSION

ANTELOPE CREEK

**NWSENE** 

Sec 21 Twp 05N Rge 25E CUSTER County

#### PLACE OF USE: IRRIGATION

				N	E	3.	E-7	N'	W		WW.	S	N			S	E		
Twp	Rng	Sec	NE	NW	SW	SE	NE	NW	SW	SE	NE	NW	SW	SE	NE	NW	SW	SE	Totals
05N	25E	11			i j			4		100	18.0			38_0	12.0	39.0	40,0	30,0	177.0

Right Acre Limit:

93.7

POU Total Acres:

177.0

#### PLACE OF USE: STOCKWATER

				N	E			. N	W			. S	V			S			
Twp	Rng	Sec	NE	NW	SW	SE	NE	NW	SW	SE	NE	NW	SW	SE	NE	NW	SW	SE	Totals
05N	25E	11									Х			Х		Х	Х		

#### **CONDITIONS OF APPROVAL**

- 1. This right is limited to the irrigation of 93.7 acres within the authorized place of use in a single irrigation season.
- 2. Rights 34-14355, 34-14357, 34-14359, 34-14361, 34-14363, 34-14365 when combined shall not exceed the irrigation of 177 acres.
- 3. Use of water under this right may be regulated by a watermaster with responsibility for the distribution of water among appropriators within a water district. At the time of this approval, this water right is within State Water District No. 34.

# As Modified by Transfer No. 83687

#### **CONDITIONS OF APPROVAL**

- 4. The right holder shall maintain a measuring device and lockable controlling works of a type approved by the Department in a manner that will provide the watermaster suitable control of the diversion(s).
- 5. Stockwater use is for 300 range cattle,
- 6. The quantity of water under this right for stockwater use shall not exceed 13,000 gallons per day.
- 7. The quantity of water decreed for this water right for stockwater use is not a determination of historical beneficial use.
- 8. The appropriator is entitled to the quantity of water described for stockwater purposes at a point of measurement where the delivery ditch enters the place of use described.
- 9. The period of use for irrigation described above may be extended in seasons of unusual characteristics to a beginning date of 04-20 and an ending date of 10-31 at the discretion of the Director of the Idaho Department of Water Resources.
- 10. Water is delivered through the Hanrahan Ditch.
- 11. The right holder shall accomplish the change authorized by this transfer within one year of the date of this approval.
- 12. Failure of the right holder to comply with the conditions of this transfer is cause for the Director to rescind approval of the transfer.
- 13. Pursuant to Idaho Code § 42-1412(6), this water right is subject to such general provisions necessary for the definition of the rights or for the efficient administration of water rights as determined by the Snake River Basin Adjudication court in the final unified decree entered 08/26/2014.

# As Modified by Transfer No. 83687

In accordance with the approval of Transfer No. 83687, Water Right No. 34-14357 is now described as follows:

Right Holder:

JEFFREY BUCKWALTER

From

05/01

01/01

3724 ANTELOPE RD MOORE, ID 83255

**Priority Date:** 

5/15/1908

Source:

ANTELOPE CREEK

Tributary:

**BIG LOST RIVER** 

**BENEFICIAL USE** 

**IRRIGATION STOCKWATER** 

To 10/15

12/31 to

to

**Diversion Rate** 0.430 cfs

0.020 cfs 0.430 cfs

LOCATION OF POINT(S) OF DIVERSION

ANTELOPE CREEK

**NWSENE** 

Sec 21 Twp 05N Rge 25E CUSTER County

# PLACE OF USE: IRRIGATION

				N	E	- 3	This	N'	W	4	E1843	S	V			S	Ε		
Twp	_	Sec	NE	NW	SW	SE	NE	NW	SW	SE	NE	NW	SW	SE	NE	NW	SW	SE	Totals
05N	25E	11					7	12.	- 65		18.0	718	825 - 17	38.0	12,0	39.0	40.0	30,0	177.0

POU Total Acres:

177.0

#### PLACE OF USE: STOCKWATER

				N	E			N'	W			S	V			S	E		Ī
Twp	Rng	Sec	NE	NW	SW	SE	Totals												
05N	25E	11									X			X		Х	X		

#### CONDITIONS OF APPROVAL

- 1. Rights 34-14355, 34-14357, 34-14359, 34-14361, 34-14363, 34-14365 when combined shall not exceed the irrigation of 177 acres.
- 2. Use of water under this right may be regulated by a watermaster with responsibility for the distribution of water among appropriators within a water district. At the time of this approval, this water right is within State Water District No. 34.
- 3. The right holder shall maintain a measuring device and lockable controlling works of a type approved by the Department in a manner that will provide the watermaster suitable control of the diversion(s).

# As Modified by Transfer No. 83687

# **CONDITIONS OF APPROVAL**

- 4. Stockwater use is for 300 range cattle.
- 5. The quantity of water under this right for stockwater use shall not exceed 13,000 gallons per day.
- 6. The quantity of water decreed for this water right for stockwater use is not a determination of historical beneficial use.
- 7. The appropriator is entitled to the quantity of water described for stockwater purposes at a point of measurement where the delivery ditch enters the place of use described.
- 8. The period of use for irrigation described above may be extended in seasons of unusual characteristics to a beginning date of 04-20 and an ending date of 10-31 at the discretion of the Director of the Idaho Department of Water Resources.
- Water is delivered through the Hanrahan Ditch.
- 10. The right holder shall accomplish the change authorized by this transfer within one year of the date of this approval.
- 11. Failure of the right holder to comply with the conditions of this transfer is cause for the Director to rescind approval of the transfer.
- Pursuant to Idaho Code § 42-1412(6), this water right is subject to such general provisions necessary for the definition of the rights or for the efficient administration of water rights as determined by the Snake River Basin Adjudication court in the final unified decree entered 08/26/2014.

# As Modified by Transfer No. 83687

In accordance with the approval of Transfer No. 83687, Water Right No. 34-14359 is now described as follows:

Right Holder:

JEFFREY BUCKWALTER

3724 ANTELOPE RD MOORE, ID 83255

**Priority Date:** 

5/22/1911

Source:

ANTELOPE CREEK

Tributary:

**BIG LOST RIVER** 

BENEFICIAL USE

IRRIGATION STOCKWATER From 05/01 01/01

to 10/15 to 12/31

Diversion Rate 0.440 cfs

0.020 cfs 0.440 cfs

LOCATION OF POINT(S) OF DIVERSION

ANTELOPE CREEK

NWSENE

Sec 21 Twp 05N Rge 25E CUSTER County

PLACE OF USE: IRRIGATION

				N	E	1	799	N	W	851	2503	S	W			S	E	_	F
Twp		Sec	NE	NW	SW	SE	NE	NW	SW	SE	NE	NW	SW	SE	NE	NW	SW	SE	Totals
05N	25E	11					5	2 1	4.00	NO.	18,0		進 豆	38.0	12,0	39_0	40,0	30.0	177,0

POU Total Acres:

177.0

#### PLACE OF USE: STOCKWATER

_				IXI	E			N	W			S	W			S	E	_	Ė
Twp	Rng	Sec	NE	NW	SW	SE	NE	NW	SW	SE	NE	NW	SW	SE	NE	NW	sw	SE	Totals
05N	25E	11									Х			X		X	X		101010

## **CONDITIONS OF APPROVAL**

- 1. Rights 34-14355, 34-14357, 34-14359, 34-14361, 34-14363, 34-14365 when combined shall not exceed the irrigation of 177 acres.
- 2. Use of water under this right may be regulated by a watermaster with responsibility for the distribution of water among appropriators within a water district. At the time of this approval, this water right is within State Water District No. 34.
- 3. The right holder shall maintain a measuring device and lockable controlling works of a type approved by the Department in a manner that will provide the watermaster suitable control of the diversion(s).

# As Modified by Transfer No. 83687

#### CONDITIONS OF APPROVAL

- 4. Stockwater use is for 300 range cattle.
- 5. The quantity of water under this right for stockwater use shall not exceed 13,000 gallons per day.
- 6. The quantity of water decreed for this water right for stockwater use is not a determination of historical beneficial use.
- 7. The appropriator is entitled to the quantity of water described for stockwater purposes at a point of measurement where the delivery ditch enters the place of use described.
- 8. The period of use for irrigation described above may be extended in seasons of unusual characteristics to a beginning date of 04-20 and an ending date of 10-31 at the discretion of the Director of the Idaho Department of Water Resources.
- 9. Water is delivered through the Hanrahan Ditch.
- 10. The right holder shall accomplish the change authorized by this transfer within one year of the date of this approval.
- 11. Failure of the right holder to comply with the conditions of this transfer is cause for the Director to rescind approval of the transfer.
- 12. Pursuant to Idaho Code § 42-1412(6), this water right is subject to such general provisions necessary for the definition of the rights or for the efficient administration of water rights as determined by the Snake River Basin Adjudication court in the final unified decree entered 08/26/2014.

# As Modified by Transfer No. 83687

In accordance with the approval of Transfer No. 83687, Water Right No. 34-14361 is now described as follows:

Right Holder:

JEFFREY BUCKWALTER

3724 ANTELOPE RD MOORE, ID 83255

**Priority Date:** 

9/30/1879

Source:

ANTELOPE CREEK

Tributary:

**BIG LOST RIVER** 

**BENEFICIAL USE** 

IRRIGATION

**STOCKWATER** 

**From** 05/01

<u>To</u> to 10/15

**Diversion Rate** 0.750 cfs

01/01

to 12/31

0.020 cfs 0.750 cfs

#### LOCATION OF POINT(S) OF DIVERSION

ANTELOPE CREEK

**NWSENE** 

Sec 21 Twp 05N Rge 25E CUSTER County

#### PLACE OF USE: IRRIGATION

	Twp Rng Sec			N	E	- 1	(55)	N'	W	My -	10188	S	W			S	E		Ĭ
	Rng	Sec	NE	NW	SW	SE	NE	NW	SW	SE	NE	NW	SW	SE	NE	NW	SW	SE	Totals
05N	25E	11					100	4	, 10(1)	2500	18.0	1500	NA. B	38,0	12.0	39.0	40.0	30.0	177.0

Right Acre Limit:

37.4

POU Total Acres:

177.0

#### PLACE OF USE: STOCKWATER

	Twp Rng Sec			N	ΙE			N'	W			S	N			S	E		
Twp	Rng	Sec	NE	NW	SW	SE	Totals												
05N	25E	11									Х			X		Х	Х		

#### **CONDITIONS OF APPROVAL**

- 1. This right is limited to the irrigation of 37.4 acres within the authorized place of use in a single irrigation season.
- 2. Rights 34-14355, 34-14357, 34-14359, 34-14361, 34-14363, 34-14365 when combined shall not exceed the irrigation of 177 acres.
- Use of water under this right may be regulated by a watermaster with responsibility for the distribution of water among appropriators within a water district. At the time of this approval, this water right is within State Water District No. 34.

# As Modified by Transfer No. 83687

#### CONDITIONS OF APPROVAL

- 4. The right holder shall maintain a measuring device and lockable controlling works of a type approved by the Department in a manner that will provide the watermaster suitable control of the diversion(s).
- 5. Stockwater use is for 300 range cattle.
- 6. The quantity of water under this right for stockwater use shall not exceed 13,000 gallons per day.
- 7. The quantity of water decreed for this water right for stockwater use is not a determination of historical beneficial use.
- 8. The appropriator is entitled to the quantity of water described for stockwater purposes at a point of measurement where the delivery ditch enters the place of use described.
- 9. The period of use for irrigation described above may be extended in seasons of unusual characteristics to a beginning date of 04-20 and an ending date of 10-31 at the discretion of the Director of the Idaho Department of Water Resources.
- 10. Water is delivered through the Hanrahan Ditch.
- 11. The right holder shall accomplish the change authorized by this transfer within one year of the date of this approval.
- 12. Failure of the right holder to comply with the conditions of this transfer is cause for the Director to rescind approval of the transfer.
- Pursuant to Idaho Code § 42-1412(6), this water right is subject to such general provisions necessary for the definition of the rights or for the efficient administration of water rights as determined by the Snake River Basin Adjudication court in the final unified decree entered 08/26/2014.

# As Modified by Transfer No. 83687

In accordance with the approval of Transfer No. 83687, Water Right No. 34-14363 is now described as follows:

Right Holder:

JEFFREY BUCKWALTER

3724 ANTELOPE RD MOORE, ID 83255

**Priority Date:** 

5/1/1904

Source:

ANTELOPE CREEK

Tributary:

**BIG LOST RIVER** 

BENEFICIAL USE

**IRRIGATION** 

**From** 

Τo 10/15

**Diversion Rate** 0.400 cfs

STOCKWATER

05/01 01/01

to 12/31

0.020 cfs 0.400 cfs

# LOCATION OF POINT(S) OF DIVERSION

ANTELOPE CREEK

**NWSENE** 

Sec 21 Twp 05N Rge 25E CUSTER County

# PLACE OF USE: IRRIGATION

		,		N	E		100	N	W	7040	Bay	S	W			S	F		ĺ
Twp		Sec	NE	NW	SW	SE	NE	NW	SW	SE	NE	NW	SW	SE	NE	NW	SW	SE	Totals
05N	25E	11					1	/it		100	18.0	1300	Albert D	38.0	12,0	39.0		30.0	177.0

Right Acre Limit:

20.2

POU Total Acres:

177.0

# PLACE OF USE: STOCKWATER

				N	ΙE		NW				SW				SE				Ĭ
Twp	Rng	Sec	NE	NW	SW	SE	NE	NW	SW	SE	NE	NW	SW	SE	NE	NW	SW	SE	Totals
05N	25E	11												V	IVL	1400	344	OL.	Totals

# CONDITIONS OF APPROVAL

- 1. This right is limited to the irrigation of 20.2 acres within the authorized place of use in a single irrigation season.
- 2. Rights 34-14355, 34-14357, 34-14359, 34-14361, 34-14363, 34-14365 when combined shall not exceed the irrigation of 177 acres.
- 3. Use of water under this right may be regulated by a watermaster with responsibility for the distribution of water among appropriators within a water district. At the time of this approval, this water right is within State Water District No. 34.

# As Modified by Transfer No. 83687

#### **CONDITIONS OF APPROVAL**

- 4. The right holder shall maintain a measuring device and lockable controlling works of a type approved by the Department in a manner that will provide the watermaster suitable control of the diversion(s).
- 5. Stockwater use is for 300 range cattle.
- 6. The quantity of water under this right for stockwater use shall not exceed 13,000 gallons per day.
- 7. The quantity of water decreed for this water right for stockwater use is not a determination of historical beneficial use.
- 8. The appropriator is entitled to the quantity of water described for stockwater purposes at a point of measurement where the delivery ditch enters the place of use described.
- 9. The period of use for irrigation described above may be extended in seasons of unusual characteristics to a beginning date of 04-20 and an ending date of 10-31 at the discretion of the Director of the Idaho Department of Water Resources.
- 10. Water is delivered through the Hanrahan Ditch.
- 11. The right holder shall accomplish the change authorized by this transfer within one year of the date of this approval.
- 12. Failure of the right holder to comply with the conditions of this transfer is cause for the Director to rescind approval of the transfer.
- 13. Pursuant to Idaho Code § 42-1412(6), this water right is subject to such general provisions necessary for the definition of the rights or for the efficient administration of water rights as determined by the Snake River Basin Adjudication court in the final unified decree entered 08/26/2014.

# As Modified by Transfer No. 83687

In accordance with the approval of Transfer No. 83687, Water Right No. 34-14365 is now described as follows:

Right Holder:

JEFFREY BUCKWALTER

3724 ANTELOPE RD MOORE. ID 83255

**Priority Date:** 

5/15/1904

Source:

ANTELOPE CREEK

Tributary:

**BIG LOST RIVER** 

BENEFICIAL USE

IRRIGATION STOCKWATER **From** 05/01 01/01

to 10/15 to 12/31

Diversion Rate 0.820 cfs

> 0.020 cfs 0.820 cfs

# LOCATION OF POINT(S) OF DIVERSION

ANTELOPE CREEK

NWSENE

Sec 21 Twp 05N Rge 25E CUSTER County

# PLACE OF USE: IRRIGATION

05N 25E 11 180 380 130 200 300 300 300 300 300 300 300 300 3					N	E		NW				T sw				SE				ì
			Sec	NE	NW	SW	SE	NE	NW	SW	SE	NE	NW	SW	SE	NE	NW	sw	SE	Totals
POU Total Acres: 177.0			A			477				1974	100	18,0		66.76	38.0	12.0	39.0	40.0	30.0	177.0

# PLACE OF USE: STOCKWATER

			NE				NW				SW				SF				15
	Rng	Sec	NE	NW	SW	SE	Totals												
05N	25E	11									Х			X		X	X	OL.	Totals

# CONDITIONS OF APPROVAL

- 1. Rights 34-14355, 34-14357, 34-14359, 34-14361, 34-14363, 34-14365 when combined shall not exceed the irrigation of 177 acres.
- 2. Use of water under this right may be regulated by a watermaster with responsibility for the distribution of water among appropriators within a water district. At the time of this approval, this water right is within State Water District No. 34.
- The right holder shall maintain a measuring device and lockable controlling works of a type approved by the Department in a manner that will provide the watermaster suitable control of the diversion(s).

Transfer	No.	83687

# As Modified by Transfer No. 83687

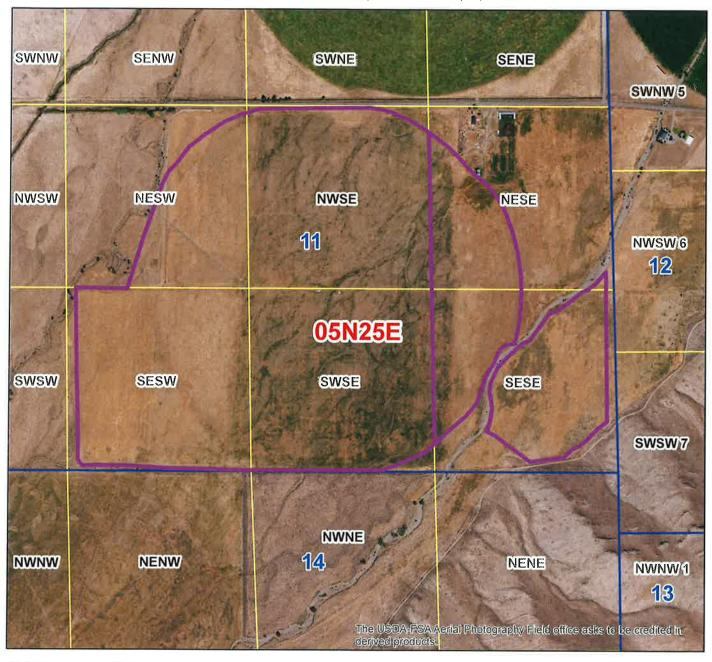
#### **CONDITIONS OF APPROVAL**

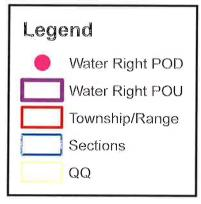
- 4. Stockwater use is for 300 range cattle.
- 5. The quantity of water under this right for stockwater use shall not exceed 13,000 gallons per day.
- The quantity of water decreed for this water right for stockwater use is not a determination of historical beneficial use.
- 7. The appropriator is entitled to the quantity of water described for stockwater purposes at a point of measurement where the delivery ditch enters the place of use described.
- 8. The period of use for irrigation described above may be extended in seasons of unusual characteristics to a beginning date of 04-20 and an ending date of 10-31 at the discretion of the Director of the Idaho Department of Water Resources.
- 9. Water is delivered through the Hanrahan Ditch.
- 10. The right holder shall accomplish the change authorized by this transfer within one year of the date of this approval.
- 11. Failure of the right holder to comply with the conditions of this transfer is cause for the Director to rescind approval of the transfer.
- 12. Pursuant to Idaho Code § 42-1412(6), this water right is subject to such general provisions necessary for the definition of the rights or for the efficient administration of water rights as determined by the Snake River Basin Adjudication court in the final unified decree entered 08/26/2014.


Transfer No. \_\_\_83687

# Attachment to Transfer Approval 83687

This map depicts the place of use boundary at the time of this transfer approval and is attached to the approval document solely for illustrative purposes.









Date: 6/23/2020



# State of Idaho DEPARTMENT OF WATER RESOURCES

Eastern Region • 900 N Skyline Drive, Suite A • Idaho Falls ID 83402-1718

Phone: (208) 525-7161 • Fax: (208) 525-7177

Website: idwr.idaho.gov • Email: easterninfo@idwr.idaho.gov

BRAD LITTLE
Governor

GARY SPACKMAN Director

June 23, 2020

JEFFREY BUCKWALTER 3724 ANTELOPE RD MOORE ID 83255

Re: Transfer No: 83687

Water Right No(s).: 34-14355, 34-14357, 34-14359, 34-14361, 34-14363, 34-14365

## **Transfer Approval Notice**

Dear Water Right Holder:

The Department of Water Resources has issued the enclosed approved Transfer of Water Right(s). Please be sure to thoroughly review the conditions of approval and remarks listed on the approval document.

The Transfer of Water Right(s) is a PRELIMINARY ORDER issued by the Department pursuant to section 67-5243, Idaho Code. It can and will become a final order without further action by the Department unless the APPLICANT petitions for reconsideration or files an exception and/or brief within fourteen (14) days of the service date as described in the enclosed information sheet.

ANY PERSON aggrieved by any decision, determination, order or action of the Department and who has not previously been afforded an opportunity for a hearing on the matter may request a hearing pursuant to section 42-1701A(3), Idaho Code. A written petition contesting the action of the Department and requesting a hearing shall be filed within fifteen (15) days after receipt of the denial or conditional approval.

If the transfer approval includes a condition requiring measuring and recording devices, such devices shall comply with specifications established by the

Department. Detailed specifications are available on the Department's home page on the Internet, or you can request a copy by contacting any office of the Department. Please be sure to thoroughly review the specifications to avoid unnecessary costs for reinstallation or modification due to non-conforming or improperly installed devices.

Please note that water right owners are required to report any change of water right ownership and/or mailing address to the Department within 120 days of the change. Failure to report these changes could result in a \$100 late filing fee. Contact any office of the Department or visit the Department's homepage on the Internet to obtain the proper forms and instructions.

If you have any questions, please contact me at (208) 525-7161.

Sincerely,

Christina Henman

**Administrative Assistant** 

Enclosure

CC

RONALD L SWAFFORD JEFFREY E AND ANGELA KELLER 675 S WOODRUFF AVE. IDAHO FALLS, ID 83401

LUKE H. MARCHANT KEVIN AND JULEE WING PO BOX 50130 IDAHO FALLS, ID 83405

# EXPLANATORY INFORMATION TO ACCOMPANY A PRELIMINARY ORDER

(To be used in connection with actions when a hearing was **not** held)

(Required by Rule of Procedure 730.02)

The accompanying order or approved document is a "Preliminary Order" issued by the department pursuant to section 67-5243, Idaho Code. It can and will become a final order without further action of the Department of Water Resources ("department") unless a party petitions for reconsideration, files an exception and brief, or requests a hearing as further described below:

## **PETITION FOR RECONSIDERATION**

Any party may file a petition for reconsideration of a preliminary order with the department within fourteen (14) days of the service date of this order. **Note:** the petition must be <u>received</u> by the department within this fourteen (14) day period. The department will act on a petition for reconsideration within twenty-one (21) days of its receipt, or the petition will be considered denied by operation of law. See Section 67-5243(3) Idaho Code.

#### **EXCEPTIONS AND BRIEFS**

Within fourteen (14) days after: (a) the service date of a preliminary order, (b) the service date of a denial of a petition for reconsideration from this preliminary order, or (c) the failure within twenty-one (21) days to grant or deny a petition for reconsideration from this preliminary order, any party may in writing support or take exceptions to any part of a preliminary order and may file briefs in support of the party's position on any issue in the proceeding with the Director. Otherwise, this preliminary order will become a final order of the agency.

#### REQUEST FOR HEARING

Unless a right to a hearing before the Department or the Water Resource Board is otherwise provided by statute, any person aggrieved by any final decision, determination, order or action of the Director of the Department and who has not previously been afforded an opportunity for a hearing on the matter may request a hearing pursuant to section 42-1701A(3), Idaho Code. A written petition contesting the action of the Director and requesting a hearing shall be filed within fifteen (15) days after receipt of the denial or conditional approval.

#### **ORAL ARGUMENT**

If the Director grants a petition to review the preliminary order, the Director shall allow all parties an opportunity to file briefs in support of or taking exceptions to the preliminary order and may schedule oral argument in the matter before issuing a final order. If oral arguments are to be heard, the Director will within a reasonable time period notify each party of the place, date and hour for the argument of the case. Unless the Director orders otherwise, all oral arguments will be heard in Boise, Idaho.

# **CERTIFICATE OF SERVICE**

All exceptions, briefs, requests for oral argument and any other matters filed with the Director in connection with the preliminary order shall be served on all other parties to the proceedings in accordance with IDAPA Rules 37.01.01302 and 37.01.01303 (Rules of Procedure 302 and 303).

#### FINAL ORDER

The Director will issue a final order within fifty-six (56) days of receipt of the written briefs, oral argument or response to briefs, whichever is later, unless waived by the parties or for good cause shown. The Director may remand the matter for further evidentiary hearings if further factual development of the record is necessary before issuing a final order. The department will serve a copy of the final order on all parties of record.

Section 67-5246(5), Idaho Code, provides as follows:

Unless a different date is stated in a final order, the order is effective fourteen (14) days after its service date if a party has not filed a petition for reconsideration. If a party has filed a petition for reconsideration with the agency head, the final order becomes effective when:

- (a) The petition for reconsideration is disposed of; or
- (b) The petition is deemed denied because the agency head did not dispose of the petition within twenty-one (21) days.

# APPEAL OF FINAL ORDER TO DISTRICT COURT

Pursuant to sections 67-5270 and 67-5272, Idaho Code, if this preliminary order becomes final, any party aggrieved by the final order or orders previously issued in this case may appeal the final order and all previously issued orders in this case to district court by filing a petition in the district court of the county in which:

- i. A hearing was held,
- ii. The final agency action was taken,
- iii. The party seeking review of the order resides, or
- The real property or personal property that was the subject of the agency action is located.

The appeal must be filed within twenty-eight (28) days of this preliminary order becoming final. See section 67-5273, Idaho Code. The filing of an appeal to district court does not itself stay the effectiveness or enforcement of the order under appeal.

#### **CERTIFICATE OF SERVICE**

I hereby certify that on June 23, 2020 I mailed a true and correct copy, postage prepaid, of the foregoing PRELIMINARY ORDER (Approved Transfer) to the person(s) listed below:

Re: Transfer No.: 83687

Water Right No(s).: 34-14355, 34-14357, 34-14359, 34-14361, 34-14363, 34-

14365

JEFFREY BUCKWALTER 3724 ANTELOPE RD MOORE ID 83255

RONALD L SWAFFORD JEFFREY E AND ANGELA KELLER 675 S WOODRUFF AVE. IDAHO FALLS, ID 83401

LUKE H. MARCHANT KEVIN AND JULEE WING PO BOX 50130 IDAHO FALLS, ID 83405

Christina Henman
Administrative Assistant

CAC