# WATER SUPPLY BANK RENTAL AGREEMENT No. 424

This is to certify that:

HERITAGE FARMS LLC

2043 E CENTER ST

POCATELLO, ID 83201-3300

filed an application to rent water from the Water Supply Bank ("Bank"). The Idaho Water Resource Board ("Board"), being authorized to operate a Bank and to contract by and through the Director of the Idaho Department of Water Resources ("Director, Department") for rental of water from the Bank, agrees to rent water as follows:

# Summary of Water Rights or Portions Rented from the Bank

Water	Priority	Source	Diversion	Diversion	Acres	Rate Per	Volume
Right No.	Date		Rate	Volume	(AC)	Acre	Per Acre
29-14015 Combined F		GROUND WATER	<b>(CFS)</b> 0.15 <b>0.15</b>	(AF) 35.6 <b>35.6</b>	10.2 <b>10.2</b>	(CFS/AC) 0.02 <b>0.02</b>	(AF/AC) 3.5 <b>3.5</b>

**Term of Rental:** This rental agreement shall take effect when all parties have signed it and shall continue in effect until October 31, 2023. Use of rental water shall be authorized as of either the date this rental agreement takes effect or the first day of the rental season of use, in 2020, whichever occurs last.

#### **Annual Rental Fee:**

 2020 - 2022:
 \$712.00 annually

 2023:
 \$818.80 annually

The full fee for the rental of the above-described right(s) is \$712.00 per year for years 2020 - 2022 and \$818.80 for 2023. The rental fee includes an administrative fee of \$71.20 per year for years 2020 - 2022 and \$81.88 for 2023.

An annual payment shall be received by the Department on or before December 31 each year preceding the use of the rented water rights. The agreement will be void if payment is not received by the due date in a given year. Rental fees are non-refundable. To voluntarily terminate the agreement early, notify the Department in writing prior to the rental fee due date.

# Total Water Use Authorized Under Rental Agreement

Beneficial Use	Diversion Rate (CFS)	Diversion Volume (AF)	Acres (AC)	Rate/Acre (CFS/AC)	Volume/Acre (AF/AC)
IRRIGATION	0.15	35.6	8.9	0.02	4.0
Combined Total	0.15	35.6	8.9	0.02	4.0

\* The authorized water usage reflects a reduction from the water right elements rented, to account for a field headgate standard of 4 acre-feet per acre

Detailed water right conditions are attached.

MAY 1 8 2020 DEPARTMENT OF WATER RESOURCES

RECEIVED

Page 1 of 4

# WATER SUPPLY BANK RENTAL AGREEMENT No. 424

The undersigned renter agrees to use the water rented under this agreement in accordance with the Water Supply Bank rules and in compliance with the limitations and conditions of use described in this agreement:

Vusil

Signature of Renter

Sriscoll Printed Name

5-12-2020

Title

Date

\*Title required if signing on behalf of a company or organization or with power of attorney

Having determined that this agreement satisfied the provisions of Idaho Code § 42-1763 and IDAPA 37.02.03.030 (Water Supply Bank Rule 30), for the rental and use of water under the terms and condition herein provided, and none other, I hereby execute this Rental Agreement on behalf of the Idaho Water Resource Board.

B. John	
By	Date
BRIAN PATTON, Acting Administrator	
Rental approved by IDWR	Date <u>7-1-20</u>
$\langle \rangle$	

# WATER SUPPLY BANK RENTAL AGREEMENT No. 424

## WATER USE DETAILS

#### LOCATION OF POINT(S) OF DIVERSION

GROUND WATER	NWSW	Sec. 14, Twp 07S, Rge 29E,	POWER County
BENEFICIAL USE	DIVERSION RATE 0.15 CFS	VOLUME 35.6 AF	

#### SEASON OF USE

From	То
4/1	10/31

#### RENTERS PLACE OF USE: IRRIGATION

Twp	Rng	Sec		N	E			NV	N			SV	N			S	E		<b>T</b> 1 1
	Tung	000	NE	NW	SW	SE	NE	NW	SW	SE	NE	NW	SW	SE	NE	NW	SW	SE	Totals
07S	29E	15													3.7	2.7	2.5		8.9

Total Acres: 8.9

### RENTAL AGREEMENT CONDITIONS OF ACCEPTANCE

- 1. The use of water under this agreement shall be subject to the provisions of Idaho Code § 42-1766.
- 2. Rental of the specified right from the bank does not, in itself, confirm the validity of the right or any elements of the water right, or improve the status of the right including the notion of resumption of use. It does not preclude the opportunity for review of the validity of this water right in any other department application process.
- 3. Use of water under this agreement does not constitute a dedication of the water to renter's place of use, and upon expiration of this agreement, the points of diversion and place of use of the water shall revert to those authorized under the water right and/or again be available to rent from the bank.
- 4. Use of water under this agreement shall not prejudice any action of the Department in its consideration of an application for transfer or permit filed by the applicant for this same use.
- 5. Renter agrees to comply with all applicable state and federal laws while using water under this agreement.
- 6. Renter agrees to hold the Board, the Director and the state of Idaho harmless from all liability on account of negligent acts of the renter while using water.
- 7. Renter acknowledges and agrees that the Director may terminate authorization for the use of a water right based on a water right's priority date.
- 8. Failure of the renter to comply with the conditions of this agreement is cause for the Director to rescind approval of the rental agreement.
- 9. This right when combined with all other rights shall provide no more than 0.02 cfs per acre nor more than 4.0 afa per acre at the field headgate for irrigation of the place of use.
- 10. Use of water under this right may be regulated by a watermaster with responsibility for the distribution of water among appropriators within a water district. At the time of this approval, this water right is within State Water District No. 120.

#### WATER SUPPLY BANK RENTAL AGREEMENT No. 424

- 11. Prior to the diversion and use of water under this rental agreement, the renter shall install and maintain acceptable measuring device(s) at the authorized point(s) of diversion in accordance with Department specifications, or shall obtain an approved variance from the Department to determine the amount of water diverted from power records or to maintain an existing measuring device.
- 12. Pursuant to Idaho Code § 42-1412(6), this water right is subject to such general provisions necessary for the definition of the rights or for the efficient administration of water rights as determined by the Snake River Basin Adjudication court in the final unified decree entered 08/26/2014.
- 13. Prior to December 31 of each year, the Board may review this rental agreement to determine whether it is consistent with the management plan that may be approved for the Eastern Snake Plain Aquifer Ground Water Management Area ("ESPA GWMA Plan") pursuant to Idaho Code § 42-233b. The Board may cancel this rental agreement if the Board determines it is not consistent with the ESPA GWMA plan. If this rental agreement is canceled, the cancellation shall not take effect until December 31 of the year in which the rental agreement is canceled.
- 14. This rental agreement does not authorize the construction of a well.

# Idaho Water Resource Board Attachment to Water Supply Bank Rental Agreement No. 424

Effective until December 31, 2023

This map depicts the **rental place of use** pursuant to the rental agreement and is attached to the agreement solely for illustrative purposes.



Ō

QQ

800

1,600

# APPLICATION TO RENT WATER FROM THE BOARD'S WATER SUPPLY BANK

RECEIVED MAR 0 2 2020 DEPARTMENT OF WATER RESOURCES

Yes 🔽

No 🗌

Applicant Name: Heritage Farms LLC

#### Is this application being submitted with a lease application as a lease/rental package? If yes, specify companion water rights in Section 4

This application must be completed according to the minimum requirement checklist below. This checklist is part of the rental application and must be included with the rental application. Applications that do not meet the minimum requirements will not be placed in the processing queue and may be returned until all minimum requirements have been met.

Rental applications should be submitted well in advance of the desired start date for the use of rental water. Rental applications may be processed as early as November 1 of the year prior to the intended use of rental water. Any rental application received on or before November 1 for use in the next year will be assigned a received date of November 1. Rental applications submitted more than one year in advance of the proposed start date for the use of rental water will not be accepted and will be returned to applicants. Rental applications may be returned to applicants if the desired start date for the use of rental water cannot be accommodated by the Water Supply Bank. Rental requests will not be accepted once the rental season of use period has concluded.

One rental application per beneficial use of water. For multiple beneficial uses of water, separate rental requests should be submitted for each unique beneficial use of water. One rental application can be submitted if you propose to rent water from multiple sources.

For additional instructions on completing a rental application, visit the Bank's website at http://idwr.idaho.gov/water supply bank.

			MINIMUM REQUIREMENT CHECKLIST
			Check All Items as Either Attached (Yes) or Not Applicable (N/A)
		Yes	
		$\checkmark$	Completed Application to Rent Water from the Board's Water Supply Bank
		$\checkmark$	Confirmation that this form has been printed single sided, per requirement of the Water Supply Bank
Attachment	N/A	Yes	
2		V	A map showing the proposed point(s) of diversion, place(s) of use, and water diversion and distribution systems proposed to be used with your rental request
3A		$\checkmark$	Detailed information on a proposed use of rental water
3F		$\checkmark$	Authorization from the owner/operator of the rental point(s) of diversion
3Н		$\checkmark$	Water modeling to account for the impacts of the rental request
3J	$\checkmark$		Documents justifying a rate of flow greater than 0.02 cfs/acre
3K	$\checkmark$		Authorization from the owner/operator of the property at the proposed rental place(s) of use
<b>4B</b>		$\checkmark$	Explanation of how the rental water will sufficiently accomplish your rental purposes
4C		$\checkmark$	Explanation of consumptive use amounts for water rights experiencing a change in nature of use

Department Use Only - Proposed Water Right(s)

29-14015

#### **Application to Rent Water (Continued)**

## 1. CONTACT INFORMATION

A. Applicant Heritage Farms LLC	Α.	Applicant	Heritage	Farms LLC	
---------------------------------	----	-----------	----------	-----------	--

	Mailing Addres	s 2043 E Center St Pocatello, Idaho	0 83201-3300 City		State	Zin Cada		
	Email Address	dirk.driscoll@driscollbros.com	Chy		State Zip Code 208-226-5235			
B.	If yes, repres provide their	on being completed by an authorized rep entatives (includes company employees if t information below if they desire to be includ Thomas J. Budge	he applicant is a colled on correspondent	ntative on behalf of the applicant? Yes plicant is a corporation, as well as legal counsel or consultan correspondence with the rental applicant.			No 🔲 s) should	
	Organization R	acine Olsen	Relation	Professional Title Attorney Relationship to Applicant Attorney				
	•	s PO Box 1391, Pocatello, Idaho 83	204-1391					
	Email Address	tjb@recinelaw.net		Phone Number 208-232-6101				

#### 2. MAP

Create a map of the proposed point(s) of diversion, place(s) of use and water diversion, delivery and distribution systems. Make sure the rental place of use is outlined and annotated with legal land descriptions (Township, Range, Section and Quarter-Quarters) or with GPS coordinates. For irrigation purposes, mark the number of acres you desire to irrigate. Attach the map to this application and label it Attachment 2.

# 3. DESCRIPTION OF PROPOSED USE FOR RENTAL WATER

- A. Describe why you desire to rent water and provide a detailed description of your proposed use. If the proposed use is not for irrigation, describe in detail how you determined the amount of rental water required. If the space below is insufficient, attach additional sheets as required and label them Attachment 3A: Water is needed to irrigate the pivot corner areas.
- B. Enter the desired and/or minimum rates of flow, volume, or irrigable acres requested for your rental purposes:

Desired Rate	Desired Volume	Minimum Rate*	Minimum Volume*	Desired Acres
(Cubic Feet/Second)	(Acre-Foot)	(Cubic Feet/Second)	(Acre-Foot)	(if applicable)
0.13 CFS	<b>31.1</b> Af	0.13 CFS	<b>31</b> .1 AF	<b>8.9</b> AC

\* Sometimes water rights provide an exceptionally low rate per acre and/or low volume per acre. This section is meant to establish an acceptable range of water sufficient for your proposed water use. Please see question 4B and complete if necessary.

C. This section must be completed in full. Enter the proposed start date and latest possible start date for using rental water as well as the number of years you would like to rent water. The latest possible start is the latest possible date by which you would be willing to pay for a rental and be able to benefit from utilizing rental water.

Desired Start Date (month/day/year)	Latest Possible Start Date (month/day/year)	Rent	ark Des al Dura endar Y	ation	application can	reference if rental not be processed est possible start?
4/1/2020	6/30/2020	□ 2		<b>√</b> 4	Process application as soon as possible	Return application to applicant

\* The number of years permissible for a rental is subject to the lease contract duration for the water right(s) being rented.

\* Per Idaho Code 42-201, it is unlawful to divert or use water without a valid water right. Water Supply Bank rental applicants are not authorized to utilize rental water prior to the execution of an approved rental agreement. Rental requests may be returned to applicants if no water is available from the Bank to fulfill a rental request.

#### **Application to Rent Water (Continued)**

D.	Describe your water distribution system and how rental water will be delivered from the point(s) of diversion	(POD) to the
	proposed place of use (POU):	. ,
	Fridetine could be added a state to a set	

Existing well, mainlines and delivery systems.

E. Describe the physical type (pump, headgate, etc.) and location of the POD from which rental water is proposed to be diverted:

POD Description	Water Source	Other Water Rights Diverted from this POD
Well	Ground Water	35-8605A

If the POD(s) above are located where water is turned into a canal, lateral or ditch, or if they are located on your property but are serviced by water that is delivered via a canal, lateral or ditch, your rental request must include documented authorization from all relevant canal companies, irrigation districts and/or water delivery entities, confirming that they consent to your diversion of water from their system.

- F. Has documented consent from all relevant water delivery entities been obtained?
   Yes
   N/A

   If yes, include documented consent as Attachment 3F.
   Yes
   N/A
- G. Do any POD(s) identified in Question 3E divert from a water source that may require water modeling? Yes 🖌 No 🗌 Refer to the Water Modeling Requirements Information Sheet to determine if a rental POD may require water modeling.
- H. Has water modeling been provided with your rental request?
   Yes
   Yes
   N/A

   If yes, label modeling Attachment 3 H.
   Rental applications that require modeling will be returned if modeling is not provided.
   Yes
   N/A
- I. Specify the desired beneficial use of water and the requested season of use or number of acres required:

✓ Irrigation \_\_\_\_\_\_ (number of acres) Duration: Subject to IDWR standard seasons of use

Commercial from: \_\_\_\_\_ (mm/dd) to: \_\_\_\_\_ (mm/dd)

Stockwater from: \_\_\_\_\_\_ (mm/dd) to: \_\_\_\_\_\_ (mm/dd)

 Industrial
 from:
 (mm/dd)
 to:
 (mm/dd)

Other:

\_\_\_\_\_ from: \_\_\_\_\_ (mm/dd) to: \_\_\_\_\_ (mm/dd)

- J. For irrigation uses, do you propose to divert water at a rate greater than 0.02 cfs/acre? N/A Yes No V If yes, justify the rate of flow and attach any supporting documents as Attachment 3J. Justification may include information on soil composition, conveyance losses, crop type, irrigation systems, public access areas, etc. A rate of 0.03 cfs/acre is permissible for irrigation of 5 acres or less.
- K. Do you own the land at the proposed rental place of use (POU)? Yes 🔽 No 🗌 If no, attach documentation from the POU owner/operator confirming your authorization to use the POU and label it Attachment 3K.
- L. List all other water rights and sources of water at the rental place of use for the same purpose, including privately owned water rights and water received from a municipal supplier, an irrigation district, a canal company or any other water delivery entity. Explain why additional water is required: 35-8605A

# **Application to Rent Water (Continued)**

#### 4. RENTAL REQUESTS FOR SPECIFIC WATER RIGHTS

A. Are you requesting to rent specific water rights?

If yes, specify below the elements of the water rights you are requesting to rent. If no, continue to Question 4B.

**Important Information:** Diversion rates and volumes sought for rent must be proportionate to the per acre diversion rates and per acre volume limits of the water right under lease contract to the Water Supply Bank. Prior to completing this section, applicants should review all water right lease contracts and any active rental agreements to determine which elements of a water right are available to satisfy a rental request. Lease and rental documents are searchable via <u>IDWR's website</u>.

Water rights identified below must either already be leased to the Bank or a lease proposal should accompany this rental request. **Rental requests for water rights not yet leased to the Bank will be returned if companion lease applications are not provided with the rental request.** For leased rights featuring combined limits, rentals must be consistent with combined diversion rate, volume or acre limits. Combined limits should be listed on a row below water right numbers.

Water Right E	lements Leased to	Water Supp	oly Bank		Lease rental	Water Supp	oly Bank Ren	tal Request
Water Right Number (leave blank if sub-total of combined limits)	Nature of Use	Diversion Rate (CFS)	Volume (AF)	Acres (AC)	Leased totals, minus water right rental agreements, equals water	Diversion Rate (CFS)	Volume (AF)	Acres (AC)
29-14015	Irrigation	2.46	586.4	167.9	minu ents, c	0.29	68.1	19.5
					us wate equals			
					er right s water			
					ht ele er rig			
					ment ht ele			
					elements involved in active right elements available for			
					olved s ava			
					ved in act available			
					rent			
Applicants must ensure do not exceed the rate	per acre and vol				TOTAL	0.29	68.1	19.5
rights leased to the Wate	er Supply Bank					CFS	AF	AC

\*Attach multiple copies of this page if space above is insufficient to list all water rights requested to be rented on this application.

B. If water right conditions, combined limits, or the sum of all water right elements being requested provide an unconventional duty of water (e.g., an unusually low rate per acre or volume per acre for irrigation use), explain how your proposed rental will sufficiently accomplish your intended purposes. Attach a separate page if space is insufficient and label it Attachment 4B: N/A

C. Does your rental request propose to change the nature of use for any water right(s) being rented? Yes No 🗸 If yes, explain how the water right(s) will be converted to new uses. Include the historic, consumptive use amounts for the water right being rented if you have it, as well as the new consumptive use amount for your proposed beneficial use. If space below is insufficient, attach a separate page and label it Attachment 4C:

Yes 🗸 No 🗌

#### **Application to Rent Water (Continued)**

#### 5. ADDITIONAL INFORMATION

A. Is this the first time that rental water is being requested for this purpose at the rental place of use? Yes No If no, list previous rental requests/agreements and explain why you have not secured a permanent water right for your needs: Water was rented in 2017, 2018 and 2019 for this property. A permanent water right is being sought after.

B.	Have you or do you intend to submit an application for permit or transfer proposing a similar use as this re If yes, describe: When a permanent water right can be secured.	ntal? Yes	7	No 🗌
C.	Was this rental application submitted in response to a Notice of Violation (NOV) or a pending NOV? If yes, describe the date and location of the NOV.	Yes		No 🗸
D.	Additional Information None.			

#### DECLARATION

I hereby assert that the information contained in this application is true to the best of my knowledge. I understand that any willful misrepresentations made in this application may result in rejection of the application or cancellation of an approval. I understand that if this rental application is approved, it will be subject to the provisions of Section 42-1766, Idaho Code and all applicable state and federal laws. I understand that the submission of a rental application provides no guarantee for approval of a rental agreement. I also understand that, per Idaho Code 42-201, it is unlawful to divert or use water without a valid water right and that I am not authorized to utilize water as proposed in this application prior to the execution of an approved rental agreement.

Signature of Applicant

Signature of Representative

Brock Driscoll

2/20/2020 Date

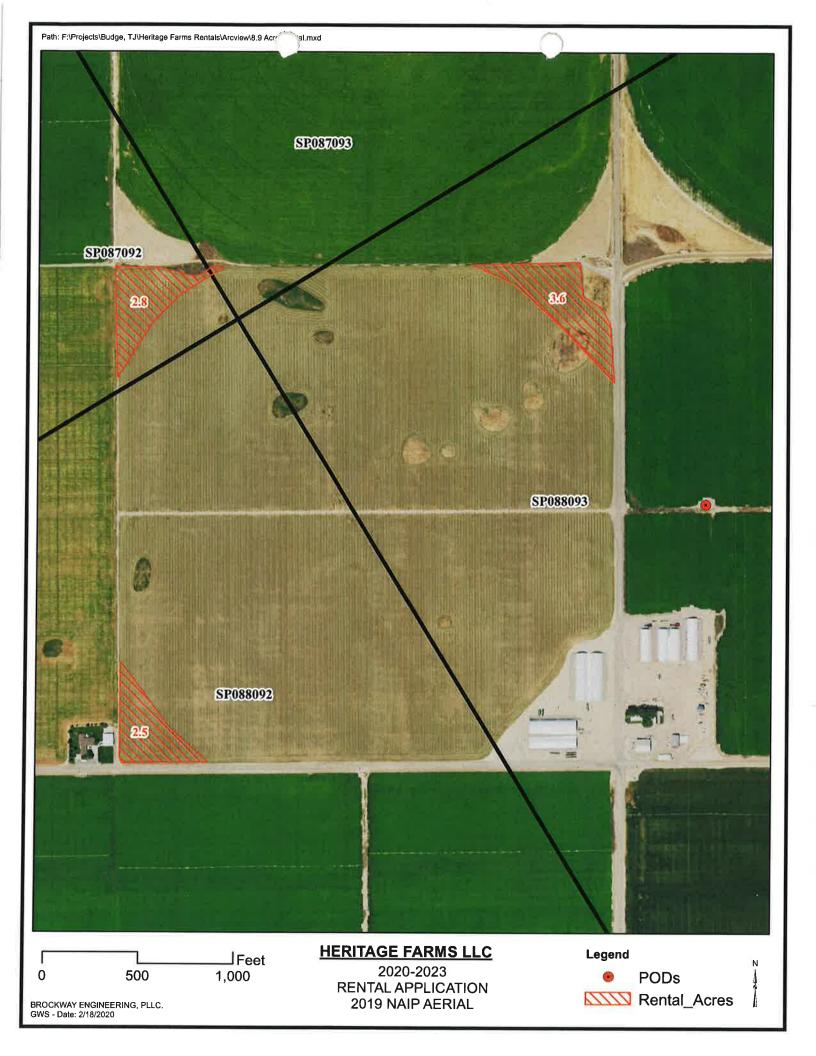
Printed Name of Applicant

Date

Mail to:

Printed Name of Representative

Idaho Department of Water Resources P.O. Box 83720 Boise, ID 83720-0098



### Mitigation Analysis Period

		AF/1:					45.00	122		1212			n Depleti					
							AF/T:	0.0	0.0	0.0	0.01	0.1	0.0	0.0	0.0	0.0	0.0	0.0
e-Way Ar	nalysis of Inde	pendent Tra	Insfers		and the second second		123				ALC: NOT				1	1 2817		
Transf	for 4 -								100,0%	Pre-SS	35.6 AFA	8.9 Acres						
1101131									100.0%	Post-SS	35.6 AFA	8.9 Acres						
VR No. Div	v. Rate Con Vol.							Impact by Reach	(AF/Trimester)									
	(CFS) (AFA)	No, of Irr. Acres	Priority	POD	Dedicated Vol.	Model		Ashton to	Heise to	Shelley to	Nr Blekft To	Neeley to	Dev. Wbl. To	Buhi to	1000 Spr	1000 Spr to	Malad	Malad I
	Proposed Stea			Location	AFA/ AFT	Node	3	Rexburg	Shelley	Nr Blokft	Neeley	Minidoka	Buhl	1000 Spr		Malad		Bancro
	rioposed oter	by othe m	pacts ronov	ving transfer			20.00							_				
							2018-55	0.18	0,53	1.62	5.37	0.13	0.30	0_35	0.15	0.10	0.09	0,01
ansfer: W	Vorst Case Tra	sient State	Impacts fol	lowing Transfe	er		100000	0,18	0.53	1,62	5 37	0.13	0.30	0.35	0.15	0.10	0.09	0.01
							26.73	0.18	0.53	1.62	5.37	0.13	0.30	0.25	0.45			
							Proph 128	0.18	0.53	1.63	5.38	0.19	0.30	0.35	0.15	0.10	0.09	0.01
					6			0.10	0.00	1,05	5.50	0.19	0.34	0.39	0.17	0.11	0.10	0.01
			Stee	ady State Analysis	Mitigation Check	1 -> 10% of Hist	orical	0%	0%	0%	0%	0.0%	0.0%	0.0%	0.0%	0.0%	0%	0%
					Mitigation Check			0.0	0.0	0.0	0.0	0.00	0.00	0.00	0.00	0.00	0,00	0.0
					Mitigation Check			2.0%	6.0%	18.4%	60.8%	1.5%	3.4%	3,9%	1.7%	1.1%	1.0%	0.1%
						Mitigation Vol. R	Required?:	NO 0.00	NO 0.00	NO	NO	NO	NO	NO	NO	NO	NO	NO
						muganon vol. ro	ad a (ac-tr):	0.00	0.00	0.00	0.00	0.00	0.00	0.00	0.00	0.00	0.00	0.00
			Transi	ent State Analysis	Mitigation Check	1 ->10% of Hist	orical	0.0%	0.0%	0.1%	0.2%	44.7%	12,1%	13.6%	10.4%	13.3%	12.7%	12.29
					Mitigation Check	2 > 2 AF/T:		0.0	0.0	0.0	0.0	0.08	0.04	0.05	0.02	0.0	0.0	0.0
						Mitigation	Required?:	NO	NO	NO	NO	NO	NO	NO	NO	NO	NO	NO
ood Me						Mitigation Vol. R		0.00	0.00	0.00	0.01	0.06	0.04	0.05	0.02	0.01	0.01	0.00
-									0.0%	Pre-SS	0.0 AFA	0.0 Acres			0.02	0.07	0.01	0.00
Transf	fer 2 :								0.0%	Post-SS	0.0 AFA	0.0 Acres		0_0 Acres				
R No. Div	v. Rate Con. Vol.	No. of Irr.	Priority	POD	B. F. ( 11/1			Impact by Reach										
	CFS) (AFA)	Acres	Date	Location	AFA/ AFT	Model		Ashton to Rexburg	Heise to Shelley	Shelley to Nr Blokft	Nr Bickft To	Neeley to	Dev. Wbl. To	Buhi to	1000 Spr	1000 Spr to	Malad	Malad t
	roposed Stead				2.0.2.1	14000	2	Headurg	Sheries	INF BICKIL	Neeley	Minidoka	Buhl	1000 Spr		Malad		Bancrol
							10663	0.00	0.00	0.00	0.00	0.00	0.00	0.00	0.00	0.00	0.00	0.00
							Pain-85	0.00	0.00	0.00	0.00	0.00	0.00	0.00	0.00	0.00	0.00	0.00
	Worst Case Tr	ansient Stat	te impacts f	ollowing Trans	sfer													5.00
ansfer 1: 1							2923	0.00	0,00	0.00	0.00	0.00	0.00	0.00	0.00	0.00	0.00	0.00
ansfer 1:							20070	0.00	0.00	0.00	0.00	0.00	0.00	0.00	0.00	0.00	0.00	0.00
ansfer 1:		_							0.0%	0.0%	0.0%	0.04	0.00	0.00	0.00	0.00		
ansfer 1:			Stee	dy State Anatusia	Mitigation Churk	1 - >10% of birt	nical				0,036	0.0%	0.0%	0.0%	0.0%	0.0%	0.0%	0.0%
ansfer 1:			Stee	idy State Analysis	Mitigation Check Mitigation Check		orical:	0.0%			0.0	0.0	0.00			0.0		0.0
ansfer 1:			Stee	idy State Analysis	Mitigation Check			0.0%	0.0	0.0	0.0	0.0	0.00	0.00	0.00	0.0	0.0	0.0
ansfer 1:			Stee	idy State Analysis	Mitigation Check	2: > 2 AF/T: 3 - >10% of Tota		0.0	0.0		0.0 0.0% NO	0.0%	0.0%	0.0%	0.0%	0.0%	0.0%	0.0%
ansfer 1:			Stee	idy State Analysis	Mitigation Check Mitigation Check	2: > 2 AF/T: 3 - >10% of Tota	l: Required?:	0.0 0.0%	0.0 0.0%	0.0	0.0%							
ansfer 1:					Mitigation Check Mitigation Check	2: > 2 AF/T: 3 - >10% of Tota Mitigation Mitigation Vol. Re	l: Required?: bgid (ac-ft):	0.0 0.0% NO 0.0	0.0 0.0% NO 0.0	0.0 0.0% NO 0.0	0.0% NO 0.0							
ansfer 1:					Mitigation Check	2: > 2 AF/T: 3 - >10% of Tota Mitigation Mitigation Vol. Rr 1 - >10% of Hist	l: Required?: bgid (ac-ft):	0.0 0.0% NO 0.0	0.0 0.0% NO 0.0	0.0 0.0% NO 0.0	0.0% NO 0.0							
ansfer 1:					Mitigation Check Mitigation Check	2: > 2 AF/T: 3 - >10% of Tota Mitigation Mitigation Vol. Rr 1 - >10% of Hist	l: Required?: bgid (ac-ft):	0.0 0.0% NO 0.0	0.0 0.0% NO 0.0	0.0 0.0% NO 0.0	0.0% NO 0.0	0.0% NO						
ansfer 1:					Mitigation Check	2: > 2 AF/T: 3 - >10% of Tota Mitigation Mitigation Vol. Rr 1 - >10% of Hist	l: Required?: mid (acift): prical:	0.0 0.0% NO 0.0	0.0 0.0% NO 0.0	0.0 0.0% NO 0.0	0.0% NO 0.0							

.

		ENHAN HO - IDAHO W	<b>CED GR</b> ATER RESOL				TRANSI IDAHO DEP
	is color are or user entrie	S					
SIMULATIO "UPDATE YEAR	DATES" BUTTON 1950	TRANSFER NO:		1	2	3	
SEASON	SPRING •						
ENTER CE ROW COLUMN	LL LOCATIONS: 'TO' CELL 88 93			'FROM3' CELL		8.9	26.7
TRIMESTER	TO WELL	FRO	M1 WELL	FROM2 V	VELL	FROM3	
OF	Projected Use	With Transfer	Without Transfer		Without Transfer		Without Transfe
ACTIVITY	AF/TRIMESTER	AF/TRIMESTER	AF/TRIMESTER	AF/TRIMESTER	AF/TRIMESTER	AF/TRIMESTER	AF/TRIMESTER
SPR 1950	0.0	0.0	0.0	0.0	0.0	0.0	0.0
SUM 1950	0.0	0.0	0.0	0.0	0.0	0.0	0.0
WIN 1950	0.0	0.0	0.0	0.0	0.0	0.0	0.0
SPR 1951	0.0	0.0	0.0	0.0	0.0	0.0	0.0
SUM 1951	0.0	0.0	0.0	0.0	0.0	0.0	0.0
VIN 1951	0.0	0.0	0.0	0.0	0.0	0.0	0.0
PR 1952	0.0	0.0	0.0	0.0	0.0	0.0	0.0
UM 1952	0.0	0.0	0.0	0.0	0.0	0.0	0.0
VIN 1952	0.0	0.0	0.0	0.0	0.0	0.0	0.0
PR 1953	0.0	0.0	0.0	0.0	0.0	0.0	0.0
UM 1953	0.0	0.0	0.0	0.0	0.0	0.0	0.0
VIN 1953	0.0	0.0	0.0	0.0	0.0	0.0	0.0
PR 1954	0.0	0.0	0.0	0.0	0.0	0.0	0.0
UM 1954	0.0	0.0	0.0	0.0	0.0	0.0	0.0
VIN 1954	0.0	0.0	0.0	0.0	0.0	0.0	0.0
PR 1955	0.0	0.0	0.0	0.0	0.0	0.0	0.0
UM 1955	0.0	0.0	0.0	0.0	0.0	0.0	0.0
VIN 1955	0.0	0.0	0.0	0.0	0.0	0.0	0.0
PR 1956	0.0	0.0	0.0	0.0	0.0	0.0	0.0
UM 1956 /IN 1956	0.0	0.0	0.0	0.0	0.0	0.0	0.0
PR 1956		0.0	0.0	0.0	0.0	0.0	0.0
UM 1957	0.0	0.0	0.0	0.0	0.0	0.0	0.0
/IN 1957	0.0	0.0	0.0	0.0	0.0	0.0	0.0
PR 1958	0.0	0.0	0.0	0.0	0.0	0.0	0.0
UM 1958	0.0	0.0	0.0	0.0	0.0	0.0	0.0
/IN 1958	0.0	0.0	0.0	0.0	0.0	0.0	0.0
PR 1959	0.0	0.0	0.0	0.0	0.0	0.0	0.0
UM 1959	0.0	0.0	0.0	0.0	0.0	0.0	0.0
/IN 1959	0.0	0.0	0.0	0.0	0.0	0.0	0.0
PR 1960	0.0	0.0	0.0	0.0	0.0	0.0	0.0
JM 1960	0.0	0.0	0.0	0.0	0.0	0.0	0.0
'IN 1960	0.0	0.0	0.0	0.0	0.0	0.0	0.0
PR 1961	0.0	0.0	0.0	0.0	0.0	0.0	0.0
JM 1961	0.0	0.0	0.0	0.0	0.0	0.0	0.0
'IN 1961	0.0	0.0	0.0	0.0	0.0	0.0	0.0
PR 1962	0.0	0.0	0.0	0.0	0.0	0.0	0.0
JM 1962	0.0	0.0	0.0	0.0	0.0	0.0	0.0
/IN 1962	0.0	0.0	0.0	0.0	0.0	0.0	0.0
PR 1963	0.0	0.0	0.0	0.0	0.0	0.0	0.0
UM 1963	0.0	0.0	0.0	0.0	0.0	0.0	0.0
/IN 1963	0.0	0.0	0.0	0.0	0.0	0.0	0.0

1 1							
SPR 1964	0.0	0.0	0.0	0.0	0.0	0.0	0.0
SUM 1964	0.0	0.0	0.0	0.0	0.0	0.0	0.0
WIN 1964	0.0	0.0	0.0	0.0	0.0	0.0	0.0
SPR 1965	0.0	0.0	0.0	0.0	0.0	0.0	0.0
SUM 1965	0.0	0.0	0.0	0.0	0.0	0.0	0.0
WIN 1965	0.0	0.0	0.0	0.0	0.0	0.0	0.0
SPR 1966	0.0	0.0	0.0	0.0	0.0	0.0	0.0
SUM 1966	0.0	0.0	0.0	0.0	0.0	0.0	0.0
WIN 1966	0.0	0.0	0.0	0.0	0.0	0.0	0.0
SPR 1967	0.0	0.0	0.0	0.0	0.0	0.0	0.0
SUM 1967	0.0	0.0	0.0	0.0	0.0	0.0	0.0
WIN 1967	0.0	0.0	0.0	0.0	0.0	0.0	0.0
SPR 1968	0.0	0.0	0.0	0.0	0.0	0.0	0.0
SUM 1968	0.0	0.0	0.0	0.0	0.0	0.0	0.0
WIN 1968	0.0	0.0	0.0	0.0	0.0	0.0	0.0
SPR 1969	0.0	0.0	0.0	0.0	0.0	0.0	0.0
SUM 1969	0.0	0.0	0.0	0.0	0.0	0.0	0.0
WIN 1969	0.0	0.0	0.0	0.0	0.0	0.0	0.0
SPR 1970	0.0	0.0	0.0	0.0	0.0	0.0	0.0
SUM 1970	0.0	0.0	0.0	0.0	0.0	0.0	0.0
WIN 1970	0.0	0.0	0.0	0.0	0.0	0.0	0.0
SPR 1971	0.0	0.0	0.0				
SUM 1971	0.0	0.0	0.0	0.0	0.0	0.0	0.0
WIN 1971	0.0	0.0		0.0	0.0	0.0	0.0
SPR 1971	0.0	0.0	0.0	0.0	0.0	0.0	0.0
				0.0	0.0	0.0	0.0
SUM 1972 WIN 1972	0.0	0.0	0.0	0.0	0.0	0.0	0.0
	0.0	0.0	0.0	0.0	0.0	0.0	0.0
SPR 1973	0.0	0.0	0.0	0.0	0.0	0.0	0.0
SUM 1973 WIN 1973	0.0	0.0	0.0	0.0	0.0	0.0	0.0
SPR 1973	0.0		0.0	0.0	0.0	0.0	0.0
		0.0	0.0	0.0	0.0	0.0	0.0
SUM 1974	0.0	0.0	0.0	0.0	0.0	0.0	0.0
WIN 1974	0.0	0.0	0.0	0.0	0.0	0.0	0.0
SPR 1975	0.0	0.0	0.0	0.0	0.0	0.0	0.0
SUM 1975	0.0	0.0	0.0	0.0	0.0	0.0	0.0
WIN 1975	0.0	0.0	0.0	0.0	0.0	0.0	0.0
SPR 1976	0.0	0.0	0.0	0.0	0.0	0.0	0.0
SUM 1976	0.0	0.0	0.0	0.0	0.0	0.0	0.0
WIN 1976	0.0	0.0	0.0	0.0	0.0	0.0	0.0
SPR 1977	0.0	8.9	8.9	0.0	0.0	0.0	0.0
SUM 1977	0.0	8.9	8.9	0.0	0.0	0.0	0.0
WIN 1977	0.0	8.9	8.9	0.0	0.0	0.0	0.0
SPR 1978	0.0	8.9	8.9	0.0	0.0	0.0	0.0
SUM 1978	0.0	8.9	8.9	0.0	0.0	0.0	0.0
WIN 1978	0.0	8.9	8.9	0.0	0.0	0.0	0.0
SPR 1979	0.0	8.9	8.9	0.0	0.0	0.0	0.0
SUM 1979	0.0	8.9	8.9	0.0	0.0	0.0	0.0
WIN 1979	0.0	8.9	8.9	0.0	0.0	0.0	0.0
SPR 1980	0.0	8.9	8.9	0.0	0.0	0.0	0.0
SUM 1980	0.0	8.9	8.9	0.0	0.0	0.0	0.0
WIN 1980	0.0	8.9	8.9	0.0	0.0	0.0	0.0
SPR 1981	0.0	8.9	8.9	0.0	0.0	0.0	0.0
SUM 1981	0.0	8.9	8.9	0.0	0.0	0.0	0.0
WIN 1981	0.0	8.9	8.9	0.0	0.0	0.0	0.0
SPR 1982	0.0	8.9	8.9	0.0	0.0	0.0	0.0
SUM 1982	0.0	8.9	8.9	0.0	0.0	0.0	0.0
WIN 1982	0.0	8.9	8.9	0.0	0.0	0.0	0.0
SPR 1983	0.0	8.9	8.9	0.0	0.0	0.0	0.0
SUM 1983	0.0	8.9	8.9	0.0	0.0	0.0	0.0
WIN 1983	0.0	8.9	8.9	0.0	0.0	0.0	0.0
SPR 1984	0.0	8.9	8.9	0.0	0.0	0.0	0.0
SUM 1984	0.0	8.9	8.9	0.0	0.0	0.0	0.0
WIN 1984	0.0	8.9	8.9	0.0	0.0	0.0	0.0
SPR 1985	0.0	8.9	8.9	0.0	0.0	0.0	0.0
SUM 1985	0.0	8.9	8.9	0.0	0.0	0.0	0.0
WIN 1985	0.0	8.9	8.9	0.0	0.0	0.0	0.0
SPR 1986	0.0	8.9	8.9	0.0	0.0	0.0	0.0
SUM 1986	0.0	8.9	8.9	0.0	0.0	0.0	0.0
WIN 1986	0.0	8.9	8.9	0.0	0.0	0.0	0.0
SPR 1987	0.0	8.9	8.9	0.0	0.0	0.0	0.0
SUM 1987	0.0	8.9	8.9	0.0	0.0	0.0	0.0
WIN 1987	0.0	8.9	8.9	0.0	0.0	0.0	0.0
SPR 1988	0.0	8.9	8.9	0.0	0.0	0.0	0.0
SUM 1988	0.0	8.9	8.9	0.0	0.0	0.0	0.0

lann una 🕅							
SPR 1989	0.0	8.9	8.9	0.0	0.0	0.0	0.0
SUM 1989	0.0	8.9	8.9	0.0	0.0	0.0	0.0
WIN 1989	0.0	8.9	8.9	0.0	0.0	0.0	0.0
SPR 1990	0.0	8.9	8.9	0.0	0.0	0.0	0.0
SUM 1990	0.0	8.9	8.9	0.0	0.0	0.0	0.0
WIN 1990	0.0	8.9	8.9	0.0	0.0	0.0	0.0
SPR 1991	0.0	8.9	8.9	0.0	0.0	0.0	0.0
SUM 1991	0.0	8.9	8.9	0.0	0.0	0.0	0.0
WIN 1991	0.0	8.9	8.9	0.0	0.0	0.0	0.0
SPR 1992	0.0	8.9	8.9	0.0	0.0	0.0	0.0
SUM 1992	0.0	8.9	8.9	0.0	0.0	0.0	0.0
WIN 1992	0.0	8.9	8.9	0.0	0.0	0.0	0.0
SPR 1993	0.0	8.9	8.9	0.0	0.0	0.0	0.0
SUM 1993	0.0	8.9	8.9	0.0	0.0	0.0	0.0
WIN 1993	0.0	8.9	8.9	0.0	0.0	0.0	0.0
SPR 1994	0.0	8.9	8.9	0.0	0.0	0.0	0.0
SUM 1994	0.0	8.9	8.9	0.0	0.0	0.0	0.0
WIN 1994	0.0	8.9	8.9	0.0	0.0	0.0	0.0
SPR 1995	0.0	8.9	8.9	0.0	0.0	0.0	0.0
SUM 1995	0.0	8.9	8.9	0.0	0.0	0.0	0.0
WIN 1995	0.0	8.9	8.9	0.0	0.0	0.0	0.0
SPR 1996	0.0	8.9	8.9	0.0	0.0	0.0	0.0
SUM 1996	0.0	8.9	8.9	0.0	0.0	0.0	0.0
WIN 1996	0.0	8.9	8.9	0.0	0.0	0.0	0.0
SPR 1997	0.0	8.9	8.9	0.0	0.0	0.0	0.0
SUM 1997	0.0	8.9	8.9	0.0	0.0	0.0	0.0
WIN 1997	0.0	8.9	8.9	0.0	0.0	0.0	0.0
SPR 1998	0.0	8.9	8.9	0.0	0.0	0.0	0.0
SUM 1998	0.0	8.9	8.9	0.0	0.0	0.0	0.0
WIN 1998	0.0	8.9	8.9	0.0	0.0	0.0	0.0
SPR 1999	0.0	8.9	8.9	0.0	0.0	0.0	0.0
SUM 1999	0.0	8.9	8.9	0.0	0.0	0.0	0.0
WIN 1999	0.0	8.9	8.9	0.0	0.0	0.0	0.0
SPR 2000	0.0	8.9	8.9	0.0	0.0	0.0	0.0
SUM 2000	0.0	8.9	8.9	0.0	0.0	0.0	0.0
WIN 2000	0.0	8.9	8.9	0.0	0.0	0.0	0.0
SPR 2001	0.0	8.9	8.9	0.0	0.0	0.0	0.0
SUM 2001	0.0	8.9	8.9	0.0	0.0	0.0	0.0
WIN 2001	0.0	8.9	8.9	0.0	0.0	0.0	0.0
SPR 2002	0.0						0.0
		8.9	8.9	0.0	0.0	0.0	
SUM 2002	0.0	8.9	8.9	0.0	0.0	0.0	0.0
WIN 2002		8.9	8.9	0.0	0.0	0.0	
SPR 2003	0.0	8.9	8.9	0.0	0.0	0.0	0.0
SUM 2003	0.0	8.9	8.9	0.0	0.0	0.0	0.0
WIN 2003	0.0	8.9	8.9	0.0	0.0	0.0	0.0
SPR 2004	0.0	8.9	8.9	0.0	0.0	0.0	0.0
SUM 2004	0.0	8.9	8.9	0.0	0.0	0.0	0.0
WIN 2004	0.0	8.9	8.9	0.0	0.0	0.0	0.0
SPR 2005	0.0	8.9	8.9	0.0	0.0	0.0	0.0
SUM 2005	0.0	8.9	8.9	0.0	0.0	0.0	0.0
WIN 2005	0.0	8.9	8.9	0.0	0.0	0.0	0.0
SPR 2006	0.0	8.9	8.9	0.0	0.0	0.0	0.0
SUM 2006	0.0	8.9	8.9	0.0	0.0	0.0	0.0
WIN 2006	0.0	8.9	8.9	0.0	0.0	0.0	0.0
SPR 2007	0.0	8.9	8.9	0.0	0.0	0.0	0.0
SUM 2007	0.0	8.9	8.9	0.0	0.0	0.0	0.0
WIN 2007	0.0	8.9	8.9	0.0	0.0	0.0	0.0
SPR 2008	0.0	8.9	8.9	0.0	0.0	0.0	0.0
SUM 2008	0.0	8.9	8.9	0.0	0.0	0.0	0.0
WIN 2008	0.0	8.9	8.9	0.0	0.0	0.0	0.0
SPR 2009	0.0	8.9	8.9	0.0	0.0	0.0	0.0
SUM 2009	0.0	8.9	8.9	0.0	0.0	0.0	0.0
WIN 2009	0.0	8.9	8.9	0.0	0.0	0.0	0.0
SPR 2010	0.0	8.9	8.9	0.0	0.0	0.0	0.0
SUM 2010	0.0	8.9	8.9	0.0	0.0	0.0	0.0
WIN 2010	0.0	8.9	8.9	0.0	0.0	0.0	0.0
SPR 2011	0.0	8.9	8.9	0.0	0.0	0.0	0.0
SUM 2011	0.0	8.9	8.9	0.0	0.0	0.0	0.0
WIN 2011	0.0	8.9	8.9	0.0	0.0	0.0	0.0
SPR 2012	0.0	8.9	8.9	0.0	0.0	0.0	0.0
SUM 2012	0.0	8.9	8.9	0.0	0.0	0.0	0.0
WIN 2012	0.0	8.9	8.9	0.0	0.0	0.0	0.0
SPR 2013	0.0	8.9	8.9	0.0	0.0	0.0	0.0
	0.0						0.0
	0.0	0 0	0.0	0.0	0.0	0.0	0.0
SUM 2013 WIN 2013	0.0	8.9 8.9	8.9 8.9	0.0	0.0	0.0	0.0

	0.0	1 0.0	0.0		1 0.0	T	1 0.0
SPR 2014	0.0	8.9	8.9	0.0	0.0	0.0	0.0
SUM 2014 WIN 2014	0.0	8.9	8.9 8.9	0.0	0.0	0.0	0.0
SPR 2015	0.0	8.9	8.9	0.0	0.0	0.0	0.0
SUM 2015	0.0	8.9	8.9	0.0	0.0	0.0	0.0
WIN 2015	0.0	8.9	8.9	0.0		0.0	0.0
SPR 2016	0.0	8.9	8.9	0.0	0.0	0.0	0.0
SUM 2016	0.0					0.0	
WIN 2016	0.0	8.9 8.9	8.9	0.0	0.0	0.0	0.0
	0.0		8.9		0.0		
SPR 2017		8.9		0.0	0.0	0.0	0.0
SUM 2017	0.0	8.9	8.9	0.0	0.0	0.0	0.0
WIN 2017	0.0	8.9	8.9	0.0	0.0	0.0	0.0
SPR 2018	0.0	8.9	8.9	0.0	0.0	0.0	0.0
SUM 2018	0.0	8.9	8.9	0.0	0.0	0.0	0.0
WIN 2018 SPR 2019	0.0	8.9	8.9	0.0	0.0	0.0	0.0
			8.9	0.0		0.0	
SUM 2019	0.0	8.9	8.9	0.0	0.0	0.0	0.0
WIN 2019	0.0	8.9	8.9	0.0	0.0	0.0	0.0
SPR 2020	8.9	0.0	8.9	0.0	0.0	0.0	0.0
SUM 2020	8.9	0.0	8.9	0.0	0.0	0.0	0.0
WIN 2020	8.9	0.0	8.9	0.0	0.0	0.0	0.0
SPR 2021	8.9	0.0	8.9	0.0	0.0	0.0	0.0
SUM 2021	8.9	0.0	8.9	0.0	0.0	0.0	0.0
WIN 2021	8.9	0.0	8.9	0.0	0.0	0.0	0.0
SPR 2022	8.9	0.0	8.9	0.0	0.0	0.0	0.0
SUM 2022	8.9	0.0	8.9	0.0	0.0	0.0	0.0
WIN 2022	8.9	0.0	8.9	0.0	0.0	0.0	0.0
SPR 2023	8.9	0.0	8.9	0.0	0.0	0.0	0.0
SUM 2023	8.9	0.0	8.9	0.0	0.0	0.0	0.0
WIN 2023	8.9	0.0	8.9	0.0	0.0	0.0	0.0
SPR 2024	0.0	8.9	8.9	0.0	0.0	0.0	0.0
SUM 2024	0.0	8.9	8.9	0.0	0.0	0.0	0.0
WIN 2024	0.0	8.9	8.9	0.0	0.0	0.0	0.0
SPR 2025	0.0	8.9	8.9	0.0	0.0	0.0	0.0
SUM 2025	0.0	8.9	8.9	0.0	0.0	0.0	0.0
WIN 2025	0.0	8.9	8.9	0.0	0.0	0.0	0.0
SPR 2026	0.0	8.9	8.9	0.0	0.0	0.0	0.0
SUM 2026	0.0	8.9	8.9	0.0	0.0	0.0	0.0
WIN 2026 SPR 2027	0.0	8.9	8.9	0.0	0.0	0.0	0.0
	0.0	8.9	8.9	0.0	0.0	0.0	0.0
SUM 2027 WIN 2027	0.0	8.9	8.9	0.0	0.0	0.0	0.0
SPR 2028	0.0	8.9	8.9	0.0	0.0	0.0	0.0
			8.9	0.0	0.0		0.0
SUM 2028	0.0	8.9	8.9	0.0	0.0	0.0	0.0
WIN 2028 SPR 2029	0.0	8.9	8.9	0.0	0.0	0.0	0.0
		8.9	8.9	0.0	0.0	0.0	0.0
SUM 2029 WIN 2029	0.0	8.9 8.9	8.9	0.0	0.0	0.0	0.0
SPR 2030	0.0	8.9	8.9	0.0	0.0	0.0	0.0
SUM 2030	0.0	8.9	8.9	0.0	0.0	0.0	0.0
WIN 2030	0.0	8.9	8.9	0.0	0.0		0.0
SPR 2030	0.0	8.9	8.9		in the second	0.0	
SUM 2031	0.0	8.9	8.9	0.0	0.0	0.0	0.0
WIN 2031	0.0	8.9	8.9	0.0	0.0	0.0	0.0
SPR 2032	0.0	8.9	8.9	0.0	0.0	0.0	0.0
SUM 2032	0.0	8.9	8.9	0.0	0.0	0.0	0.0
WIN 2032	0.0	8.9	8.9	0.0	0.0	0.0	0.0
SPR 2033	0.0	8.9	8.9	0.0	0.0	0.0	0.0
SUM 2033	0.0	8.9	8.9	0.0	0.0	0.0	0.0
WIN 2033	0.0	8.9	8.9	0.0	0.0	0.0	0.0
SPR 2034	0.0	8.9	8.9	0.0	0.0	0.0	0.0
SUM 2034	0.0	8.9	8.9	0.0	0.0	0.0	0.0
WIN 2034	0.0	8.9	8.9	0.0	0.0	0.0	0.0
SPR 2035	0.0	8.9	8.9	0.0	0.0	0.0	0.0
SUM 2035	0.0	8.9	8.9	0.0	0.0	0.0	0.0
WIN 2035	0.0	8.9	8.9	0.0	0.0	0.0	0.0
SPR 2036	0.0	8.9	8.9	0.0	0.0	0.0	0.0
SUM 2036	0.0	8.9	8.9	0.0	0.0	0.0	0.0
WIN 2036	0.0	8.9	8.9	0.0	0.0	0.0	0.0
SPR 2036	0.0	8.9	8.9	0.0	0.0	0.0	0.0
	0.0	8.9	8.9	0.0	0.0	0.0	0.0
		0.9					
SUM 2037		00	0.0				
SUM 2037 WIN 2037	0.0	8.9	8.9	0.0	0.0	0.0	0.0
SUM 2037		8.9 8.9 8.9	8.9 8.9 8.9	0.0 0.0 0.0	0.0	0.0	0.0 0.0 0.0

Terrer III. F							
SPR 2039	0.0	8.9	8.9	0.0	0.0	0.0	0.0
SUM 2039	0.0	8.9	8.9	0.0	0.0	0.0	0.0
WIN 2039	0.0	8.9	8.9	0.0	0.0	0.0	0.0
SPR 2040	0.0	8.9	8.9	0.0	0.0	0.0	0.0
SUM 2040	0.0	8.9	8.9	0.0	0.0	0.0	0.0
WIN 2040	0.0	8.9	8.9	0.0	0.0	0.0	0.0
SPR 2041	0.0	8.9	8.9	0.0	0.0	0.0	0.0
SUM 2041	0.0	8.9	8.9	0.0	0.0	0.0	0.0
WIN 2041	0.0	8.9	8.9	0.0	0.0	0.0	0.0
SPR 2042	0.0	8.9	8.9	0.0	0.0	0.0	0.0
SUM 2042	0.0	8.9	8.9	0.0	0.0	0.0	0.0
WIN 2042	0.0	8.9	8.9	0.0	0.0	0.0	0.0
SPR 2043	0.0	8.9	8.9	0.0	0.0	0.0	0.0
SUM 2043	0.0	8.9	8.9	0.0	0.0	0.0	0.0
WIN 2043	0.0	8.9	8.9	0.0	0.0	0.0	0.0
SPR 2044	0.0	8.9	8.9	0.0	0.0	0.0	0.0
SUM 2044	0.0	8.9	8.9	0.0	0.0	0.0	0.0
WIN 2044	0.0	8.9	8.9	0.0	0.0	0.0	0.0
SPR 2045	0.0	8.9	8.9	0.0	0.0	0.0	0.0
SUM 2045	0.0	8.9	8.9	0.0	0.0	0.0	0.0
WIN 2045	0.0	8.9	8.9	0.0	0.0	0.0	0.0
SPR 2046	0.0	8.9	8.9	0.0	0.0	0.0	0.0
SUM 2046	0.0	8.9	8.9	0.0	0.0	0.0	0.0
WIN 2046	0.0	8.9	8.9	0.0	0.0	0.0	0.0
SPR 2047	0.0	8.9	8.9	0.0	0.0	0.0	0.0
SUM 2047	0.0	8.9	8.9	0.0	0.0	0.0	0.0
WIN 2047	0.0	8.9	8.9	0.0	0.0	0.0	0.0
SPR 2048	0.0	8.9	8.9	0.0	0.0	0.0	0.0
SUM 2048	0.0	8.9	8.9	0.0	0.0	0.0	0.0
WIN 2048	0.0	8.9	8.9	0.0	0.0	0.0	0.0
SPR 2049	0.0	8.9	8.9	0.0	0.0	0.0	0.0
SUM 2049	0.0	8.9	8.9	0.0	0.0	0.0	0.0
WIN 2049	0.0	8.9	8.9	0.0	0.0	0.0	0.0
SPR 2050	0.0	8.9	8.9	0.0	0.0	0.0	0.0
SUM 2050	0.0	8.9	8.9	0.0	0.0	0.0	0.0
WIN 2050	0.0	8.9	8.9	0.0	0.0	0.0	0.0
SPR 2051	0.0	8.9	8.9	0.0	0.0	0.0	0.0
SUM 2051	0.0	8.9	8.9	0.0	0.0	0.0	0.0
WIN 2051	0.0	8.9	8.9	0.0	0.0	0.0	0.0
SPR 2052	0.0	8.9	8.9	0.0	0.0	0.0	0.0
SUM 2052	0.0	8.9	8.9	0.0	0.0	0.0	0.0
WIN 2052	0.0	8.9	8.9	0.0	0.0	0.0	0.0
SPR 2053	0.0	8.9	8.9	0.0	0.0	0.0	0.0
SUM 2053	0.0	8.9	8.9	0.0	0.0	0.0	0.0
WIN 2053	0.0	8.9	8.9	0.0	0.0	0.0	0.0
SPR 2054	0.0	8.9	8.9	0.0	0.0	0.0	0.0
SUM 2054	0.0	8.9	8.9	0.0	0.0	0.0	0.0
WIN 2054	0.0	8.9	8.9	0.0	0.0	0.0	0.0
SPR 2055	0.0	8.9	8.9	0.0	0.0	0.0	0.0
SUM 2055	0.0	8.9	8.9	0.0	0.0	0.0	0.0
WIN 2055	0.0	8.9	8.9	0.0	0.0	0.0	0.0
SPR 2056	0.0	8.9	8.9	0.0	0.0	0.0	0.0
SUM 2056	0.0	8.9	8.9	0.0	0.0	0.0	0.0
WIN 2056	0.0	8.9	8.9	0.0	0.0	0.0	0.0
SPR 2057	0.0	8.9	8.9	0.0	0.0	0.0	0.0
SUM 2057	0.0	8.9	8.9	0.0	0.0	0.0	0.0
WIN 2057	0.0	8.9	8.9	0.0	0.0	0.0	0.0
SPR 2058	0.0	8.9	8.9	0.0	0.0	0.0	0.0
SUM 2058	0.0	8.9	8.9	0.0	0.0	0.0	0.0
WIN 2058	0.0	8.9	8.9	0.0	0.0	0.0	0.0
SPR 2059	0.0	8.9	8.9	0.0	0.0	0.0	0.0
SUM 2059	0.0	8.9	8.9	0.0	0.0	0.0	0.0
WIN 2059	0.0	8.9	8.9	0.0	0.0	0.0	0.0
SPR 2060	0.0	8.9	8.9	0.0	0.0	0.0	0.0
SUM 2060	0.0	8.9	8.9	0.0	0.0	0.0	0.0
WIN 2060	0.0						
		8.9	8.9	0.0	0.0	0.0	0.0
SPR 2061	0.0	8.9	8.9	0.0	0.0	0.0	0.0
SUM 2061	0.0	8.9	8.9	0.0	0.0	0.0	0.0
WIN 2061	0.0	8.9	8.9	0.0	0.0	0.0	0.0
SPR 2062	0.0	8.9	8.9	0.0	0.0	0.0	0.0
SUM 2062	0.0	8.9	8.9	0.0	0.0	0.0	0.0
WIN 2062	0.0	8.9	8.9	0.0	0.0	0.0	0.0
SPR 2063	0.0	8.9	8.9	0.0	0.0	0.0	0.0
	0.0	8.9	8.9	0.0	0.0	0.0	0.0
SUM 2063 WIN 2063	0.0	8.9	8.9	0.0	0.0	0.0	0.0

					0.0		
SPR 2064	0.0	8.9	8.9	0.0	0.0	0.0	0.0
SUM 2064	0.0	8.9	8.9	0.0	0.0	0.0	0.0
WIN 2064	0.0	8.9	8.9	0.0	0.0	0.0	0.0
SPR 2065	0.0	8.9	8.9	0.0	0.0	0.0	0.0
SUM 2065	0.0	8.9	8.9	0.0	0.0	0.0	0.0
WIN 2065	0.0	8.9	8.9	0.0	0.0	0.0	0.0
SPR 2066	0.0	8.9	8.9	0.0	0.0	0.0	0.0
SUM 2066	0.0	8.9	8.9	0.0	0.0	0.0	0.0
WIN 2066	0.0	8.9	8.9	0.0	0.0	0.0	0.0
SPR 2067	0.0	8.9	8.9	0.0	0.0	0.0	0.0
SUM 2067	0.0	8.9	8.9	0.0	0.0	0.0	0.0
WIN 2067	0.0	8.9	8.9	0.0	0.0	0.0	0.0
SPR 2068	0.0	8.9	8.9	0.0	0.0	0.0	0.0
SUM 2068	0.0	8.9	8.9	0.0	0.0	0.0	0.0
WIN 2068	0.0	8.9	8.9	0.0	0.0	0.0	0.0
SPR 2069	0.0	8.9	8.9	0.0	0.0	0.0	0.0
SUM 2069	0.0	8.9	8.9	0.0	0.0	0.0	0.0
WIN 2069	0.0	8.9	8.9	0.0	0.0	0.0	0.0
SPR 2070	0.0	8.9	8.9	0.0	0.0	0.0	0.0
SUM 2070	0.0	8.9	8.9	0.0	0.0	0.0	0.0
WIN 2070	0.0	8.9	8.9	0.0	0.0	0.0	0.0
SPR 2071	0.0	8.9	8.9	0.0	0.0	0.0	0.0
SUM 2071	0.0	8.9	8.9	0.0	0.0	0.0	0.0
WIN 2071	0.0	8.9	8.9	0.0	0.0	0.0	0.0
SPR 2072	0.0	8.9	8.9	0.0	0.0	0.0	0.0
SUM 2072	0.0	8.9	8.9	0.0	0.0	0.0	0.0
WIN 2072	0.0	8.9	8.9	0.0	0.0	0.0	0.0
SPR 2073	0.0	8.9	8.9	0.0	0.0	0.0	0.0
SUM 2073	0.0	8.9	8.9	0.0	0.0	0.0	0.0
WIN 2073	0.0	8.9	8.9	0.0	0.0	0.0	0.0
SPR 2074	0.0	8.9	8.9	0.0	0.0	0.0	0.0
SUM 2074	0.0	8.9	8.9	0.0	0.0	0.0	0.0
WIN 2074	0.0	8.9	8.9	0.0	0.0	0.0	0.0
SPR 2075	0.0	8.9	8.9	0.0	0.0	0.0	0.0
SUM 2075	0.0	8.9	8.9	0.0	0.0	0.0	0.0
WIN 2075	0.0	8.9	8.9	0.0	0.0	0.0	0.0
SPR 2076	0.0	8.9	8.9	0.0	0.0	0.0	0.0
SUM 2076	0.0	8.9	8.9	0.0	0.0	0.0	0.0
WIN 2076	0.0	8.9	8.9	0.0	0.0	0.0	0.0
SPR 2077	0.0	8.9	8.9	0.0	0.0	0.0	0.0
SUM 2077	0.0	8.9	8.9	0.0	0.0	0.0	0.0
	0.0	8.9	8.9	0.0	0.0	0.0	0.0
WIN 2077						0.0	0.0
SPR 2078	0.0	8.9	8.9	0.0	0.0		
SUM 2078	0.0	8.9 8.9	8.9	0.0	0.0	0.0	0.0
WIN 2078 SPR 2079			8.9				
	0.0	8.9	8.9	0.0	0.0	0.0	0.0
SUM 2079	0.0	8.9	8.9	0.0	0.0	0.0	0.0
WIN 2079	0.0	8.9	8.9	0.0	0.0	0.0	
SPR 2080	0.0	8.9	8.9	0.0	0.0	0.0	0.0
SUM 2080	0.0	8.9	8.9	0.0	0.0	0.0	0.0
WIN 2080	0.0	8.9	8.9	0.0	0.0	0.0	0.0
SPR 2081	0.0	8.9	8.9	0.0	0.0	0.0	0.0
SUM 2081	0.0	8.9	8.9	0.0	0.0	0.0	0.0
WIN 2081	0.0	8.9	8.9	0.0	0.0	0.0	0.0
SPR 2082	0.0	8.9	8.9	0.0	0.0	0.0	0.0
SUM 2082	0.0	8.9	8.9	0.0	0.0	0.0	0.0
WIN 2082	0.0	8.9	8.9	0.0	0.0	0.0	0.0
SPR 2083	0.0	8.9	8.9	0.0	0.0	0.0	0.0
SUM 2083	0.0	8.9	8.9	0.0	0.0	0.0	0.0
WIN 2083	0.0	8.9	8.9	0.0	0.0	0.0	0.0
SPR 2084	0.0	8.9	8.9	0.0	0.0	0.0	0.0
SUM 2084	0.0	8.9	8.9	0.0	0.0	0.0	0.0
WIN 2084	0.0	8.9	8.9	0.0	0.0	0.0	0.0
SPR 2085	0.0	8.9	8.9	0.0	0.0	0.0	0.0
SUM 2085	0.0	8.9	8.9	0.0	0.0	0.0	0.0
WIN 2085	0.0	8.9	8.9	0.0	0.0	0.0	0.0
SPR 2086	0.0	8.9	8.9	0.0	0.0	0.0	0.0
SUM 2086	0.0	8.9	8.9	0.0	0.0	0.0	0.0
WIN 2086	0.0	8.9	8.9	0.0	0.0	0.0	0.0
SPR 2087	0.0	8.9	8.9	0.0	0.0	0.0	0.0
SUM 2087	0.0	8.9	8.9	0.0	0.0	0.0	0.0
				0.0	0.0	0.0	0.0
	0.0	8.9	8.9	0.0	0.0	0.0	0.0
WIN 2087 SPR 2088	0.0	8.9	8.9	0.0	0.0	0.0	0.0
WIN 2087							

1

~	~	6	
		1	

a.

SPR 2089	0.0	8.9	8.9	0.0	0.0	0.0	0.0
SUM 2089	0.0	8.9	8.9	0.0	0.0	0.0	0.0
VIN 2089	0.0	8.9	8.9	0.0	0.0	0.0	0.0
SPR 2090	0.0	8.9	8.9	0.0	0.0	0.0	0.0
SUM 2090	0.0	8.9	8.9	0.0	0.0	0.0	0.0
WIN 2090	0.0	8.9	8.9	0.0	0.0	0.0	0.0
SPR 2091	0.0	8.9	8.9	0.0	0.0	0.0	0.0
SUM 2091	0.0	8.9	8.9	0.0	0.0	0.0	0.0
WIN 2091	0.0	8.9	8.9	0.0	0.0	0.0	0.0
SPR 2092	0.0	8.9	8.9	0.0	0.0	0.0	0.0
SUM 2092	0.0	8.9	8.9	0.0	0.0	0.0	0.0
VIN 2092	0.0	8.9	8.9	0.0	0.0	0.0	0.0
SPR 2093	0.0	8.9	8.9	0.0	0.0	0.0	0.0
SUM 2093	0.0	8.9	8.9	0.0	0.0	0.0	0.0
VIN 2093	0.0	8.9	8.9	0.0	0.0	0.0	0.0
SPR 2094	0.0	8.9	8.9	0.0	0.0	0.0	0.0
SUM 2094	0.0	8.9	8.9	0.0	0.0	0.0	0.0
VIN 2094	0.0	8.9	8.9	0.0	0.0	0.0	0.0
SPR 2095	0.0	8.9	8.9	0.0	0.0	0.0	0.0
SUM 2095	0.0	8.9	8.9	0.0	0.0	0.0	0.0
VIN 2095	0.0	8.9	8.9	0.0	0.0	0.0	0.0
SPR 2096	0.0	8.9	8.9	0.0	0.0	0.0	0.0
SUM 2096	0.0	8.9	8.9	0.0	0.0	0.0	0.0
VIN 2096	0.0	8.9	8.9	0.0	0.0	0.0	0.0
SPR 2097	0.0	8.9	8.9	0.0	0.0	0.0	0.0
SUM 2097	0.0	8.9	8.9	0.0	0.0	0.0	0.0
VIN 2097	0.0	8.9	8.9	0.0	0.0	0.0	0.0
SPR 2098	0.0	8.9	8.9	0.0	0.0	0.0	0.0
SUM 2098	0.0	8.9	8.9	0.0	0.0	0.0	0.0
VIN 2098	0.0	8.9	8.9	0.0	0.0	0.0	0.0
PR 2099	0.0	8.9	8.9	0.0	0.0	0.0	0.0
SUM 2099	0.0	8.9	8.9	0.0	0.0	0.0	0.0
VIN 2099	0.0	8.9	8.9	0.0	0.0	0.0	0.0

#### WATER SUPPLY BANK RENTAL AGREEMENT No. 292

This is to certify that:

HERITAGE FARMS LLC

#### 2043 E CENTER ST

POCATELLO, ID 83201-3300

DEPARTMENT OF WATER RESOURCES

MAR 1 1 2019

RECEIVED

filed an application to rent water from the Water Supply Bank ("Bank"). The Idaho Water Resource Board ("Board"), being authorized to operate a Bank and to contract by and through the Director of the Idaho Department of Water Resources ("Director, Department") for rental of water from the Bank, agrees to rent water as follows:

#### Summary of Water Rights or Portions Rented from the Bank

Water Right No.	Priority Date	Source	Diversion Rate (CFS)	Diversion Volume (AF)	Acres (AC)	Rate Per Acre (CFS/AC)	Volume Per Acre (AF/AC)	
35-14308	5/1/1973	GROUND WATER	0.220	44.0	11.0	0.020	4.0	
Rental Totals	s		<b>0.220</b>	<b>44.0</b>	<b>11.0</b>	<b>0.020</b>	<b>4.0</b>	

**Term of Rental:** This rental agreement shall take effect when all parties have signed it and shall continue in effect until December 31, 2019. Use of rental water shall be authorized as of either the date this rental agreement takes effect or the first day of the rental season of use, in 2019, whichever occurs last.

#### Annual Rental Fee:

2019: \$880.00

The full fee for the rental of the above-described right(s) is \$880.00 for 2019. The rental fee includes an administrative fee of \$88.00 for 2019.

An annual payment shall be received by the Department on or before December 31 each year preceding the use of the rented water rights. The agreement will be void if payment is not received by the due date in a given year. Rental fees are non-refundable. To voluntarily terminate the agreement early, notify the Department in writing prior to the rental fee due date.

#### **Total Water Use Authorized Under Rental Agreement**

Beneficial Use	Diversion Rate (CFS)	Diversion Volume (AF)	Acres (AC)	Rate/Acre (CFS/AC)	Volume/Acre (AF/AC)		
IRRIGATION	0.178	35.6	8.9	0.02	4.0		
Combined Total	0.178	35.6	8.9	0.02	4.0		

\* The authorized water usage reflects a reduction from the water right elements rented, to account for Increased rate at rental point of diversion

Detailed water right conditions are attached.

#### WATER SUPPLY BANK RENTAL AGREEMENT No. 292

#### WATER USE DETAILS

#### LOCATION OF POINT(S) OF DIVERSION

GROUND WATER	NWSW	Sec. 14, Twp 07S, Rge	29E,	POWER County
BENEFICIAL USE	D	IVERSION RATE 0.18 CFS	<u>VOLUM</u> 35.6 A	

#### SEASON OF USE

Water Right No.	From	То
35-14308	4/1	10/31

#### **RENTERS PLACE OF USE: IRRIGATION**

Twp Rng Sec		Sec	NE			NW			SW			SE			Tetala				
Twp	iting	Jec	NE	NW	SW	SE	NE	NW	SW	SE	NE	NW	SW	SE	NE	NW	SW	SE	Totals
07S	29E	15													3.7	2.7	2.5		8.9

Total Acres: 8.9

#### RENTAL AGREEMENT CONDITIONS OF ACCEPTANCE


- 1. The use of water under this agreement shall be subject to the provisions of Idaho Code § 42-1766.
- Rental of the specified right from the bank does not, in itself, confirm the validity of the right or any elements
  of the water right, or improve the status of the right including the notion of resumption of use. It does not
  preclude the opportunity for review of the validity of this water right in any other department application
  process.
- 3. Use of water under this agreement does not constitute a dedication of the water to renter's place of use, and upon expiration of this agreement, the points of diversion and place of use of the water shall revert to those authorized under the water right and/or again be available to rent from the bank.
- 1. Use of water under this agreement shall not prejudice any action of the Department in its consideration of an application for transfer or permit filed by the applicant for this same use.
- 2. Renter agrees to comply with all applicable state and federal laws while using water under this agreement.
- 3. Renter agrees to hold the Board, the Director and the state of Idaho harmless from all liability on account of negligent acts of the renter while using water.
- 4. Renter acknowledges and agrees that the Director may terminate authorization for the use of a water right based on a water right's priority date.
- 5. Failure of the renter to comply with the conditions of this agreement is cause for the Director to rescind approval of the rental agreement.
- 6. This right when combined with all other rights shall provide no more than 0.02 cfs per acre nor more than 4.0 afa per acre at the field headgate for irrigation of the place of use.
- Use of water under this right will be regulated by a watermaster with responsibility for the distribution of water among appropriators within a water district. At the time of this approval, this water right is within State Water District No. 120.
- 8. This right does not grant any right-of-way or easement across the land of another.

3

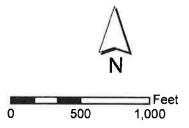
# **Idaho Water Resource Board** Attachment to Water Supply Bank Rental Agreement No. 292

Effective until December 31, 2019

This map depicts the rental place of use pursuant to the rental agreement and is attached to the agreement solely for illustrative purposes.









# State of Idaho DEPARTMENT OF WATER RESOURCES

322 E Front Street, Suite 648 • PO Box 83720 • Boise ID 83720-0098 Phone: (208) 287-4800 • Fax: (208) 287-6700 Website: idwr.idaho.gov • Email: idwrinfo@idwr.idaho.gov

BRAD LITTLE Governor

July 9, 2020

GARY SPACKMAN Director

HERITAGE FARMS LLC 2043 E CENTER ST POCATELLO ID 83201-3300

# RE: RENTAL OF WATER FROM THE WATER SUPPLY BANK WATER RIGHT NO(S). 29-14015, AGREEMENT 423, 424

Dear Renter:

Please find enclosed a receipt in the amount of **\$2,270.00** and a copy of a fully executed Water Supply Bank Rental Agreement in connection with the rental 423 of 77.9 acre-feet of water for irrigation of 19.5 acres and rental 424 of 35.6 acre-feet of water for irrigation of 8.9 acres. Upon receipt of this fully executed agreement, you are authorized to divert water in compliance with the conditions of water use described in the agreement.

Pursuant to the Water Supply Bank Rules for rental 423, 90% or \$1,402.20 of the rental fee will be paid to the lessor(s) and 10% or \$155.80 will be retained by the Department to offset administrative costs.

Pursuant to the Water Supply Bank Rules for rental 424, 90% or \$640.80 of the rental fee will be paid to the lessor(s) and 10% or \$71.20 will be retained by the Department to offset administrative costs

If you have any questions, please contact this office at bank@idwr.idaho.gov or (208) 287-4800.

Sincerely,

ngenela Johnson-Vähell

ater Supply Bank

Enclosures: Receipt No. C108776 Rental Agreement (copy)

c: Sascha Marston – Fiscal James Cefalo – IDWR Eastern Regional Office Blake Jordan – State Water District No. 120 Greg Sullivan – Brockway Engineering

# Veibell, Amanda

From: Sent: To: Subject: Cefalo, James Wednesday, April 15, 2020 8:18 AM Ferguson, Justin RE: WSB Lease/Rental Package - Isaak, Funk, Falls View, & Heritage Farms

Justin,

I don't have any concerns with the proposed WSB lease or rentals.

James

From: Ferguson, Justin
Sent: Tuesday, April 14, 2020 9:39 AM
To: Cefalo, James <James.Cefalo@idwr.idaho.gov>; Jordan, Blake <Blake.Jordan@idwr.idaho.gov>
Subject: WSB Lease/Rental Package - Isaak, Funk, Falls View, & Heritage Farms

James, Blake,

I apologize there are so many attachments! This is a lease/rental package using water right 29-14015 and thought it would be more helpful to have all the rentals proposed at once. Attached are the rental review memos for Falls View Cemetery, Lance Funk, Conrad Isaak, and two for Heritage Farms along with the lease review memo for Lamar Isaak. Please let me know if you have and comments or concerns, the Bank will assume you do not object to this application if a timely response is not received

Thank you!

# Veibell, Amanda

From:	Ferguson, Justin
Sent:	Tuesday, April 14, 2020 9:39 AM
То:	Cefalo, James; Jordan, Blake
Subject:	WSB Lease/Rental Package - Isaak, Funk, Falls View, & Heritage Farms
Attachments:	Lease Review Memo.docx; Draft Lease Contract - Isaak 29-14015.docx; Lease Map - Isaak 29-14015.pdf; Rental Review Memo.docx; Draft Rental Agreement - Isaak.docx; Rental Map Isaak 29-14015.pdf; Rental Review Memo.docx; Draft Rental Agreement - Heritage Farms LLC - 19.5ac.docx; Rental Map Heritage Farms LLC.pdf; Rental Review Memo.docx; Draft Rental Agreement - Heritage Farms - 8.9 acres.docx; Rental Map Heritage Farms LLC.pdf; Rental Review Memo.docx; Draft Agreement - Lance Funk.docx; Rental Map Lance Funk.pdf; Rental Review Memo.docx; Draft Agreement - Falls View Cemetery.docx; Rental Map Falls View Cemetery.pdf

James, Blake,

I apologize there are so many attachments! This is a lease/rental package using water right 29-14015 and thought it would be more helpful to have all the rentals proposed at once. Attached are the rental review memos for Falls View Cemetery, Lance Funk, Conrad Isaak, and two for Heritage Farms along with the lease review memo for Lamar Isaak. Please let me know if you have and comments or concerns, the Bank will assume you do not object to this application if a timely response is not received

Thank you!

#### Memorandum

To: Water Right 29-14015

From: Justin Ferguson

Date: April 14, 2020

Re: Water Supply Bank Rental Application 1655

**Purpose/Narrative:** A second application was received from Heritage Farms LLC as part of a lease/rental package on March 2, 2020. This rental, similar to application 1471, seeks to continue the irrigation of acres not covered by a water right. The place of use is adjacent to a water right held by Heritage Farms LLC however, the place of use for the water right excludes the corners of the acreage. This rental appears to have started initially in 2017 through 2018, then 2019 through 2020, and has been proposed to end in 2023. The rental term has been matched to the term requested by the lessor of the water right being used and appears to have initially started as a result of an NOV issued by the Department (E2017-1109).

Review of the prior applications indicate that the acreage being requested is the adjusted amount to provide a 4.0 af/a at the rental location. More acreage and volume are necessary to rent such that the rate and volume per acre can be adjusted higher.

**Authority to File:** The applications were signed by Mr. Driscoll, review of the Idaho Secretary of State information indicates Mr. Driscoll is a member of Heritage Farms LLC. No concerns at this time.

Water Right Validity/Forfeiture Evaluation: The water right being requested has been leased to the Bank and remains valid. No concerns at this time.

**Injury Evaluation:** No injury is apparent through this rental. The applicant has submitted Eastern Snake River Plane Aquifer (ESPA) modeling as part of the application package indicating mitigation is not necessary. The modeling has been verified using the most current version of the software and no mitigation is required based on the amounts being requested.

**Enlargement of Use:** No enlargement is evident through the rental, as the rental is seeking to extend the place of use for an existing water right, the rental will be matched to the same rate per acre and volume per acre. Both this rental and the water right being supplemented will be limited to 0.02 cfs/ac and 4.0 af/ac. The area is not within an irrigation district and, as such, will not receive water from another source other than this rental.

Local Public Interest: Staff are unaware of any local public interests that are averse to the rental.

**Beneficial Use/Conservation of Water Resources:** The rental appears consistent with the conservation of water resources in Idaho.

**Department/Watermaster Comments:** Watermaster and IDWR Eastern Region comments were requested on April 14, 2020

Water Supply Bank Evaluation: Bank staff recommend the approval of this application



From: Sent: To: Subject: Greg Sullivan <greg.sullivan@brockwayeng.com> Tuesday, March 3, 2020 12:48 PM Hersley, Jean RE: WSB Lease Application for Conrad Isaak

Jean,

The rental years should be a total of 4 years for 2020, 2021, 2022 and 2023.

Greg Sullivan Brockway Engineering 2016 North Washington Street, Suite 4 Twin Falls, Idaho 83301 208-736-8543

All information, calculations, maps, drawings, or other documents transmitted via e-mail are preliminary unless explicitly stated in the e-mail text or in the documents themselves.

From: Hersley, Jean [mailto:Jean.Hersley@idwr.idaho.gov] Sent: Tuesday, March 03, 2020 12:35 PM To: Greg Sullivan <greg.sullivan@brockwayeng.com> Subject: WSB Lease Application for Conrad Isaak

I am data entering the lease application for Conrad Isaak and the rental applications associated with water right 29-14015.

The lease dates are listed as 2020-2023 but all the rental dates are 2020-2024. Please let me know by responding to this email if the lease end date should be December 31, 2024. Thank you.

Jean Hersley Technical Records Specialist II Idaho Dept Water Resources (208) 287-4942



Hydrology

Water Resources

Charles E. Brockway, Ph.D., P.E.

CHARLES G. BROCKWAY, PH.D., P.E.

2016 North Washington Street • Suite 4

> Twin Falls, Idaho 83301

208•736•8543

fax: 736•8506

RECEIVED MAR 02 2020 DEPARTMENT CO WATER RESOURCE

February 27, 2020

Remington Buyer Idaho Water Supply Bank Idaho Department of Water Resources P.O. Box 83720 Boise, ID 83720-0098

Re: Rental 29-14015

Dear Mr. Buyer:

Heritage Farms LLC desires to rent 8.9 acres of water right 29-14015 for the 2020, 2021, 2023 and 2024 irrigation seasons. This rental and the lease application for 29-14015 are to be processed at the same time by the Water Supply Bank.

The beneficial use and period of use of the 8.9 acres will not be changing with this rental application.

The ESPA Model analysis was used to analyze the rental and no mitigation is required for this rental.

Please copy our office on all correspondence regarding this application.

Sincerely,

Greg Sullivan, M.S., Engineer

Cc: Heritage Farms LLC, TJ Budge Enc: Rental Application, Aerial Maps, ESPA Model Analysis