JUN 30 2020

WATER RESOLUTION

# WATER SUPPLY BANK LEASE CONTRACT No. 118

This Lease Contract ("Lease") is between the Idaho Water Resource Board ("Board"), and

**LESSOR:** DOUGLAS E GRANT JR

LESSOR: LAUREL A GRANT

4647 MOUNTAIN PARK RD

4647 MOUNTAIN PARK RD

CHUBBUCK, ID 83202

CHUBBUCK, ID 83202

#### **RECITALS**

- 1. The Board is authorized under chapter 17, title 42, Idaho Code to operate a water supply bank and to contract with lessors to act as an intermediary in facilitating the rental of water.
- The Lessor has filed a completed application to lease water rights described below into the Water Supply Bank on forms supplied by the Idaho Department of Water Resources and received by the Department on March 04, 2020.
- 3. The Director of the Idaho Department of Water Resources has reviewed the application for compliance with the Water Supply Bank rules and has approved the Lease subject to conditions listed below.

NOW, THEREFORE, in consideration of the mutual covenants and contracts herein contained, and other good and valuable consideration, the receipt of which is hereby acknowledged, the parties hereto agree as follows:

1. **WATER RIGHTS**: The Lessor shall lease and the Board shall accept into the Bank the Applicant's water rights described as follows:

#### Summary of Water Rights or Portions Leased to the Bank

Water Right No.	Priority Date	Source	Diversion Rate (CFS)	Diversion Volume (AF)	Acres (AC)
36-2684	6-2684 3/2/1967 GROUND WATER		0.79	189	47.3
Combined L	ease Totals		0.79	189	47.3

2. **COMPENSATION**: The Lessor shall accept and the Board shall pay compensation determined by the amount of water rented under the following rental rate during such times as the water is rented from the Bank over the term of this Lease.

Minimum Payment Acceptable: Current Rental Rate

- 3. **TERM OF LEASE**: The term of this lease shall be January 1, 2020 to December 31, 2024. This Lease shall bind the parties and take effect when both parties have signed it.
- 4. WATER SUPPLY BANK CONDITIONS OF ACCEPTANCE: The Lessor shall abide by all terms and conditions contained in the Water Supply Bank Conditions of Acceptance, attached hereto as "Attachment A" and incorporated herein by this reference.

## WATER SUPPLY BANK LEASE CONTRACT No. 1186

- 5. CHANGE OF WATER RIGHT: This lease specifies water right elements including but not limited to: diversion rates; diversion volumes; number of acres authorized to be irrigated; places of use; points of diversion; beneficial uses; and seasons of use. During the term of this lease, if a water right is administratively changed due to a water right split and renumbering, this lease may be reduced by an equal amount to reflect the water right elements as legally defined under the water right. If a lease contract cannot be reduced sufficient to reflect the legal definition of a water right as amended through a water right split and/or water right transfer, the Board may release the water right from the Water Supply Bank.
- 6. ASSIGNMENT OF CONTRACT: This lease is between the Board and the Lessor, who is the recognized owner or designated representative of the recognized owners of water rights described herein. Should ownership of any part of a water right herein described change during the term of this lease, either through a water right split, a water right transfer, sale of property to which the water right is appurtenant, or through any other recognized water right reassignment, the lease benefits and obligations to the conditions of acceptance for any such water rights will be assigned to the new owners.
- 7. **DUPLICATE ORIGINAL**: This Lease is executed in duplicate. Each of the documents with an original signature of each party shall be an original.

# **WATER SUPPLY BANK LEASE CONTRACT No. 1186**

IN WITNESS WHEREOF, the parties have executed this Contract on the date following their respective signatures.

LESSOR:	DOUGLAS E GRANT	ΓJR	LESSOR:	LAUREL A GRANT
	4647 MOUNTAIN PA	RK RD		4647 MOUNTAIN PARK RD
	CHUBBUCK, ID 8320	02	()	СНИВВИСК, ІД 832020
By Doc	les & Drath	~	ву	ul de soiant
Title <u>صر</u>			Title	when
Date	~ 26, 2020		Date	6/216/2020
322 East From P.O. Box 8372	20	RD		
Boise, ID 8372	20-0090	Tallo		Date 67/54/70
	Acting Administrator Resource Board			Date 67/34/70
Lease approve	ed by IDWR	Homes		Date 07/09/70

## WATER SUPPLY BANK LEASE CONTRACT No. 1186

# ATTACHMENT A WATER SUPPLY BANK CONDITIONS OF ACCEPTANCE

The water rights or portions thereof leased to the bank are described as follows:

#### Source and Location of Point(s) of Diversion for Water Right No(s): 36-2684

GROUND WATER NENENE Sec. 28 Twp 07S Rge 25E MINIDOKA County

		Seas	on of	Use	Diversion	Volume	
Water Right	Beneficial Use	From		То	Rate (CFS)	(AF)	
36-2684	IRRIGATION	3/15	to	11/15	0.79 cfs	189 AF	
		***		Totals:	0.79 cfs	189 AF	

#### PLACES OF USE TO BE IDLED UNDER THIS LEASE: IRRIGATION

Twp	Dna	Sec		NI	Ē.			N/	N			SV	V			SI	E		Totals
TWP	Rng	Sec	NE	NW	SW	SE	NE	NW	SW	SE	NE	NW	SW	SE	NE	NW	SW	SE	Totals
07S	25E	28	4.3	7.1	3.8	5.5									6.6	7.3	7.3	5.4	47.3

Total Acres: 47.3

#### ADDITIONAL CONDITIONS OF ACCEPTANCE

- 1. The water rights referenced above will be rented from the bank at the current rental rate.
- 2. There is no rental payment to the lessor of the water right if the right or a part thereof is not rented from the bank.
- 3. While a right is in the bank, the lessor may <u>not</u> use the right without approval of the Department even if the right is not rented from the bank. Any violation of the terms of this lease may result in enforcement procedures pursuant to Idaho Code § 42-351 for illegal diversion and use of water and may include civil penalties pursuant to Idaho Code § 42-1701B.
- 4. A right accepted into the bank stays in the bank until the Board releases it, or the lease term expires. A right may be released from the bank upon request, provided the Board approves the release. Unless approved by the Department, leased rights may not be immediately available for release.
- 5. While a water right is in the bank, forfeiture provisions are stayed pursuant to Idaho Code § 42-223(5).
- 6. Rental of water under this right is subject to the limitations and conditions of approval of the water right.
- 7. Failure of the right holder to comply with the conditions of acceptance is cause for the Director to rescind acceptance of the lease.
- 8. Acceptance of a right into the bank does not, in itself, confirm the validity of the right or any elements of the water right, or improve the status of the right including the notion of resumption of use. It does not preclude the opportunity for review of the validity of this water right in any other Department application process.


## WATER SUPPLY BANK LEASE CONTRACT No. 1186

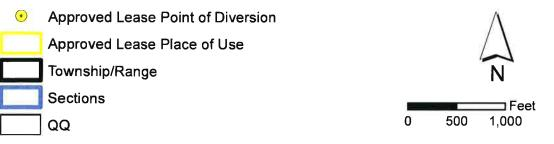
- 9. In accordance with Idaho Code § 42-248 and § 42-1409(6), all owners of water rights are required to notify the Department of any changes in mailing address or change in ownership of all or part of a water right. Notice must be provided within 120 days of the change.
- 10. If a water right leased into the Water Supply Bank is sold or conveyed during the lease term, and if the leased right was rented, the rental proceeds will be disbursed in the following manner regardless of any arrangements between the buyer(s) and seller(s) to the contrary:
  - Rental payments will go to the lessor(s) of record at the beginning of the rental season, even
    if the Department processes a Notice of Change in Water Right Ownership during the rental
    season.
  - b. New lessor(s) of record will receive payment for any subsequent rental seasons.
- 11. The water right(s) is leased to the bank subject to all prior water rights and shall be administered in accordance with Idaho law and applicable rules of the Department of Water Resources.
- 12. The unleased portion of this right is limited to the irrigation of 273 acres, a total rate of 4.57 cfs and volume of 1090 af annually.
- 13. Use of water under this right may be regulated by a watermaster with responsibility for the distribution of water among appropriators within a water district. At the time of this approval, this water right is within State Water District No. 130.
- 14. Pursuant to Idaho Code § 42-1412(6), this water right is subject to such general provisions necessary for the definition of the rights or for the efficient administration of water rights as determined by the Snake River Basin Adjudication court in the final unified decree entered 08/26/2014.

# Idaho Water Resource Board Water Supply Bank Lease Contract No. 1186

36-2684 Effective until December 31, 2024

This map depicts the **place of use to be idled** pursuant to the lease contract and is attached to the contract solely for illustrative purposes.





Form 42-1761-1 10/15
RECEIVED

#### STATE OF IDAHO WATER RESOURCE BOARD

MAR 0 4 2020

# APPLICATION TO SELL OR LEASE A WATER RIGHT TO THE WATER SUPPLY BANK

DEPARTMENT OF WATER RESOURCES

This application must be prepared in accordance with the minimum requirement checklist below. Use this checklist to ensure all necessary documentation has been provided. This checklist is part of the lease application and must be included with the lease application. Applications that do not meet the minimum requirements will not be processed and may be returned or denied.

		All it	MIMUMUM REQUIF ems must be checked as either A			(N/A)			
		Yes							
		<b>V</b>	Completed Application to Sell or L	ease a Water Right to th	ne Water Supp	oly Bar	k.		
		<b>✓</b>	Application filing fee of \$250.00 application and the water rights ha rate or volume, the total fee for all must be used to irrigate the same fees are required for water rights separate acres within the permissible	ve an overlapping, community water rights is \$500.00 lands in order to qualify that share a common p	mon place of D. For places y for the joint	use, o of use, t filing	r a common diversion multiple water rights fee. Individual filing		
		<b>V</b>	Confirmation this form has been pr	inted <b>single sided</b> , per r	equirement of	f the W	ater Supply Bank.		
Attachment	N/A	Yes,							
1A		Ø	Signatures and contact information application.	n for all owners of the	water right t	to be 1	eased or sold on this		
1B	. 1	v	An Internal Revenue Service (IRS)	An Internal Revenue Service (IRS) Form W-9 for the Designated Applicant.					
1C	<b>V</b>		Notice of Change in Water Right O	wnership form (accessib	ole from www	idwr.	daho.gov).		
1D		✓	Contact information for an authorizerpresent the Designated Applican partnership, municipality, organizauthorized to sign or act on behalf of	t on this application. If	the Designar	ted Ap	plicant is a business,		
2		$\checkmark$	Description of a water right portion	offered to the Water Su	ipply Bank.				
3		<b>V</b>	A map that clearly outlines the spe beneficial use of water will be susp on IDWR's website at: www.idwr.i	ended. You have the op					
4A	$\checkmark$		Written consent from irrigation dist	rict or water delivery co	mpany.				
4G		<b>V</b>	Evidence demonstrating the water 1 Code.	right has not been forfei	ited pursuant	to <u>Sec</u>	tion 42-222(2), Idaho		
Department Us	se Only								
Fee Amount \$	250	• •	Received By:	Date Received: 3-4-2	Rece	ipt#	C108382		
W-9 received?	Yes 🗹	No [	(Route W-9 to Fiscal)	Name on W-9:	uylas	2.	Grant		



#### APPLICATION TO SELL OR LEASE A WATER RIGHT

(Continued)

#### 1. CONTACT INFORMATION

A. This application must be completed by a Designated Applicant who is a current owner of the water right being sold or leased to the Water Supply Bank. If there are additional current owners, those individuals must authorize the Designated Applicant to represent them on this application by completing and signing Attachment 1A of this application package. Designated Applicant DOUG E GRANT and LAUREL GRANT Mailing Address 4647 MOUNTAIN PARK RD CHUBBUCK, ID 832020 83 202 Zip Code Phone Number 2083390677 Email Address The Designated Applicant is the sole owner of the water right being sold or leased to the Water Supply Bank. The Designated Applicant is representing additional water right holders who have completed Attachment 1A. B. Has the Designated Applicant submitted an IRS Form W-9 to this Department within the last 2 years? Yes □ No ✓ If no, complete the form and attach to this application (Attachment 1B). C. Are all applicants on this form listed in IDWR's records as the current owners of the water right? Yes ✓ No 🗌 If no, attach a Notice of Change in Water Right Ownership form along with the required documentation and fee (Attachment 1C). D. Is this application being completed by an authorized representative of the Designated Applicant? Yes ✓ No 🗌 If yes, representatives (includes employees of Designated Applicant companies) must complete this section and submit documentary proof of their authority to represent the Designated Applicant (Attachment 1D). Name of Representative Greg Sullivan Organization Brockway Engineering Email Address greg.sullivan@brockwayeng.com Professional Title Engineer Mailing Address 2016 N Washington St Ste 4 Twin Falls, ID 83301 Phone Number 208-736-8543 Send all correspondence for this application to the representative and not to the Designated Applicant. Send original correspondence to the Designated Applicant and copies to the representative. 2. DESCRIPTION OF WATER RIGHT OFFERED TO THE BANK The full water right is being offered to the Bank. A part of the water right is being offered to the Bank. If a portion of the water right is being offered, complete Attachment 2.

#### 3. MAP

Attach a map of the point(s) of diversion and place(s) of use proposed to be idled by this lease application. Make sure the idled place of use is outlined and annotated with legal land descriptions (Township, Range, Section and Quarter-Quarters) or with GPS coordinates. For irrigation purposes, mark the number of acres you desire to idle. If the water right proposed for lease is located within a permissible place of use (PPU) and portions of the PPU will continue to receive water from non-leased water rights, clearly outline on a map the acres within the PPU that will continue to be irrigated, as well as acres that will be idled during the lease term. Label the map **Attachment 3**.

# **APPLICATION TO SELL OR LEASE A WATER RIGHT**

(Continued)

### 4. GENERAL INFORMATION

A.	Is the diversion works or system owned or managed by an irrigation district or water delivery company? Yes \(\sigma\) No \(\sigma\) If yes, provide written consent from the company, corporation or irrigation district authorizing the proposed sale or lease (Attachment 4A).
	If your water right is delivered through a canal, lateral or ditch operated by a canal company, irrigation district, or similar delivery entity, your lease request must include written consent from the company, district, or similar entity for your removal of water from its system pursuant to Section 42-108, Idaho Code and IDAPA WSB Rule 37.02.03.25.02e.
В.	Please provide a description of the current water diversion and delivery system.  Existing well, mainlines and delivery system.
C.	Describe any other water rights used for the same purpose at the same place of use as the water right being offered to the Bank. N/A
	E a
D.	Are any of the water rights identified in Section 4C stacked with the water right proposed for lease?  Yes  No  V
	Stacked water rights are used together to achieve a common beneficial use, such as irrigation of the same lands. Stacked water rights cannot be separated and must be jointly leased to the Water Supply Bank. Stacked water rights qualify for the multiple fee payment of \$500.
E.	Will the present place of use continue to receive water from any other source?  Yes No 🗸
	If yes, explain the relationship between the different water sources and how enlargement of the authorized use will not occur
	if this water right is leased
F.	Identify annual volumes and/or rates of water diverted in the last 5 years to accomplish the beneficial use authorized by this water right. A 47.3 acre portion of these water rights have been leased into the Idaho Water Supply Bank for the last several years.
G.	Has any portion of this water right undergone a period of five or more consecutive years of non-use?  Yes \[ \] No \[ \subsetention \]
	If yes, describe the circumstances and attach evidence to demonstrate how the water right has not been lost through forfeiture
	(Attachment 4G). See Section 42-223, Idaho Code for exceptions to forfeiture. Your application may be denied if forfeiture
	concerns are not addressed
Н.	Is this water right involved in any other IDWR process, such as an application for transfer or a mitigation plan?
	If yes, describe.

# APPLICATION TO SELL OR LEASE A WATER RIGHT

(Continued)

5. SA	ALE/LEASE AGREEMENT		
A.	Is the water right, or portion thereof, offer	ed to the Idaho Water Resource Board (IWRB) for	sale or lease ?
	If lease, specify the years when the use of	water will be suspended: 2020 to 2024 (max. (Year)	imum lease period 5 calendar years).
B.	Show the minimum payment acceptable to	o the seller/lessor. The minimum payment may be s	shown as the "current rental rate"
	as established by the IWRB. Include the neutrinocurrent rental rate	nethod of determining the minimum payment if oth	er than the current rental rate.
			j.
		in this application is true to the best of my k r sale or lease to the Idaho Water Resource Boar	
Th	e Designated Applicant acknowledges the fo	ollowing:	
	1. Payment to the Designated Applicant	is contingent upon the sale or rental of the water ri	ght from the Bank.
	2. While a water right is in the Bank, the right is not rented from the Bank.	e seller/lessor of the water right may not use the wa	nter right, even if the water
		ank stays in the Bank until the Designated Ar Supply Bank that the water right has been release	
	4. While a water right is in the Bank, for	feiture is stayed.	
	<ol><li>Acceptance of a water right into the E of the water right.</li></ol>	Bank does not, in itself, confirm the validity of the	water right or any element
Signatu	re of Designated Applicant	DOUGLAS E. GRANT TR. Printed Name	2/7/2020. Date
Signatu	re of Authorized Representative	Printed Name	Date

Mail to:

Idaho Department of Water Resources
P.O. Box 83720
Boise, ID 83720-0098

Complete Attachment 2 if only a portion of the water right is offered to the Bank.

### **ATTACHMENT 2**

## DESCRIPTION OF A WATER RIGHT PORTION OFFERED TO THE WATER SUPPLY BANK

1.	Water Rigl	ter Right Number Nature of Use					sed Rate (cfs)	Leased Volume (af)	Leased Acres (ac)		
	36-2684		· ·	Irrigati			0.80	189.2	47.3		
			Tota	l Amounts:		_	0.80	189.2	47.3		
	Source of v		G	round Wa	ter	trib	utary to				
3.	Point(s) of	diversion:									
	Twp	Rge	Sec	Lot	1/4	1/4	1/4	Coun	ty		
	075	25F	28		NE	NE	NE	Minidoka (	County		

TWP	Rge	Sec	LOU	74	74	74	County
07S	25E	28		NE	NE	NE	Minidoka County

#### **ATTACHMENT 1A**

#### Additional Water Right Holders Party to the Lease Application

For the water right on this application, list all owners (individuals or business entities) of the right or the property to which it is appurtenant. All water right holders must sign a Water Supply Bank Lease Application. However, only the Designated Applicant needs to provide a completed IRS Form W-9 (Attachment 1B). All correspondence and any financial payment associated with the rental of this water right will be directed to the Designated Applicant. If additional space is needed to list any other water right holders, attach a second copy of Attachment 1A.

If submitting multiple applications, it is only necessary to complete one Attachment 1A for the group of applications. List each water right below.

Water Right No(s).	36-2684	
	W	

	Designated Applicant	Applicant #2	Applicant #3
Name	Doug Grant	Laurel Grant	i i
Mailing Address	4647 MOUNTAIN PARK RD CHUBBUCK, ID <del>832020</del> \$3202	4647 MOUNTAIN PARK RD CHUBBUCK, ID 8 <del>32020</del> 83202	
Phone Number	2083390677	2083390677	
Email Address	10	C 9	
Applicant Declaration	As Designated Applicant, I submit this lease application on behalf of all other water right holders.	I authorize the Designated Applicant to submit this application on my behalf.	I authorize the Designated Applicant to submit this application on my behalf.
Signature	Douglas E. Drath.	Sawel Grant	

	Applicant #4	Applicant #5	Applicant #6
Name		*	
Mailing Address		*	
Phone Number		-	
Email Address			* *
Applicant Declaration	I authorize the Designated Applicant to submit this application on my behalf.	I authorize the Designated Applicant to submit this application on my behalf.	I authorize the Designated Applicant to submit this application on my behalf.
Signature			x

#### CONTRACT OF AGREEMENT

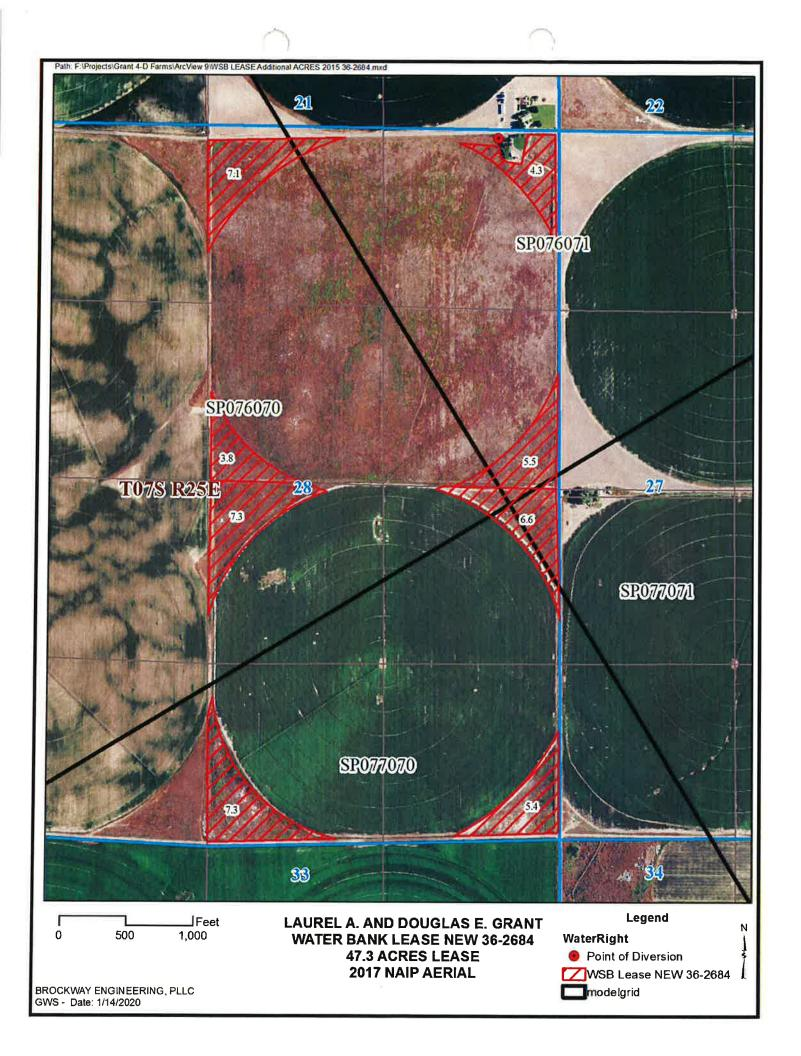
To Whom It May Concern,

Grant 4-D Farms and Douglas Grant and Laurel Grant have in place an agreement pertaining to leasing and renting portions of water rights 36-2684.

Grant 4-D Farms has agreed to pay an annual payment for 2020, 2021, 2022, 2023 and 2024 directly to Douglas Grant and Laurel Grant. No additional fees are required by Douglas Grant and Laurel Grant of Grant 4-D Farms for 2020, 2021, 2022, 2023 and 2024 from the Idaho Water Supply Bank pertaining to water right 36-2684.

Therefore, the rental payment of the 90% of the rental fee for water right 36-2684 have been paid in full. Grant 4-D Farms will pay the Idaho Water Supply Bank the annual 10% processing and rental fee to the Idaho Water Supply Bank.

Douglas Grant:
Douglas E. Drouth.
Date: 2/7/2020
Grant 4-D Farms:
1 A. 65
Date: 1/28/2020





# State of Idaho DEPART VIENT OF WATER RESCURCES

322 E Front Street, Suite 648 • PO Box 83720 • Boise ID 83720-0098

Phone: (208) 287-4800 • Fax: (208) 287-6700

Website: idwr.idaho.gov • Email: idwrinfo@idwr.idaho.gov

BRAD LITTLE Governor GARY SPACKMAN Director

July 10, 2020

DOUGLAS E GRANT JR 4647 MOUNTAIN PARK RD CHUBBUCK, ID 83202 LAUREL A GRANT 4647 MOUNTAIN PARK RD CHUBBUCK, ID 83202

RE:

**WATER SUPPLY BANK LEASE CONTRACT 1186** 

FOR WATER RIGHTS 36-2684

Dear Lessor:

Water rights 36-2684 was leased into the Water Supply Bank (Bank) as of January 1, 2020, in accordance with the enclosed executed lease contract. Your water rights, as described on the lease contract, are considered leased into the Bank and should remain unused until they are formally released from the Bank. More information and further restrictions placed on your water rights while leased can be found in conditions of acceptance of the lease contract. Read the conditions of acceptance carefully.

The rights will automatically be released from the Bank on **December 31**, **2024**, unless the rights are released earlier by the Water Resource Board (Board). On behalf of the Board, the Department of Water Resources (Department) can evaluate an early release of the lease contract upon your request. To release the water rights from the Bank prior to the release date, submit a written request on the Request to Release a Water Right from the Bank form. This form is available on our public website at <a href="https://www.idwr.idaho.gov">www.idwr.idaho.gov</a>. Please note your water rights may not be available for immediate release if they have been rented or are being considered for a future rental. Furthermore, it is at the discretion of the Department whether or not a water right can be released early from a lease contract.

If you have questions regarding this matter, please contact this office at <a href="mailto:bank@idwr.idaho.gov">bank@idwr.idaho.gov</a> or 208-287-4800.

Sincerely,

Water Supply Bank

Enclosure: Executed Lease Contract

c: IDWR- SOUTHERN REGION WATER DISTRICT NO. 130

Greg Sullivan - Brockway Engineering

Solvan Vabel



# State of Ida DEPARTMENT OF WATER RESOURCES

322 E Front Street, Suite 648 • PO Box 83720 • Boise ID 83720-0098

Phone: (208) 287-4800 • Fax: (208) 287-6700

Website: idwr.idaho.gov . Email: idwrinfo@idwr.idaho.gov

BRAD LITTLE Governor

GARY SPACKMAN Director

June 17, 2020

DOUGLAS E GRANT JR 4647 MOUNTAIN PARK RD CHUBBUCK, ID 83202 LAUREL A GRANT 4647 MOUNTAIN PARK RD CHUBBUCK, ID 83202

RE: APPLICATION TO LEASE WATER RIGHT 36-2684 TO THE WATER SUPPLY BANK CONTRACT 1186

\*\*\*\*TIME SENSITIVE RESPONSE REQUIRED\*\*\*

Dear Applicant:

The Department of Water Resources has completed its review of your application to lease the above-mentioned water right to the Water Supply Bank. I have enclosed two original Water Supply Bank Lease Contracts for your review and signature. Please sign and return ALL Lease Contracts within 14 days. Upon signature and return of the contracts, the Department will also sign the original contracts and return an executed copy to you. The Lease Contract is not considered final until you and the Department have both signed.

The right will automatically be released from the Bank on **December 31**, **2024**, unless the right is released earlier by the Board, or upon your request. To release the right from the Bank prior to the release date, submit a written request on the <u>Request to Release a Water Right from the Bank</u> form. To propose a new lease period, submit a new <u>Application to Sell or Lease a Water Right to the Water Supply Bank</u> form along with applicable fees to the Department. These forms are available from any IDWR office or from our public website at <a href="http://www.idwr.idaho.gov">http://www.idwr.idaho.gov</a>. Please note your right may not be available for immediate release if it has been rented.

Please review the conditions of acceptance listed on the Lease Contract, including #3 which says: "While a right is in the bank, **the lessor may not use the right** without approval of the department even if the right is not rented from the bank. Any violation of the terms of this lease may result in enforcement procedures pursuant to Idaho Code § 42-351 for illegal diversion and use of water and may include civil penalties pursuant to Idaho Code § 42-1701B."

If you have questions regarding this matter, please contact this office at <a href="mailto:bank@idwr.idaho.gov">bank@idwr.idaho.gov</a> or 208-287-4800.

Sincerely,

Water Supply Bank

Enclosures: Proposed Lease Contracts

Greg Sullivan – Brockway Engineering

### Parker, Cody

From:

Skinner, Corey

Sent: To: Friday, April 17, 2020 2:47 PM Erickson, Nathan; Storms, Scott

Subject:

RE: Lease/Rental package

#### I'm good if Nathan is good.

From: Erickson, Nathan

Sent: Friday, April 17, 2020 2:12 PM

To: Storms, Scott <Scott.Storms@idwr.idaho.gov>; Skinner, Corey <Corey.Skinner@idwr.idaho.gov>

Subject: RE: Lease/Rental package

I see no problems with the lease/rental package.

From: Storms, Scott

Sent: Friday, April 17, 2020 11:50 AM

To: Erickson, Nathan < Nathan.Erickson@idwr.idaho.gov >; Skinner, Corey < Corey.Skinner@idwr.idaho.gov >

Subject: Lease/Rental package

Hello Nathan and Corey,

Can you please review the attached lease/rental package review memos and maps for WRs 36-2130C, 36-8106C, 36-7850C, & 36-2684 and provide any response within the next 14 days.

Thank you very much.

Scott

Scott Storms
Senior Water Resource Agent
Idaho Department of Water Resources
208-287-4915
Scott.Storms@idwr.idaho.gov

#### Lease Review Memorandum

To: Water Rights 36-2684

From: Scott Storms

Date: April 16, 2020

Re: Water Supply Bank Lease Application 1657 for Contract 1186

**Purpose/Narrative:** Application to lease 47.3 acres of water rights (WR) 36-2684 to the Water Supply Bank (Bank) was received in March 4, 2020. The application was submitted by Greg Sullivan of Brockway Engineering, on behalf of the WR owners Doug and Laurel Grant. The proposal is a repeat/renewal of lease contract 359, which expired December 31, 2019. The proposal would lease in the pivot corners of two fields into the Bank. The application was submitted as part of a lease/rental package that includes rental of this right by Grant 4D Farms. The application included an agreement between Douglas and Laurel Grant and Grant 4D Farms stating they have a private agreement for the rental rate of WR 36-2684, and is signed by Douglas Grant and Duane R. Grant of Grant 4D Farms.

**Authority to File:** The owner of record on WR 36-2684 is Laurel and Douglas Grant, and the application is signed by the same. Department parcel records show the property at the place of use (POU and point of diversion (POD) as owned by the same. No concerns over authority to file.

Water Right Validity/Forfeiture Evaluation: The right was decreed in 2001 and the unirrigated field corners have been in the Bank since 2004. Department data showed the remainder of the field in the NE quarter of Sec. 28, T07S, R 25E as enrolled in the Conservation Reserve Enhancement Projects (CREP). Review of maximum NDVI for the years 2015 through 2019 show high likelihood that none of the enrolled acres were irrigated across this time period, as is required per CREP contract. An inquiry to the Idaho Soil and Water Conservation Commission revealed that this contract is current and valid through September 30, 2021. There are no further concerns over validity of the right.

**Injury Evaluation/Rentability**: There are no apparent concerns about injury to other water rights or water users.

**Enlargement of Use/Rentability:** The original application requested to lease 47.3 acres with a total flow rate of 0.80 cfs. The face of the right contains a flow rate equal to 0.0168 cfs per acres. At this rate per acres, 47.3 acres would equal a total flow rate of 0.79 cfs. The lease was adjusted to match this rate. There are no apparent concerns about enlargement in the use of water. Proper prior rental review should prevent any enlargement.

**Local Public Interest:** There are no apparent local public interest concerns.

**Beneficial Use/Conservation of Water Resources:** The lease appears consistent with the conservation of water resources in Idaho.

Department/Watermaster Comments: Watermaster and regional office comments were requested on April 17, 2020. No Can(@cn5 received.

#### Storms, Scott

From:

Chuck Pentzer < Chuck.Pentzer@swc.idaho.gov>

Sent:

Wednesday, March 11, 2020 9:41 AM

To:

Storms, Scott

**Subject:** 

RE: CREP Acres Owned by Douglas and Laurel Grant

Hi Scott:

That guid number: {D5B93D9D-B85D-4265-AF70-7897BADB9504} does show that they have an active CREP contract on 130.7 acres. That CREP contract is scheduled to expire on 9/30/2021, which frees up the water right on those acres unless they opt to re-enroll into the program. I think you have the shapefile for this already.

We can't display any information on the web or cloud, which really limits the accessibility of information. USDA also prohibits us from using modern cloud-based field data technology. They are stringent about PII potentially getting out to the public thru a shape file, Tract or Farm number etc. so you came to the right place for information!

We normally track our contracts in house by county code of the USDA administering office, & tract number, but with the name, guid, I was able to find their record, with no problem.

Let me know if you need additional information.

Chuck

Chuck Pentzer

Idaho Soil & Water Conservation Commission

Office 208-332-1794

Mobile 208-810-0765

chuck.pentzer@swc.idaho.gov

SOR & WATER
CONSERVATION COMMISSION

chuck.pentzer@id.usda.gov 322 E Front st. Suite 560 Boise, Id. 83702

From: Storms, Scott <Scott.Storms@idwr.idaho.gov>

Sent: Wednesday, March 11, 2020 8:59 AM

**To:** Chuck Pentzer < Chuck.Pentzer@swc.idaho.gov> **Subject:** CREP Acres Owned by Douglas and Laurel Grant

Hello Chuck,

I am reviewing an application for an Idaho Water Supply Bank Lease for water right 36-2648, owned by Douglas and Laurel Grant, located in the SE ¼ of Sec. 28, T07S, R 25E B.M. in Minidoka County. They are only looking at leasing a portion of this field to the Water Supply Bank, and according to data I have, the remainder of that field is in the CREP program. My database has this labeled as CREP ID D5B93D9D-B85D-4265-AF70-7897BADB9504. I'm not sure if that number correlates with how you guys track these contracts but I just wanted to check the status of it and make sure it is still in good standings. I was unable to find any sort of information pertaining to specific contracts on the Soil and Water Conservation Commission website, so I'm hoping you can help.

Thank you,

Scott

Scott Storms
Senior Water Resource Agent
Idaho Department of Water Resources
208-287-4915
Scott.Storms@idwr.idaho.gov



Hydraulics

Hydrology

Water Resources

RECEIVED

MAR 0 4 2020

DEPARTMENT OF WATER RESOURCES

March 2, 2020

Remington Buyer Idaho Water Supply Bank Idaho Department of Water Resources P.O. Box 83720 Boise, ID 83720-0098

Re: Doug and Laurel Grant Lease Application

Dear Mr. Buyer:

Attached to this letter is the lease application for Doug and Laurel Grant. The lease for Doug and Laurel Grant proposes to lease 47.3 acres of water right 36-2684 for the 2020-2024 irrigation seasons.

This 47.3 acres of water is to be rented by Gant 4D Farms.

Please copy our office on all correspondence regarding this application.

Sincerely,

Greg Sullivan, M.S., Engineer

Cc: Doug Grant

Enc: Lease Application, Aerial Map, Contract of Agreement, W-9 Form, Attachment 1-A,

Brockway Engineering Check# 15790 for \$250.00

CHARLES E. BROCKWAY, Ph.D., P.E.

CHARLES G. BROCKWAY, Ph.D., P.E.

2016 North Washington Street • Suite 4

> TWIN FALLS, IDAHO 83301

208 • 736 • 8543

FAX: 736 • 8506

