FORM 25 F. F. GE 16 V E D JUN 26 2020

84182 STATE OF IDAHO DEPARTMENT OF WATER RESOURCES APPLICATION FOR PERMIT

Ident. No. 95-17964

IDWR/NORTH

To appropriate the public waters of the State of Idaho

1.	Name o	of applic	ant(s)	Phone 208-818-8537												
	Mailing			City HAYDEN												
	·			SN.COM												
2.						· · · · · · · · · · · · · · · · · · ·										
	a. 🗌 S	 a. Send all correspondence for this application to the representative and not to the applicant OR Send original correspondence to the applicant and copies to the representative. b. The representative may submit information for the applicant but is not authorized to sign for the applicant OR 														
_		he repre	esentat	ney or oth	er documentation.											
3.		Source of water supply HAYDEN LAKE which is a tributary of SINK ocation of point(s) of diversion:														
4.	Locatio	n of poir	nt(s) of	,	ion:	1		1	T							
	Twp	Rge	Sec Gov Lot		1/4	1/4	1/4	County	Source		Local name or tag #					
	51N	03W	10			sw	NE	KOOTENAI	HAYDEN L	AKE						
	-															
										_						
-	\\/			. 41 5-	ll acciden				I.							
),	Water will be used for the following purposes: Amount0.04 forDOMESTIC purposes from1/1 to12/31 (both dates inclusive)															
	Amoun	(cfs or ac	e-feet pe	_ toto	(both dates inclusive)											
	Amoun			_ to11/	15 (both dates inclusive)											
	Amoun	(cfs or act	•	_ to	(both dates inclusive)											
	Amoun	(cfs or ac		to	(both dates inclusive)											
	Amoun	(cfs or ac	e-feet pe	r year)	11			purp	Joses Horn	_ 10	(both dates inclusive)					
S.	Total qu	uantity to	be a	opropri	ated is	s (a)	0.13	_ cubic feet per sec	cond (cfs) and/or (0)	_ acre-feet per year (af).					
7.	Propos	ed diver	ting w	orks:					DIDE IN	AKE TO I	DUBAD					
	a. Describe type and size of devices used to divert water from the source. PIPE IN LAKE TO PUMP.															
	b. Height of storage damN/A feet; active reservoir capacity acre-feet; total reservoir capacity															
	b. Height of storage damfeet; active reservoir capacity acre-feet; total reservoir capacity acre-feet. If the reservoir will be filled more than once each year, describe the refill plan in item 12. For															
	dams 10 feet or more in height AND having a storage capacity of 50 acre-feet or more, submit a separate Application															
	for Construction or Enlargement of a New or Existing Dam. Application required? Yes No															
	c. Proposed well diameter is inches; proposed depth of well is feet.															
	d. Is gr	d. Is ground water with a temperature of greater than 85°F being sought? ☐ Yes ☑ No														
	e. If well is already drilled, when?; drilling firm															
	well	was dril	led for	ng Permit No												
-								an Danaster and U.S.								
Rec	eived by					Date		For Department Use Time		liminary che	eck by					
ee		Das	Red	ceipted	by 🔪	fa		Receipt No.		, D	ate 10-26-2021					

8.	Descri	otion of	f propo	sed u	ıses (if irriga	ation o	only, g	jo to i	tem 9) :									
	a. Hyd	a. Hydropower; show total feet of head and proposed capacity in kW.																		
	b. Stockwatering; list number and kind of livestock,																			
		 Municipal; must complete and attach the <u>Municipal Water Right Application Checklist</u>. 																		
	d. Dor	nestic;	show	numb	er of I	nouse	holds	1 HO	ME											
	e. Oth	er; des	cribe 1	ully. I	RRIG	AHOI	N OF	2.9 AC	CRES											-
	19-																			
9.	Descri	otion of	f place	of us	e:															
	a. If w															ctic) i	n tha	corroc	nand	ing place
		se bek									e use	(Exai	iipie. i	ווווכוכו	Julie	suc) i	ii liie i	CONTES	ponu	ing place
	NE NW SW SE																			
	TWP	RGE	SEC	NE	NW	sw	SE	NE	NW	sw	SE	NE	NW	SW	SE	NE	NW	SW	SE	TOTALS
	51N	03W	10	0.3	0.5	1.6	0.5													2.9
				GL1	GL2	GL5	GL5													
	51N	03W	10	D	D	D	D													
				GL5	GL5	GL5	GL5													
	Tota	al numi	ber of	acres	to be	irriga	ted: _	2.	9											
10. Describe any other water rights used for the same purposes as described above. Include water delivered by a n										/a mu	ınicipality,									
	canal company, or irrigation district. If this application is for domestic purposes, do you intend to use this water, water from																			
	another source, or both, to irrigate your lawn, garden, and/or landscaping? 95-8795 - FRANTZ, MARTY, HAYDEN																			
	LAKE	WATE	R SOL	JRCE	FOR	IRRIC	SATIC	N PU	RPO	SES	ГНАТ	OVE	RLAP	THIS	APP	LICAN	ITS P	ARCE	EL.	
11.	a. Wh	o owns	the p	ropert	y at th	ne poi	nt of c	liversi	on? I	DAHC	DEF	PARTI	MENT	OF L	ANDS	S				
	b. Wh	o owns	the la	nd to	be irr	igated	or pla	ace of	use?	APP	LICA	NT								
	c. If th	e prope	erty is	owned	d by a	perso	n othe	er thar	the a	applica	ant, d	escrib	e the a	arrang	jemei	nt ena	bling t	he ap	plicar	nt to make
	this	filing:																	_	
12.	Descril	oe your	r propo	sal in	narra	tive fo	orm, a	nd pro	ovide	additi	onal e	xplan	ation	for an	y of th	e iten	is abo	ve. At	tach	additional
	pages															101	RRIG	ATE 2	2.9 A	CRE
λ.	PARCI				_												_			
91	En	10a	chm	ent	Ye	rm	it.	for	<u> 100</u>	<u>K -</u>	# <u>L</u> °	15:	55 <i>l</i>	145) "	<u> </u>	add	Pip	e in	lake
13.	Time re	equired	d for co	omple	tion o	f work	s and	appli	catior	of wa	ater to	prop	osed	benef	icial u	se is	5	/ears (ı	minim	um 1 year).
14.	MAPC	FPRO	POSE	D PR	OJE	T RE	QUIR	ED - A	Attach	an 81	½" x 1	1" ma	ıp or m	naps o	learly	ident	ifvina	the pr	opose	ed point of
																				to one (1)
																				ny willful approval.
	$\overline{}$	\ .		/)								20	1	1	4				
Sion	ature of	Applic	ant	-							Sin	nature	ONAn	plicant		>	2			
Jigi	Dar		Gra	r n							3	3/12	tee	1	701	- 1				
Prin	t Name				le)						Pri	nt Nam	10)			

JIM BRANNON 2 P 2757675000
KOOTENAI COUNTY RECORDER
DAP 6/15/2020 12: 31 PM
REQ OF NORTH IDAHO TITLE COMPANYCOEUR D' ALENE- RW
RECORDING FEE: \$15.00
Electronically Recorded

Escrow No.: N-51276

WARRANTY DEED

FOR VALUE RECEIVED, Carleen Janeanne Bradshaw, an unmarried woman, who acquired title as, Carleen Tracy, a single woman, Hereinafter called Grantor, does hereby grant, bargain, sell and convey unto Daniel N. Garn and Shelece Garn, Co-Trustees of the DANG Trust dated 12/11/2015, Grantee, whose address is: 7642 E. Gem Shores Rd., Hayden, ID 83835 the following described premises, County of Kootenai, State of Idaho to-wit:

Lot 4, Block 1, Gem Shores II, according to the plat recorded in Book "F" of Plats at Page 77, records of Kootenai County, Idaho.

EXCEPTING THEREFROM that portion described as follows:

beginning at the Northwesterly corner of said Lot 4, Block 1;

thence South 51°56'58" East, a distance of 104.58 feet to an Iron pin;

thence South 21°01'14" West, a distance of 611.30 feet to a point;

thence Southwesterly along the shoreline of Hayden Lake to a point that bears South 21°01'14" West, 660.99 feet from the Point of Beginning;

thence North 21°01'14" East, a distance of 660.99 feet to an iron pin and the Point of Beginning.

AND that portion of Lot 5, Block 1, Gem Shores II, according to the plat recorded in Book "F" of Plats at Page 77, records of Kootenai County, Idaho, more particularly described as follows:

beginning at an iron pin at the North corner of Lot 5, Block 1, Gem Shores II;

thence South 51°56'58" East, a distance of 86.14 feet;

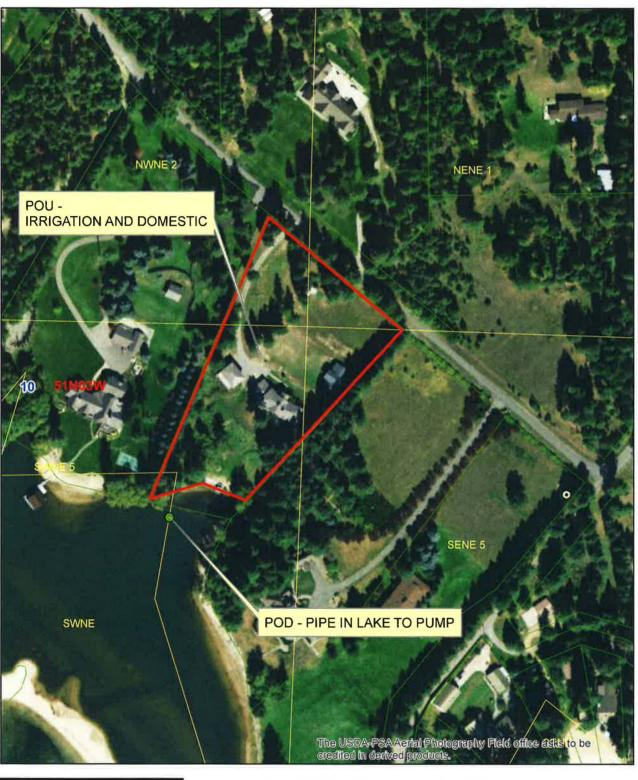
T11 - -----

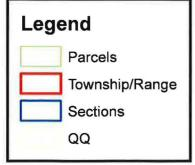
thence South 40°33'49" West, a distance of 506.17 feet to an iron pin at the corner between Lot 4 and Lot 5;


Page 1 of 2 - 6/10/2020

ID - Warranty Deed













State of Idaho DEPARTMENT OF WATER RESOURCES

NORTHERN Region • 7600 N MINERAL DR STE 100 • COEUR D ALENE, ID 83815-7763

Phone: (208)762-2800 • Fax: (208)769-2819 • Website: www.idwr.idaho.gov

Gary Spackman Director

July 7, 2020

DANIEL GARN SHELECE GARN 7642 E GEM SHORES RD HAYDEN, ID 83835-7143

RE: Application for Permit No. 95-17964

Dear Applicants:

The Department of Water Resources has received your water right application. Please refer to the number referenced above in all future correspondence regarding this application.

A legal notice of the application has been prepared and is scheduled for publication in the COEUR D ALENE PRESS on 7/16/2020 and 7/23/2020. Protests to this application may be submitted for a period ending ten (10) days after the second publication.

If the application is protested, you will be sent a copy of each protest. All protests must be resolved before the application can be considered for approval. If the protest(s) cannot be resolved voluntarily, the Department will conduct a conference and/or hearing on the matter.

If the application is not protested, the Department will process your application and notify you of any action taken on the application. If your application is approved, the Department will send you a copy of the permit.

Please contact this office if you have any questions regarding the application.

Sincerely,

Tammy Alleman

Administrative Assistant

Alleman, Tammy

From:

Alleman, Tammy

Sent:

Friday, July 10, 2020 11:00 AM

To:

'Mike Ahmer'; 'Horsmon, Merritt'; 'Chantilly. Higbee@deg.idaho.gov';

'Anna.Moody@deq.idaho.gov'

Subject:

Request for Comments for WR#95-17964

Dear Interested Agencies:

The Department of Water Resources is seeking written comment and/or recommendations from your agency regarding the above referenced Water Right applications. You can find copies of the applications at: http://www.idwr.idaho.gov/apps/ExtSearch/WRAJSearch/WRAJSearch.aspx.

This office can publish notice of the application as soon as the initial review is completed; therefore, your prompt response to this request is appreciated. If your agency desires to formally protest the approval of the application(s), you may do so after the notice is published by filing a written protest along with a \$25.00 filing fee within 10 days after final publication. The deadline for comments on the applications is August 3, 2020.

Please contact the Northern Region Office at (208) 762-2800 if you have any questions regarding the applications.

Thank you,

Tammy

Tammy Alleman
Administrative Assistant
Idaho Department of Water Resources
7600 N Mineral Drive, Suite 100
Coeur d'Alene, ID 83815-7763
Phone: (208) 762-2800
Fax (208) 762-2819

Alleman, Tammy

From:

Alleman, Tammy

Sent: To: Tuesday, July 7, 2020 2:38 PM 'LEGALS@CDAPRESS.COM'

Subject:

Legal Notice

Attachments:

Legal Notice for 84200, 95-17902, 95-17958, 95-17960, 95-17961, 95-17963 to

95-17965, 95-17967.docx

Please publish the enclosed legal notice in the <u>Coeur d'Alene Press</u> on the dates indicated <u>July 16th</u> <u>& June 23rd, 2020</u> (once a week for two consecutive weekly issues). If you cannot publish the notice on the proposed dates, please contact us immediately. Please send a proof once you have the article ready for print for our review.

An affidavit of publication must be submitted to the Department along with the publication bill. Please send the affidavit and bill to this office before **August 3, 2020**. Your cooperation is appreciated.

Thank you,

Tammy

Tammy Alleman
Administrative Assistant
Idaho Department of Water Resources
7600 N Mineral Drive, Suite 100
Coeur d'Alene, ID 83815-7763
Phone: (208) 762-2800
Fax (208) 762-2819

NOTICE OF PROPOSED CHANGE OF WATER RIGHT TRANSFER NO. 84200

GEM STATE WATER CO LLC. PO BOX 3388, COEUR D ALENE, ID 83816 has filed Application No. 84200 for changes to the following water right within KOOTENAI County: Right No. 95-10068; to see a full description of these rights and the proposed transfer, please see https://research.idwr.idaho.gov/apps/waterrights/querynewtransfers. The purpose of the transfer is to change a portion of the above rights as follows:

The applicant proposes to move a point of diversion from L4(NWNW) of Section 3, Twp 51N, Rge 04W to L2(NWNE) of Section 3, Twp 51N, Rge 04W.

For additional information concerning the property location, contact Northern Region office at (208)762-2800. Protests may be submitted based on the criteria of Idaho Code Sec. 42-222. Any protest against the proposed change must be filed with the Department of Water Resources, Northern Region, 7600 N MINERAL DR STE 100, COEUR D ALENE ID 83815-7763 together with a protest fee of \$25.00 for each application on or before 8/3/2020. The protestant must also send a copy of the protest to the applicant.

The following applications have been filed to appropriate the public waters of the State of Idaho:

95-17602

SETH ESTATES WATER ASSOCIATION 2964 E OBADIAH CT ATHOL, ID 83801-7201 Point of Diversion NENE S30 T53N R03W **KOOTENAI** County Source GROUND WATER Use: STOCKWATER 01/01 to 12/31 0.02 CFS Use: DOMESTIC 01/01 to 12/31 0.13 CFS Total Diversion: 0.15 CFS Date Filed: 07-23-2018

Place Of Use: DOMESTIC, STOCKWATER

T53N R03W S30 NENE, NWNE

95-17958

ASPEN HOMES & DEVELOPMENT LLC 1831 N LAKEWOOD DR STE A **COEUR D ALENE, ID 83814-2669** Point of Diversion NWSW S8 T52N R04W **KOOTENAI** County Source GROUND WATER Point of Diversion SWSW S8 T52N R04W **KOOTENAI** County Source GROUND WATER Use: DOMESTIC 01/01 to 12/31 Total Diversion: 0.13 CFS Date Filed: 06-18-2020 Place Of Use: DOMESTIC T52N R04W S17 NENW, L3(NENW), L3(NWNW) Place Of Use: DOMESTIC T52N R04W S18 NENE Place Of Use: DOMESTIC T52N R04W S8 NESW, NWSW, L6(NWSW), SWSW, L5(SWSW), SESW, L5(SESW)

95-17960

JARED D ANDERSON 910 N B ST **COEUR D ALENE, ID 83814-2214** Point of Diversion SENW S5 T49N R04W **KOOTENAI** County Source GROUND WATER Use: DOMESTIC 01/01 to 12/31 0.1 CFS

Use: STOCKWATER 01/01 to 12/31 0.02 CFS Total Diversion: 0.12 CFS Date Filed: 06-23-2020 Place Of Use: DOMESTIC,STOCKWATER T49N R04W S5 SENW

95-17961

KATHERINE CAMPBELL
KENT DURAND
2376 S KINDRED TRL
COEUR D ALENE, ID 83814-7173
Point of Diversion NENE
S26 T50N R05W
KOOTENAI County
Source GROUND WATER
Use: DOMESTIC
01/01 to 12/31
Total Diversion: 0.04 CFS
Date Filed: 06-25-2020
Place Of Use: DOMESTIC
T50N R05W S26
NENE, SENE

95-17963

RONALD & MAUREEN PAYNE LIVING TRUST
16546 N SALEM RD
HAYDEN, ID 83835-9869
Point of Diversion NESE
S28 T52N R03W
KOOTENAI County
Source GROUND WATER
Use: DOMESTIC
01/01 to 12/31
Total Diversion: 0.04 CFS
Date Filed: 06-24-2020
Place Of Use: DOMESTIC

95-17964

T52N R03W S28 NESE

DANIEL GARN SHELECE GARN 7642 E GEM SHORES RD HAYDEN, ID 83835-7143 Point of Diversion SWNE S10 T51N R03W **KOOTENAI** County Source HAYDEN LAKE Tributary SINKS Use: DÓMESTIC 01/01 to 12/31 0.04 CFS Use: IRRIGATION 03/15 to 11/15 0.09 CFS Total Diversion: 0.13 CFS Date Filed: 06-26-2020 Place Of Use: DOMESTIC T51N R03W S10 L5(NENE), L5(NWNE), L5(SWNE), L5(SENE) Place Of Use: IRRIGATION T51N R03W S10 L1(NENE), L2(NWNE), L5(SWNE), L5(SENE) Total Acres: 2.9

95-17965

JOSEPH BOWEN
JANA BOWEN
6744 E GRETA AVE
POST FALLS, ID 83854-8003
Point of Diversion NESE
S9 T51N R03W

KOOTENA! County Source HAYDEN LAKE Tributary SINKS Use: DOMESTIC 01/01 to 12/31 Total Diversion: 0.04 CFS Date Filed: 06-26-2020 Place Of Use: DOMESTIC T51N R03W S9 L3(NESE)

95-17967
ROBERT P PARKER
SHARRON A PARKER
2105 E CHERRY TREE LN
SPOKANE, WA 99203-5019
Point of Diversion SENE
S14 T53N R05W
KOOTENAI County
Source SPIRIT LAKE
Tributary SPIRIT CREEK
Use: DOMESTIC
01/01 to 12/31
Total Diversion: 0.04 CFS
Date Filed: 07-02-2020
Place Of Use: DOMESTIC
T53N R05W S14

SENE, L1(SENE)

Permits will be subject to all prior water rights. For additional information concerning the property location, contact the Northern office at (208)762-2800; or for a full description of the right(s), please see

https://idwr.idaho.gov/apps/ExtSearch/WRApplicationResults/. Protests may be submitted based on the criteria of Idaho Code § 42-203A. Any protest against the approval of this application must be filed with the Director, Dept. of Water Resources, Northern Region, 7600 N MINERAL DR STE 100, COEUR D ALENE ID 83815-7763 together with a protest fee of \$25.00 for each application on or before 8/3/2020. The protestant must also send a copy of the protest to the applicant.

GARY SPACKMAN, Director Published on 7/16/2020 and 7/23/2020