ID No. 7P-63-225

# MAY 0 5 2016

#### STATE OF IDAHO

### DEPARTMENT OF WATER RESOURCES

WATER RESOURCES WESTERN REGION

## APPLICATION FOR TEMPORARY APPROVAL OF WATER APPROPRIATION

(For a use not intended to become an established water right, not to exceed a total diverted volume of five (5) acre-feet, and not to exceed one (1) year duration in accordance with Section 42-202A, Idaho Code.)

Name of applicant: Gary Joe Lowels Phone: 208-871-633																			
Name of applicant: 6ar Joe Lowers  Address: 11/64 71699 Boyse Id 83709  1. Source of water: Big Ow C. Reek & Banner Stributary to River  Phone: 208-871-633  Email GIDEN wall Dictord con																			
	irce of w					1		§ 6	sanna	23	_ tribı	itary to	Bo	200	Riv	ier			
	ation of 1																		
TWP	RGE	RGE SEC GOVT LOT			1/4	1/4	1/4		County			Source					Local name or tag #		
811	8E	32		SW	SW		Boise			Big OWI CREEK									
811	88	SE 31 SE			SE	SE					LBanner CReek}								
3. Lo	cation of	f place o	of use:																
TWP	RGE	SEC	NE					N	NW			SW				S	SE		Totals
IWI	KGE		NE	NW	SW	SE	NE	NW	sw	SE	NE	NW	SW	SE	NE	NW	SW	SE	Totals
	Sour	No.																	
	94	16																	
4. De	scribe p	roposed	use of	water	4	igh	B	an h	(										
_																			
_																			
5. Amount of water:																			
Maximum rate of diversion cfs or gpm.           Maximum daily volume AF; total volume AF.																			
6. Duration of diversion: from May 15 to Nov 30 Day-month																			
	b. Who owns the property at the requested point of diversion?   BLM / Forest Service  b. Who owns the land to be irrigated or place of use?   BLM / Forest Service																		
	If the p											100						water	:
	_	lai		-	•								_	-					
9. Ad	lditional	remark	s:																
_																			
_																			
I here	hv ackn	owledg	e that	Lass	ume	all risl	c if th	e div	ersion	and 1	ise o	f the w	ater 1	ınder	this a	nnray	zal ini	ures o	ther water
I hereby acknowledge that I assume all risk if the diversion and use of the water under this approval injures other water rights of I certify this is a temporary use and that I am not seeking a continuing right to use water.																			
Jay 080 5-5-16																			
Signature of applicant  Date  SISILE  Time 9:45																			
			ved by _ 0 fee rece	eipted l	ov ov	7	21	Dat	# <b>L</b>	704	41:	56	Time	* <u> </u>	15/	16			
			master C			eived?	70	ntal	8001	ata	ache	A	— Date	u	1291	16			

# ACTION OF THE DIRECTOR, DEPARTMENT OF WATER RESOURCES

This is to certify that the department has examined this application for temporary approval to use water under the provisions of Section 42-202a, Idaho Code, and has determined that:
A. The application for temporary approval should be denied.
B. The application for temporary approval should be approved, since
<ol> <li>The temporary approval can be properly administered.</li> <li>Other water sources are not readily available.</li> <li>The approval is in the public interest.</li> <li>The approval will not injure known public values associated with the water source or any known water rights.</li> </ol>
This application is therefore hereby:
A. DENIED
B. APPROVED, subject to the following conditions:
1. Diversion and use of water under this approval is subject to all valid existing water rights.
2. The applicant assumes all risk the use of the water under this approval may injure other water rights.
3. This authorizes a maximum diversion of <u>2.0</u> AF and a maximum rate of diversion of <u>3.70</u> CFS or <u>GPM</u> .
4. This approval does not grant a right-of-way across the land of another, does not create a continuing right to use the water and may not be used in connection with a use which requires a continuing water supply.
5. The department may cancel this approval at any time if the department identifies injury to other water rights.
6. This approval does not create a continuing right to use water.
7. The holder of this temporary permit shall not divert at a rate or in a manner that will significantly reduce the flow in the water source or otherwise adversely affect fish, wildlife or other public values.
8. A ¼ inch mesh screen shall be installed on the pump intake.
9. Direct discharge of waste water/slurry into rivers, creeks, or streams is <u>not</u> authorized.
10. All equipment involved with transporting water shall be treated/sterilized prior to use to avoid spread of invasive aquatic species and may require inspection. Contact the Idaho State Department of Agriculture ( <a href="www.agri.idaho.gov">www.agri.idaho.gov</a> ) for specific recommendations at 208-332-8500 or by email to <a href="mailto:info@agri.idaho.gov">info@agri.idaho.gov</a> .
11. This temporary use of water remains subject to control of the Boise River Watermaster.
12. This approval is subject to the availability of Boise River Rental Pool water to mitigate water losses and injury to existing water rights. This authorization will require the rental of AF of water from the Boise River Rental Pool (2 AF minimum). Contact Boise River Watermaster, 208-908-5480.
13. This approval expires on
Signed this

# COPY

# BOISE RIVER RENTAL POOL LEASE AGREEMENT FOR 20\_\_\_\_\_

	The Committee of Water District No. 63 being authorized pursuant to Idaho Code  Section 42-1765 to lease stored water which has been provided to the Boise River Rental Pool by water users who own reservoir space and have excess supplies for the current year, does agree to sell
	Other: Mening On Source: Pump H.P Lift
	Pump H.PLift
	Headgate(canal name if appropriate)
•	Description of place of use:
	Legal Description:  Total number of acres irrigated
9999999999999	Total number of actes in gated  IE 29 day of April 2016.
Palate Bally	oo and
PUR PUR STATI	Total number of acres irrigated  Dated this 29 day of April 2016.  Gay Joe Lowers  (name)  Why Trong Brise, Ide 3709  (address)
TATI	(name)  (mame)  (address)  (address)  (address)
	County of Ada
	On this <u>29</u> day of <u>April</u> 20 <u>16</u> , before me the undersigned Notary Public in and for said county and state, personally appeared <u>Lowers</u> , known to me to be the person whose name is subscribed to within instrument and acknowledged to me that he executed the same.  IN WITNESS WHEREOF, I have hereto set my hand and affixed my official seal, the day and year in this certificate first written.
	Notary Public in and for Idaho Residing at: Carryon County
	I have accepted the request of form the Boise River Rental Pool this day day of April 20/6.
	ENTERED Watermaster, Water District No. 63
	APR 2 9 2016 Agent for the Committee of Water

STATE OF IDAHO WATER DISTRICT #63

## **GPS & Driving Directions**

### **GPS** Coordinates


Marker Degrees/Minutes

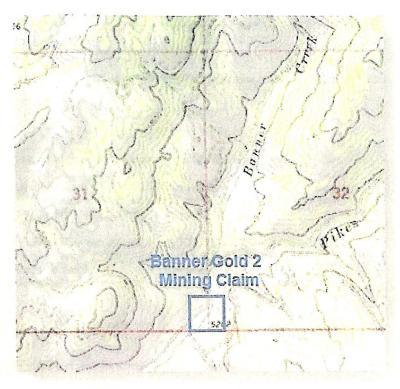
 NW Corner
 43°58′52.712″N, -115°33′0.066″W


 NE Corner
 43°58′52.712″N, -115°32′50.837″W

 SE Corner
 43°58′46.229″N, -115°32′50.837″W

 SW Corner
 43°58′46.229″N, -115°33′0.066″W









# State of Id .o DEPARTMENT OF WATER RESOURCES

Western Region • 2735 Airport Way • Boise, Idaho 83705-5082 Phone: (208) 334-2190 • Fax: (208) 334-2348 • Website: www.idwr.idaho.gov

C.L. "BUTCH" OTTER Governor

GARY SPACKMAN Director

May 13, 2016

GARY JOE LOWERS 11164 TIOGA BOISE ID 83709

RE: Temporary Permit No. TP-63-225

Dear Applicant:

Your application for Temporary Water Appropriation has been approved and is enclosed.

Please be advised the approval only authorizes the temporary use of water. It does not grant trespass or other activity on public land or on private property.

Please note the conditions of approval to understand the limitations associated with the temporary use of water. The expiration date cannot be extended under this temporary approval.

If you have any questions regarding this matter, please call me at 208-334-2190.

Sincerely,

Nick Miller Manager

Western Regional Office

**Enclosures**