IDAHO DEPARTMENT OF WATER RESOURCES Proof Report

Water Permit 47-8067

Owner Type	Name and Address
Current Owner	HARVEY MONTGOMERY
	, ZZ

Status: Relinquished

 Source
 Tributary

 Beneficial Use
 From
 To
 Diversion Rate
 Volume

 Source and Point(s) of Diversion
 From
 Source and Point(s) of Diversion
 Place Of Use
 From
 Source and Point(s) of Diversion
 From
 Source and Point(s) of Diversion

 Place Of Use
 From
 Source and Point(s) of Diversion
 From
 From
 Source and Point(s) of Diversion
 From
 From
 Source and Point(s) of Diversion
 From
 From

Water District Number: TBD Mitigation Plan: False

Combined Use Limits

<u>SubCase:</u> N/A

Water Supply Bank: N/A

age 3 of 10

8/7/2020

State of ______aho DEPARTMENT OF WATER RESOURCES



7-8061

1301 North Orchard Street, Statehouse Mail, Boise, Idaho 83720 - (208) 327-7900

CECIL D. ANDRUS

GOVERNOR R. KEITH HIGGINSON DIRECTOR

December 10, 1990

RE: APPLICATION FOR PERMIT NO. 47-8067

Dear APPLICANT:

Due to the Swan Falls litigation, Department approval of the enclosed application may have been delayed. The Department is presently reviewing your application and may authorize the proposed development.

The purpose of this letter is to determine: (1) if you are still interested in developing the project, and (2) the extent of development, if any, that has already occurred under the application. Enclosed are two forms requesting information which will help the Department expedite the processing of the application.

1. If you have abandoned or have no interest in continuing with your plans for development of the project, please complete the enclosed withdrawal form and return it to the Department. If you request a withdrawal of the application and the application was not previously advertised, the department will refund your original filing fee.

2. If you wish to continue with your proposed development plans, or have completed all or a portion of the proposed development before October 1, 1984, then you must complete and return the enclosed questionnaire. You may use the questionnaire and enclosed application to make any comments &/or amendments concerning the application. Your completion of the questionnaire will expedite processing and help the department determine if the water diverted under the application is public water or trust water. Approved trust water applications may be subject to additional conditions.

Failure to return either of the above forms within thirty (30) days of the date of this letter is cause for the Department to void the application.

Please be further advised that if any undeveloped portion of your proposed project is greater than 200 acres, the department will issue a notice requesting additional information as required by Water Appropriation Rule 4,5. (copy enclosed). In particular, rules 4,5,3. through 4,5,3,5. apply to your project if it is more than 200 acres. If necessary, the rule 4,5. information notice will be sent to you after you return the questionnaire. Page 2

If you have questions concerning the content of this letter or about completing the forms, please contact Tim Luke at the address below or by calling directly at 327-7864. The enclosed forms and all other relative information must be returned within thirty (30) days to:

> Idaho Department of Water Resources Statehouse Mail Boise, Idaho 83720-9000 Attn: Tim Luke

Please note that a copy of your application is enclosed. The application number is also shown on the enclosed questionnaire.

Sincerely,

TIM LUKE Sr. Water Resource Agent

Enclosures

DS, Main could in sail fact on abiling. Then 9. can get it all the getter . Thenkey with alling - Line a lover 30 days though When I find Out it mught be a losed time on noush. hetter to the site they had meeting ale of and samp call backs murph be de and of the yellow bank, they served Further but whall to de vier there and 3. Could get a dould & duillow must cut 9 Would Lobe & he able to said Dear Sir : took yours Chief, operationa Bureau. L. Dece boylon Department of Water Resources 10EE3-Z28 81-tmp 1479, Julle, gdur PT#1 8861 22 DUA BLA TOTA

ER-DEPARTMENT MEMO ----DATE 8-16-88 FROM Slen 10 Fill 47-8067 - the applicant called today of odvised he is having difficulty in locating a well duller. - He plans to submit a request to extend the drilling permit w/constr to hopefully start in the 12 spring when doublers SIGNATURE may be available.

][[(何)]] 7-8067 .1111 - 3 1988 Halfester, Idahos June 2 /88 Department of Water Resources Dept. Water Resources Doine Ida . Mr. Dear Sapton Chie of Operations Dear Sir In answer to your letter May 18/55 Strane Pard Permit ee froo long ago I have staked the shot to drill, I have at least 3 drillers all say their busy Aust more, so will bust have to stay a terone. Have Contacted 2 insurance Companies which seem to be Very alow, but Jum Hanningonquinger We have the money waiting on it all may be I should take a past auger, have my picture, to show some drillow, helpe?? I'm trying it will come Thope Thanks to you. P.S. Shary been checking Lolks in THIN FALLS!



State of It ho DEPARTMENT OF WATER RESOURCES

1301 North Orchard Street, Statehouse Mail, Boise, Idaho 83720 - (208) 334-7900

May 18, 1988

CECIL D. ANDRUS govenor R. KEITH HIGGINSON director

Harvey Montgomery Rt. 1, Box 4451 Twin Falls, ID 83301

RE: Application for Permit No. 47-8067

Dear Mr. Montgomery:

This letter is a follow-up to my letter of October 27, 1987 to you in connection with the above referenced application.

Before the department can further consider the application, you need to submit a bond in the amount of \$5,000 as required by Section 42-233, <u>Idaho Code</u>, a drilling prospectus prepared by the well driller you have selected and a drilling permit application together with a \$100 drilling permit fee.

During the last session of the legislature, the bond requirement in Section 42-233, <u>Idaho Code</u>, was changed. Instead of having to maintain the bond throughout the life of the low temperature geothermal well (temperature between 85 degrees F. and 212 degrees F.), the bond only has to remain in place for one year after completion of the well or until released in writing by the Director of the department, whichever occurs first.

Please advise the department within 30 days of your plans for development of the proposed project and advise us of the time frame in which you will be submitting the required documents. If the department does not hear from you, the application will be voided from department files.

Feel free to contact the department if you have questions. We have an office in Twin Falls (phone 734-3578) which likely is the most convenient one to contact.

Sincerely. raylor GLEN SAXTON

Chief, Operations Bureau

c: Southern Region



State of Idaho PARTMENT OF WATER RESOURCES

STATE OFFICE, 450 W. State Street, Boise, Idaho

CECIL D. ANDRUS Governor

A. KENNETH BUNN Director Mailing address: Statehouse Boise, Idaho 83720 (208) 334-4440

October 27, 1987

Harvey Montgomery Rt. 1, Box 4451 Twin Falls, Idaho 83301

RE: APPLICATION FOR PERMIT NO. 47-8067

Dear Mr. Montgomery:

The department has completed the advertising and preliminary review of the above referenced application and is ready to issue a permit upon your compliance with newly enacted sections of the <u>Idaho Code</u> which became effective July 1, 1987. The department has also received your letter dated October 15, 1987, in which you request delay in the processing of the application.

Section 42-233, Idaho Code, requires that in order to construct the proposed low temperature geothermal well, (a well having a bottom hole temperature greater than 85 degrees Fahrenheit but less than 212 degrees Fahrenheit), you must file a surety bond or cash bond with the Director of the department in an amount not less than \$5,000 nor more than \$20,000. For your proposed use the bond required will be \$5,000 and must remain in effect until the well is abandoned. Enclosed for your information and reference is a copy of the Code section and bond forms.

In addition to submitting the bond, the driller engaged to construct the well will have to submit a drilling prospectus to the department describing proposed construction, casing and sealing of the well for review and approval prior to actual construction of the well.

Based on your request to delay processing of the application until the spring of 1988, the department will grant a delay under provisions of Rule 4,1,4. of the Water Appropriation rules and regulations. By May 1, 1988, you need to submit the bond, and drilling prospectus to the department in

Page 2

order for the department to further consider your application. Failure to submit the required information will be cause for the department to void the record of the application pursuant to provisions of Section 42-204, Idaho Code.

If you have questions, please feel free to contact this office or our Southern Regional office, phone 734-3578.

Sincerely,

L. GLEN SAXTON

Chief, Operations Bureau

Enclosures

.cc: Southern Region G.W. Prot. Sec.

MEMO

To:47-8067 From: John Beal

5. P. F

This proposed well is located 12 miles south of the TFGWMA. The approval should include the condition:

The well drilling permit will be approved when the following items are received and approved.

- A drilling plan shall be submitted to the dept. showing the propsed casing, grouting and other proposed construction features.

- As required by Section 42-233 IC, a \$5000 cash or surety bond shall be submitted by the owner to the Dept

John Beal is holding drilling permit application in his area - kw 10/21/87

Hallister, Sclaho 1914/87 I can see now I should have started OCT 1 9-1987 a lat sconer. Department of Water Desources What I really want is good warm water in I don't get it get probably Cap Wally Water Reserver Stake. Wir, John Beal This would bring in money to hard hit Dear Lir : I dates as we live on 93 Hi way & trying for Hat water pash resort like affair. Jam Writting in vor Permit P 47-08067. I Would certainly thank your We Can make this come out better . I had a permit serviced yoare ago; but 3 Was in the Haspital & have had very back yours Truly Ruch, I have 2 to 4 deperant kinds in Cancer; pactors don't even know what it Hervey Mion Gonary all is & this Well is coming at a bad time for me But I did yet it ron Several Blood transpirous from I believe I have found 201 3 things that is Curring this, I hope " US hat I would likets do is put this of Until spring, I have talked to several drillere all seem to be bury & 5 Want to ininh it all. also We go with in the venter of to loan L908-LH



Set Idaho DEPARTMENT OF WATER RESOURCES

SOUTHERN REGION

CECIL D. ANDRUS Governor

A. KENNETH DUNN Director 2148 4th Ave. E. Twin Falls, Idaho 83301 (208) 734-3578

August 18, 1987

Harvey Montgomery Rt. 1, Box 4451 Twin Falls, ID 83301

Re: Application for Permit No. 47-8067

Dear Mr. Montgomery:

The Department of Water Resources acknowledges receipt of your water right application for permit. The application has been assigned identification No.47-8067. Please refer to this number in all further correspondence.

This office will be advertising the application in the Times News on 9/3 & 9/10/87. The advertisement will be published correctly for two weeks, and a period of ten days following the second publication will be allowed for the submittal of protests.

If the application is protested, you will be sent a copy of the protest. The protest must be resolved before the application is approved or denied. If the protest is not resolved voluntarily, this Department will conduct a conference and/or hearing on the matter.

If the application is not protested, it will be forwarded to our state office in about five weeks. State office personnel will conduct a complete review prior to final processing of the application and will notify you of the outcome of this review. When a permit is issued, you will be sent a copy. A typical processing time for an unprotested application is about eight weeks.

Please feel free to contact this office if you have any questions regarding this procedure.

Very truly yours,

Loren O. Holmes, P. E. Southern Region Supervisor

LOH:mb



DEPARTMENT OF WATER RESOURCES SOUTHERN REGION

CECIL D. ANDRUS Governor

A. KENNETH DUNN Director 2148 4th Ave. E. Twin Falls, Idaho 83301 (208) 734-3578

August 18, 1987

Gary R. Burkett Idaho Dept. of Health & Welfare P.O. Box 1626 Twin Falls, ID 83301

RE: Application for Water Permit No. 47-8067

Dear Mr. Burkett:

Enclosed for your information is a copy of an application for water permit which has been filed with this office.

If you have any questions or need additional information regarding this application, please feel free to contact this office.

Very truly yours,

Loren O. Holmes, P.E. Southern Region Supervisor

LH:MB

Enclosure



S of Idaho DEPARTMENT OF WATER RESOURCES

SOUTHERN REGION

CECIL D. ANDRUS Governor

A. KENNETH DUNN Director 2148 4th Ave. E. Twin Falls, Idaho 83301 (208) 734-3578

August 18, 1987

Times News P.O. Box 548 Twin Falls, ID 83301

Re: 47-8067

Gentlemen:

Enclosed you will find a legal notice which we wish to have published once a week for two consecutive weekly issues of your newspaper. We have inserted the publication dates allowing ample time for you to submit us a galley proof for review before publication.

After sending us a galley proof, proceed with the publication on the dates we have inserted, assuming the notice is correct. If we have any corrections, we will notify you before the first publication. If you cannot publish the notice on the proposed dates, please contact us immediately.

In order to receive payment, an affidavit of publication must be submitted to the Department along with the publication bill.

Very truly yours,

Mary A. Baldwin Sec/Office Coord.

Encl:

/8784 legl g-180,1641 005.0 IN 08/25 13:22

x = y

NOTICE OF APPLICATION FOR WATER PERMIT The following applica-tion (s) have been filed to appropriate the public waters of the State of Idaho:

47-8067 Harvey Montgomery Rt. 1, Box 4451; Twin Falls Idaho 83301 SOURCE: Groundwater Diversion Pt: SENE, Sec. 28, T12S, R16E, Twin Falls County; in Hollister. 47-8067

Hollister. Use: Domestic (0.06CFS) Commercial (2.00CFS) Date Filed: July 14, 1987 In: SENE, Sec. 28, T12S, R16F

In: SENE, Sec. 28, T12S, R16E The permit(s) will be subject to all prior water rights. Protests must be filed with Director, Dept. of Water Resources, Southern Region, 2148 Fourth Avenue East., Twin Falls, Idaho 83301 on or before September 21, 1987. Norman C. Young, Ac-ting Director PUBLISH: Thursday, September 3 and 10, 1987.

£.

NOTICE OF APPLICATION FOR WATER PERMIT

The following application (s) have been filed to appropriate the public waters of the State of Idaho:

47-8067

Harvey Montgomery

Rt. 1, Box 4451; Twin Falls, ID 83301

SOURCE: Groundwater

Diversion Pt: SENE, Sec. 28, T125, R16E, Twin Falls County; in Hollister.

Use: Domestic (0.06 CFS) Commercial (2.00 CFS)

Date Filed: July 14, 1987

In: SENE, Sec. 28, T12S, R16E

The permit (s) will be subject to all prior water rights. Protests must be filed with the Director, Dept. of Water Resources, Southern Region, 2148 Fourth Avenue East., Twin Falls, Idaho 83301 on or before September 21, 1987.

Norman C. Young, Acting Director

Published 9/3 & 9/10/87

	state of IDAHO Ident. No. #7-80
	DEPARTMENT OF WATER RESOURCES
	To appropriate the public waters of the State of Idaho
1	Name of applicant Harvey Montgomery Phone (208) 6.55-43.
	Post office address Rt. 1 Box 4451, Twin Falls, ID 83301
	Source of water supply ground water which is a tributary of
3	Location of point of diversion is <u>SE</u> ¼ of <u>NE</u> ¼ of <u>¼, Govt. Lot</u>
	Sec 28 Township Range B.M. Twin Falls County; addition
	points of diversion if any:
L	Water will be used for the following purposes:
	Amount 100 for dornestie purposes from 1/1 to 12/31 (both dates inclusiv
	Amount $\frac{100}{(cls constrained for constrain$
	Amount for purposes from to (both dates inclusiv
	Amount for purposes from to (both dates inclusiv
5	Total quantity to be appropriated is (a) 2.00 and/or (b)
6	Cubic feet per second acre feet per annum acre feet per annum
	a. Description of ditches, flumes, pumps, headgates, etc. Atta well and pump
	b. Height of storage dam /A feet; active reservoir capacity N/A acre-feet; tota
	reservoir capacity N/A acre-feet; period of year when water will be diverted to storage:
	c. Proposed well diameter is $4'' - 6''$ inches; proposed depth of well is $800 - 900'$ feet.
	d. Is ground water with a temperature of greater than 90°F being sought?

ĸ

A 2 - a name with a rate from the short of a

A. T. Mar. Marchene and

47-8067

8. Description of proposed uses (*if irrigation only, go to item 9*):

- a. Hydropower; show total feet of head and proposed capacity in KW. _____/A
- b. Stockwatering; list number and kind of livestock. __//A
- c. Municipal; show name of municipality. ______
- d. Domestic; show number of households. possibly 3; maybe 0

e. Other; describe fully. It not water can be obtained, will be used primary for commercial not water buths and for pool.

9. Description of place of use:

- a. If water is for irrigation, indicate acreage in each subdivision in the tabulation below.
- b. If water is used for other purposes, place a symbol of the use (*example: D for Domestic*) in the corresponding place of use below. See instructions for standard symbols.

TWP	RANGE	SEC.		N	E¼		NW14				SW1/4				SE¼				
_			NE¼	NW¼	SW1⁄4	SE¼	NE¼	NW1/4	SW1⁄4	SE1/4	NE ¹ /4	NW1/4	SW1/4	SE¼	NE1/4	NW1/4	SW1/4	SE ¹ /4	TOTALS
125	14 E	28				DC													
							2												
										~~~~									
											_								
_																			

Total number of acres to be irrigated _____  $\mathcal{O}$ ____

10. Describe any other water rights used for the same purposes as described above. _______

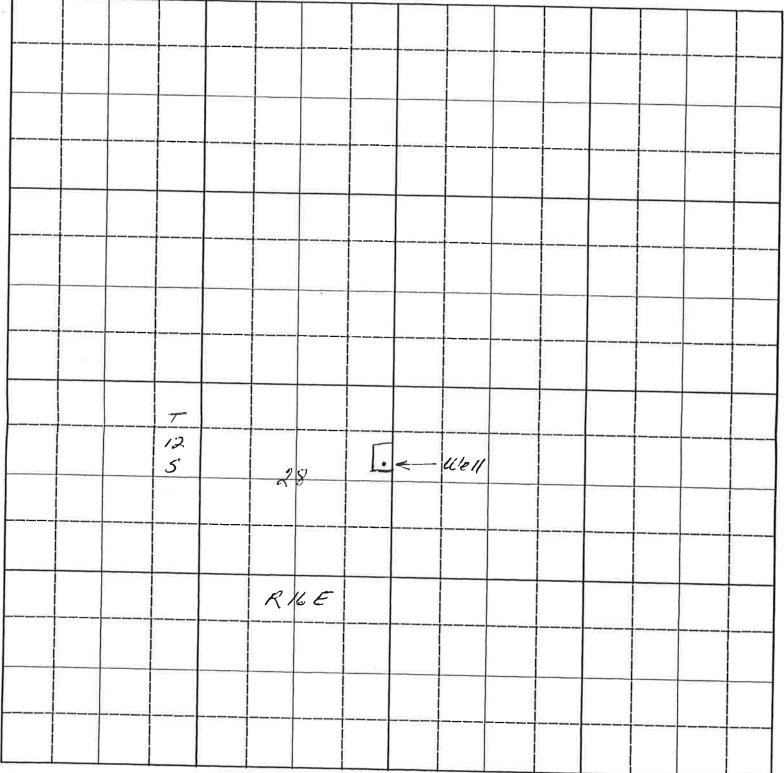
11. a. Who owns the property at the point of diversion? Applicant

b. Who owns the land to be irrigated or place of use? Applicant

c. If the property is owned by a person other than the applicant, describe the arrangement enabling the applicant to make this filing. N/A

12. Remarks: Driller will be Arnold Elsing Well Drilling, Addison Ave. W., Twin Falls, ID. Effluent will be Mandled in accordance with the Dept. of Environmental quality, or other appropriate governmental body.

13. Map of proposed project: show clearly the proposed point of diversion, place of use, section number, township and range number.



Scale: 2 inches equal 1 mile.

BE IT KNOWN that the undersigned hereby makes application for permit to appropriate the public waters of the State of Idaho as herein set forth.

Sarver Montgomerel

Proposed Priority 7/14/87	
Received by M. Baldwin Date _7/14/87_ Time / 2:14	Preliminary check by
Fee \$ 6.5 Receipted by M. Baldmin #_	
Publication prepared by M. Baldwin Date 8/18/8	7 Published in <u>Times News</u>
Publication approved <u>M. Baldwin</u>	Date 9/23/87
ACTION OF THE DIRECTOR, DEPARTME	NT OF WATER RESOURCES

This is to certify that I have examined Application for Permit to appropriate the public waters of the State of

47-8067 Idaho No. APPROVED ______, and said application is hereby __

1. Approval of said application is subject to the following limitations and conditions:

a. SUBJECT TO ALL PRIOR WATER RIGHTS.

b. Proof of construction of works and application of water to beneficial use shall be submitted on or before

- November 1
- c. The rate of diversion, if water is to be used for irrigation under this permit, when combined with all other water rights for the same land shall not exceed 0.02 cubic feet per second for each acre of land.
- d. The water right acquired under this permit if for hydropower purposes shall be junior and subordinate to all rights to the use of water, other than hydropower, within the State of Idaho that are initiated later in time than the priority of this permit and shall not give rise to any right or claim against any future rights to the use of water, other than hydropower, within the State of Idaho initiated later in time than the priority of this permit.
- e. Other:

Prior to the diversion of water under this permit a flow measurement port or other device as specified by the Department shall be installed to provide for the installation of measuring equipment and the determination of the rate of diversion by the Department.

Permit holder shall comply with the drilling permit requirements of Section 42-235, Idaho Code.

Permit holder shall commence the excavation or construction of diverting works within one year of the date this permit is issued and shall proceed diligently until the project is complete.

Consumptive use of water under this permit shall not exceed 2.0 acre feet per day.

Return flow if discharged to a subsurface system must be authorized by a separate injection well permit, and return flow if discharged to a surface water system shall meet Idaho Water Quality Standards.

A drilling plan shall be submitted to the department showing the proposed casing, grouting and other proposed construction features. conflored 233 w/ cset 233 ct + 2 - 235

As required by Section 42-233, Idaho Code, a \$5000 cash or surety bond shall be submitted by the owner to the department.

Witness my hand this _____ day of October, 1987.

Director

NOTICE OF APPLICATION FOR WATER PERMIT The following application (s) have been filed to appropriate the public waters of the State of Idahe:

47-8067 Harvey Montgomery Rt. 1, Box 4451; Twin Falls Idaho 83301 SOURCE: Groundwater Diversion Pt: SENE, Sec. 28, T12S, R16E, Twin Falls County; in Hollister. Use: Domestic (0.06CFS) Commercial (2.00CFS)

Date Filed: July 14, 1987 In: SENE, Sec. 28, T12S, R16E

The permit(s) will be subject to all prior water rights. Protests must be filed with Director, Dept. of Water Resources, Southern Region, 2148 Fourth Avenue East., Twin Falls, Idaho 83301 on or before September 21, 1987. Norman C. Young, Acting Director PUBLISH: Thursday.

September 3 and 10, 1987.

Affidavit of Publication 🔐 🛛 🖾 🛛 🖉 🖾 🗍

STATE OF IDAHO, COUNTY OF TWIN FALLS

I,  $\bigcirc$  Einstein and  $\bigcirc$ 

And 1 do further certify that said newspaper is a consolidation, effective February 16, 1942, of the Idaho Evening Times, published theretofore daily except Sunday, and the Twin Falls News, published theretofore daily except Monday, both of which newspapers prior to consolidation had been published under said names in said city and county continuously and uninterruptedly during a period of more than twelve consecutive months, and said TIMES-NEWS, since such consolidation, has been published as a daily newspaper except Saturday, until July 31, 1978, at which time said newspaper began daily publication under said name in said city and county continuously and uninterruptedly.

And I further certify that pursuant to Section 60-108 Idaho Code, Thursday of each week has been designated as the day on which legal notice by law or by order of any court of competent jurisdiction within the state of Idaho, to be published weekly, will be published; and that at the head of the editorial column of said combined newspapers, and in each issue thereof. Thursday is announced as the day on which said legal notices will be published.

Subscribed and sworn to before me on this 2, 19_87

Notary Public in and for the County of Twin Falls, State of Idaho, residing at Twin Falls, Idaho

22 1987

SEP

17784

CLASSIFIED ADVERTISING INVOICE

FALM FALLS TIMES ARAS 152 225 37 84 **REAL WE** P. D. BCX 14. 13003 TWIN FALLS 1.5. RETURN POSTAGE GUARANTEED 1087 CLASS BILLING DATE 117/37 177-4 414 8 INDEXING TERM RETURN THIS PORTION WITH YOUR REMITTANCE -7--667 START DATE TELEPHONE NO. ORDER NO. 7-6- 37 715-1-7 17724 LINES/WORDS TIMES RATE NET AMOUNT GROSS AMOUNT THIS SPACE FOR ADDRESS ONLY 7 1. . 7 : 102日に、山口で営み、おららり出来られる oh 9/23/87 mb THE ATE IVE BEET C. A FALLS PAY THIS AMOUNT 38081 A4T 고문 1



September 21, 1987

Idaho Water Resources 2148 4th Ave East Twin Falls ID 83301

Two Times

on the loss of

REGEIVED

SEP 22 1987

Depart----Seuttern Region Office UICEN RIGHT 47-8067

Sept. 3, 1987, 37 lines @ .32- - -\$11.84 Sept. 10, 1987, 37 lines @ .24- - - \$ 8.88

17794

\$20.72

M hereby certify that the above account is domain and ust, that the supplies were actually furnished and/or that the services were neturily rendered as charged, and that Jue have not read a payment therefor." RedNED: The Times-News - Magic Valley Newspapers, Inc.

Muu AY: Sinda NVOICE

of mb 3/87

#### MONTGOMERY, Harvey 47 - 8067

#### STAFF ANALYSIS SUPPLEMENT

Water District _____ Basin # 47 1) 2) tocal Description: (of one P/D) At the above street address miles N/S ____miles E/W____ of _____(City or landmark). Other (describe) Appears to be in Hollister

IDENT. NO. 47-8067

### IDAHO DEPARTMENT OF WATER RESOURCES

WATER RIGHT DATA ENTRY LOG

Initials	Date	Item
MB	8/19/87	Original form entered
		Edit Report Correct
		Date Protested
		Date of Hearing
		Date Approved/Denied (Proof due date, stage and/or status, conditions of approval, water district)
Second and provide the second		Record Verified
		Amendment Approved
		Extension Approved
		Partial Proof
		Proof Complete
		Field Exam Received
		Field Exam Accepted and changes entered
		License Updated
	ē.	Transfer Updated
		Keypunched by State Office
******		

Form No. 202a 3/79

#### State of Idaho

Department of Water Resources

#### APPLICATION FOR PERMIT ANALYSIS SHEET

INITIAL REVIEW BY: T. Blan	APPLICATION NUMBER: 47-8067
CHECK:	
✓ Source.	Field check by:
Point of diversion.	Date:
County.	Comments:
Quantity of water and period of use.	
Description of diverting works.	ater.
Place of use or acres irrigated.	
r Map.	
🕑 Signature.	
Fee.	
□ Yes □/No Field check required □ Yes □/No Critical groundwate	
□ Yes □/No Critical groundwate □ Yes □/No Request dam safety	information. Sent by: Date:
$\square$ Yes $\square$ No* In form to receipt.	
*REQUEST THE FOLLOWING ADDITION/	AL INFORMATION FROM THE APPLICANT:
SEND COPIES TO:	al hahe prove alista
	opies sent by: AB_ Date: Date:
□ Idaho Fish and Game Department. □ Idaho Department of Lands.	
U.S. Bureau of Land Management.	
U.S. Forest Service.	
□ Other	
PROCESSING:	
	Map No. <u>CC-72</u> ne place of use. <u>47-7330</u>
Yes INO Other rights on sam	e place of use. <u>47-7330</u>
Einal date for prote	osts:
□ Yes	f yes, record information on 4th page of application.
FINAL REGIONAL PROCESSING REVIEW	/:
Affidavit of publication received. Dat	te:
Application published correctly. If no	ot, record action taken:
Fee amount, receipt date & number, r	recorded on application.
Publication dates and paper, recorded	on application.
Protests, dates, withdrawal, etc., recon	
□ Yes VI No Measuring device re-	quired.
🖉 Tes 💷 No Access port required	d.
	red by watermaster? If yes, what district?
V 1/14/87 Date of priority rec	ommended.
Unterel conditions of approval Or 001/	er letter. <u>26, 43</u>
Special conditions of approval of cove	
	m. Bill development
	for B/ll development
	for B/ll development
	for B/U development q.w. mgmt. area or critic
	and other it
	and other it
	and other it
allow 3 yrs. 7 not within a gwarea Halgeett ctriet	and other it
	and other it
allow 3 yrs. 7 not within a gwarea Harea H	and other it
allow 3 yrs. 7 not within a gwarea By: AD STATE OFFICE REVIEW: Milling filmit 123. 102 UN	Date: 7/25/87 OAC & 2 conditions on J. OB 46 20 32
allow 3 yrd. 7 not within a gwarea By: STATE OFFICE REVIEW: STATE OFFICE REVIEW:	Date: 7/25/87 09C + 2 conditions on J. 016 46 20 32
allow 3 yrs. 7 not within a gwarea By: _AD STATE OFFICE REVIEW: Milling filmit 123. 105 UN	Date: 7/25/87 stions on J. 09C + 2 conditions on J. 016 46 200 32

		Ð						
	TRACT	SEC	TWP	RGE	gov't lot	rediv. (R)	REACH	
			DAHO STI	REAM CO	DDE IND	EX		
'	···		- •	·		•	· · · ·	
t (Secur) di Provinsi	TRACT	SEC	TWP	RGE	gov't lot	rediv. (R)	REACH	
۵			DAHO STR	EAM CO	DE INDE	EX		
	'-		•			•	• •• ••	
1. 28	TRACT	SEC	ТЖР	RGE	gov't	rediv. (R)	REACH	
			AHO STR					
	·-		•	- • -		•		
Received	and the second second				Viti - Constant			
		SEC	TWP	RGE	govit lot	(R)	REACH	
			AHO STRE					
Red Constant	TRACT	SEC	TWP	RGE	gov't lot	rediv. (R)	REACH	
		 ID	AHO STRE	EAM COL	DE INDE	x		
			•	-·				

ê ...

AUG 22 1988 Twin Jalls Idan RT#1 Department of Water Resources lug-18, 88-2-83301 L. Glea Laxton Chiel, operation Bureau Soth. Reg Aring tood Department of the tell Resources Southern hegten Office Dear Sir; I Would like to be able to say I could get a drill & drillers most an Time; but unable to do so. When I just started calling these anys aut of the yellow page, they there talked like it could be a short while on to say Call backs might be a hetter price & after that meeting whe your elere there? they began talking tike it might be a long time or never. about all s can say to, that let you know aferox 30 days ahead, When I find out. Then Dean get it all to-gether Thanks for Hulding D.S. May could in late fall or spring. 17-8067

R-DEPARTMENT MEMO -FROM Ylen DATE 8-16-88 TO Fill 47-8067 SUBJECT - the applicant called today of advised he is having difficulty in locating a well driller. - He plans to submit a request to extend the drilling permit w/constr to hopefully start in the My spring when drillers SIGNATURE may be available.

.비미 - 3 1988

Department of Water Resources

7-8067

Halfester, Idahos Sunc 2/88

Dept. Water Resources Doise Ida

Mrs glass Saxton Chie of Operations

Deab Sir

In answer to your littley hay 18/55 Thave Paid Permit see fro long ago Thave staked the sport to chill, Thave at least 3 diillers all say their bury Just now, so will burt have to stag atterones Have contacted 2 insurance Companies which seem to be very slow, but gum Blanningongwings Withaug the momen Waiting on it all may be showed take a past auger, kane my picture, to show some drillers, help??? Sind trying, it will come The for Thanke to you. Sincerety Solve in TWH FALLS!



#### State of IC-ho DEPARTMENT OF WATER RESOURCES

1301 North Orchard Street, Statehouse Mail, Boise, Idaho 83720 - (208) 334-7900

May 18, 1988

CECIL D. ANDRUS covenor R. KEITH HIGGINSON director

Harvey Montgomery Rt. 1, Box 4451 Twin Falls, ID 83301

RE: Application for Permit No. 47-8067

Dear Mr. Montgomery:

This letter is a follow-up to my letter of October 27, 1987 to you in connection with the above referenced application.

Before the department can further consider the application, you need to submit a bond in the amount of \$5,000 as required by Section 42-233, <u>Idaho Code</u>, a drilling prospectus prepared by the well driller you have selected and a drilling permit application together with a \$100 drilling permit fee.

During the last session of the legislature, the bond requirement in Section 42-233, <u>Idaho Code</u>, was changed. Instead of having to maintain the bond throughout the life of the low temperature geothermal well (temperature between 85 degrees F. and 212 degrees F.), the bond only has to remain in place for one year after completion of the well or until released in writing by the Director of the department, whichever occurs first.

Please advise the department within 30 days of your plans for development of the proposed project and advise us of the time frame in which you will be submitting the required documents. If the department does not hear from you, the application will be voided from department files.

Feel free to contact the department if you have questions. We have an office in Twin Falls (phone 734-3578) which likely is the most convenient one to contact.

Sincerely, Tajlo GLEN SAXTON

Chief, Operations Bureau

c: Southern Region



### State of Idaho DEPARTMENT OF WATER RESOURCES

STATE OFFICE, 450 W. State Street, Boise, Idaho

CECIL D. ANDRUS Governor

A. TENNETH DUNN Director

47.8067

Mailing address: Statehouse Boise, Idaho 83720 (208) 334-4440

REG E WE

OCT 80 1987

Department of Water Resources Southern Region Office

Harvey Montgomery Rt. 1, Box 4451 Twin Falls, Idaho 83301

October 27, 1987

RE: APPLICATION FOR PERMIT NO. 47-8067

Dear Mr. Montgomery:

The department has completed the advertising and preliminary review of the above referenced application and is ready to issue a permit upon your compliance with newly enacted sections of the <u>Idaho Code</u> which became effective July 1, 1987. The department has also received your letter dated October 15, 1987, in which you request delay in the processing of the application.

Section 42-233, Idaho Code, requires that in order to construct the proposed low temperature geothermal well, (a well having a bottom hole temperature greater than 85 degrees Fahrenheit but less than 212 degrees Fahrenheit), you must file a surety bond or cash bond with the Director of the department in an amount not less than \$5,000 nor more than \$20,000. For your proposed use the bond required will be \$5,000 and must remain in effect until the well is abandoned. Enclosed for your information and reference is a copy of the Code section and bond forms.

In addition to submitting the bond, the driller engaged to construct the well will have to submit a drilling prospectus to the department describing proposed construction, casing and sealing of the well for review and approval prior to actual construction of the well.

Based on your request to delay processing of the application until the spring of 1988, the department will grant a delay under provisions of Rule 4,1,4. of the Water Appropriation rules and regulations. By May 1, 1988, you need to submit the bond, and drilling prospectus to the department in

Page 2

order for the department to further consider your application. Failure to submit the required information will be cause for the department to void the record of the application pursuant to provisions of Section 42-204, Idaho Code.

If you have questions, please feel free to contact this office or our Southern Regional office, phone 734-3578.

Sincerely,

S L. GLEN SAXTON

Chief, Operations Bureau

Enclosures

cc: Southern Region G.W. Prot. Sec.



# State of Idaho DEPARTMENT OF WATER RESOURCES

STATE OFFICE, 450 W. State Street, Boise, Idaho

Governor Governor R. KEITH HIGGINSON CALKENNETH DUNN Director Mailing address: Statehouse Boise, Idaho 83720 (208) 334-4440

REGEIVED

OCT 26 1987

Depression Resources

34 mars Region Office

October 22, 1987

Harvey Montgomery Rt. 1, Box 4451 Twin Falls, Idaho 83301

RE: APPLICATION FOR PERMIT NO. 47-8067

Dear Mr. Montgomery:

The department has completed the advertising and preliminary review of the above referenced application and is ready to issue a permit upon your compliance with newly enacted sections of the <u>Idaho</u> <u>Code</u> which became effective July 1, 1987.

Section 42-233, Idaho Code, requires that in order to construct the proposed low temperature geothermal well, (a well having a bottom hole temperature greater than 85 degrees Fahrenheit but less than 212 degrees Fahrenheit), you must file a surety bond or cash bond with the Director of the department in an amount not less than \$5,000 nor more than \$20,000. For your proposed use the bond required will be \$5,000 and must remain in effect until the well is abandoned. Enclosed for your information and reference is a copy of the Code section and bond forms.

In addition to submitting the bond, the driller engaged to construct the well will have to submit a drilling prospectus to the department describing proposed construction, casing and sealing of the well for review and approval prior to actual construction of the well.

Please submit the bond, and drilling prospectus to the department within sixty (60) days in order for the department to further consider your application. Failure to submit the required information will be cause for the department to void the record of the application pursuant to provisions of Section 42-204, Idaho Code.


If you have questions, please feel free to contact this office or our Southern Regional office, phone 734-3578.

Sincerely,

L. GLEN SAXTON Chief, Operations Bureau

Enclosures

cc: Southern Region & G.W. Prot. Sec.



Hallater, Idaho 1915/81

Department of Water Desources

Water Resources of Thato. Mr. John Bea

Dear Lor :

I am Writting in on Permit "P #7.08067. I had a permit several goars ago; but 3 Was in the Harfeitul; & have had very back Ruch, I have I to y different kinds of Cancer; Daitors don't even know what it all is & this Well is Coming at a bad time for mo. But I dick yet it from & several Blood IN 1971 transfurious prov I believe I have found 2013 things that is Curring this, I have found 2013 things that is Curring this, I have found 2013 things that is Curring this, I have found 2013 things that is Curring this, I have found all seem to be bury of I want to several drillors all seem to be bury of Julant to finish it all. Aleo We go but h in the venter of to leave I active out to get bor I active out to get bor

I can see now I should have slarted a lat somer. What I really want is good warm water in 7 don't get it gill probably Cap dolla This would bring in money to hard hit I dates as we live on 93 Hi way & trying for Hat water post resort like affair. I would certainly thank your We Can make this come out better

yours Truly Harvey Mon Gomary

#### MEMO

To:47-8067 From: John Beal

This proposed well is located 12 miles south of the TFGWMA. The approval should include the condition:

The well drilling permit will be approved when the following items are received and approved.

- A drilling plan shall be submitted to the dept. showing the propsed casing, grouting and other proposed construction features.

- As required by Section 42-233 IC, a \$5000 cash or surety bond shall be submitted by the owner to the Dept

John Beal is holding drilling permit application in his area - kw 10/21/87

INTER-DEPARTMENT MEMO ----- 1

DATE 10/5/87

FROM Leash Street

To Loven Holmes f.A.

SUBJECT Montgomery Application #47-8067

Based on the wide spaced and limited number of wells in the vicinity, Montogomery would have to drill to at Irest 1100' to hit the thermal water. The system that Nat- soo-Pah is in does not appear in these wells. I've looked at the shallower wells in the Hollister area and they all hit cold water. the shallower wells in the Hollister area and they all hit cold water. It's also doubtful if the proposed well would the at the surface. Water I've also doubtful if the proposed well would the at the surface. Water I've also doubtful if the proposed well would the shall be larger than I he still wants to drill, I think that the well shall be larger than the 6" he proposed, perhaps 10" surface -> 8". I've any heid anything else, let me Knni.

•	10	
	Foi 6/1	STATE OF IDAHOIdent. No.47-8067DEPARTMENT OF WATER RESOURCESImage: Constraint of the second sec
	8	To appropriate the public waters of the State of Idebo
		Southern Region Office
	1.	Name of applicant Harvey Montgomery Phone (208) 655-4312
		Post office address Rt. 1 Box 4451, Twin Falls, ID 83301
	2.	Source of water supply <u>ground water</u> which is a tributary of <u>NA</u>
		Location of point of diversion is <u>SE</u> ¼ of <u>NE</u> ¼ of <u></u> ¼ of
		Sec Township Range B.M. Twin Falls County; additional
		points of diversion if any:
	4.	Water will be used for the following purposes:
		Amount $100$ for $domestic purposes from 1/1 to 12/31 (both dates inclusive)$
		Amount $\frac{2.00}{(cfs access fort personnel}$ for <u>Commercial</u> purposes from <u>1/1</u> to <u>12/31</u> (both dates inclusive)
		Amount for purposes from to (both dates inclusive)
		Amount for purposes from to (both dates inclusive)
	5.	Total quantity to be appropriated is (a) $\frac{2.00}{\text{cubic feet per second}}$ and/or (b) $\frac{1}{\text{acre feet per ennum}}$
	6.	Proposed diverting works:
		a. Description of ditches, flumes, pumps, headgates, etc. <u>Atta well and pump</u>
12		
		b. Height of storage dam <u>N/A</u> feet; active reservoir capacity <u>N/A</u> acre-feet; total
		reservoir capacity
		N/A to N/A inclusive.
		c. Proposed well diameter is $4'' - 6''$ inches; proposed depth of well is $800 - 900'$ feet.
		d. Is ground water with a temperature of greater than 90°F being sought? $\underline{-4t^3S}$
2 D	7.	
L D		years ( <i>minimum 1 year</i> ).
0		years (minimum r year).
N.		
X		

× .

Description of proposed uses (if irrigation only, go to item 9):

- a. Hydropower; show total feet of head and proposed capacity in KW. N/A
- b. Stockwatering; list number and kind of livestock.
- (c.)Municipal; show name of municipality. _____/H__
- d. Domestic; show number of households. possibly 3; maybe O

e. Other; describe fully. If not water can be obtained, will be used primarily for commercial not water baths and for pool.

- Description of place of use: 9.
  - a. If water is for irrigation, indicate acreage in each subdivision in the tabulation below.
  - b. If water is used for other purposes, place a symbol of the use (example: D for Domestic) in the corresponding place of use below. See instructions for standard symbols.

			NE ¹ /4				NW1/4				SW1/4					SI		TOTALS	
TWP	RANGE	SEC.	NE ¹ /4	NW1/4	SW1⁄4	SE1/4	NE ¹ ⁄4	NW1/4	SW1/4	SE1/4	NE1/4	NW¼	SW1⁄4	SE¼	NE¼	NW1⁄4	SW1⁄4	SE¼	
25	14 E	28				D C													
											-								
											-								
						-													

Total number of acres to be irrigated _____

10. Describe any other water rights used for the same purposes as described above. None

0

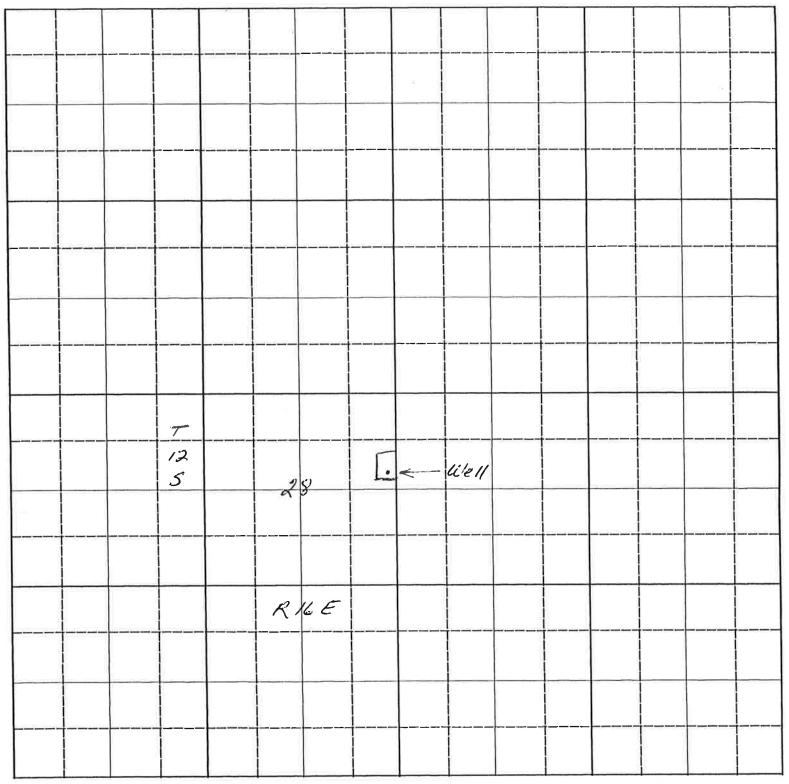
- 11. a. Who owns the property at the point of diversion? Applicant
  - b. Who owns the land to be irrigated or place of use? Applicant
  - c. If the property is owned by a person other than the applicant, describe the arrangement enabling the applicant to make this filing. _____A

12. Remarks: Driller will be Arnold Elsing Well Drilling, Addison Ave. W., Twin Falls, ID. Effluent will be handled in accordance with the Dept. of Environmental quality, or other appropriate governmental body.





13. Map of proposed project: show clearly the proposed point of diversion, place of use, section number, township and range number.



Scale: 2 inches equal 1 mile.

. .

BE IT KNOWN that the undersigned hereby makes application for permit to appropriate the public waters of the State of Idaho as herein set forth.

Applicantil

Proposed Priority 7/14/87		
Received by M. Baldwin Date 7/14/87	_ Time / 2:14 pm Preliminary check	by
Fee \$ 6.5 Preceipted by	. Baldwin # 45081 D	ate87
Publication prepared by <u>M. Beldum</u>	Date 8/18/87 Published in	Times News
Publication approved	Date9/23/87	

#### ACTION OF THE DIRECTOR, DEPARTMENT OF WATER RESOURCES

This is to certify that I have examined Application for Permit to appropriate the public waters of the State of

47-8067 APPROVED _____, and said application is hereby __ Idaho No.

1. Approval of said application is subject to the following limitations and conditions:

a. SUBJECT TO ALL PRIOR WATER RIGHTS.

b. Proof of construction of works and application of water to beneficial use shall be submitted on or before

November 1 _____. 19 _⁹⁰

- c. The rate of diversion, if water is to be used for irrigation under this permit, when combined with all other water rights for the same land shall not exceed 0.02 cubic feet per second for each acre of land.
- d. The water right acquired under this permit if for hydropower purposes shall be junior and subordinate to all rights to the use of water, other than hydropower, within the State of Idaho that are initiated later in time than the priority of this permit and shall not give rise to any right or claim against any future rights to the use of water, other than hydropower, within the State of Idaho initiated later in time than the priority of this permit.
- e. Other:

Prior to the diversion of water under this permit a flow measurement port or other device as specified by the Department shall be installed to provide for the installation of measuring equipment and the determination of the rate of diversion by the Department.

Permit holder shall comply with the drilling permit requirements of Section 42-235, Idaho Code.

Permit holder shall commence the excavation or construction of diverting works within one year of the date this permit is issued and shall proceed diligently until the project is complete.

Consumptive use of water under this permit shall not exceed 2.0 acre feet per day.

Return flow if discharged to a subsurface system must be authorized by a separate injection well permit, and return flow if discharged to a surface water system shall meet Idaho Water Quality Standards.

As required by Section 42-233, <u>Idaho Code</u>, a \$5000 cash or surety l be submitted by the owner to the department. Witness my hand this _____ day of October, 1987. A drilling plan shall be submitted to the department showing the 🕠 🖕 proposed casing, grouting and other proposed construction features.

bond shall be submitted by the owner to the department.

Director