IDAHO DEPARTMENT OF WATER RESOURCES Proof Report

Water Right 35-2922 After Split

Owner Type Name and Address Current Owner SCHREINER FARMS IDAHO LLC 105 E 8TH OLYMPIA, WA 98501 (360) 943-7300

Priority Date: 4/7/1958 Basis: Decreed Status: Active

Source

GROUND WATER

Tributary

Beneficial Use	<u>From</u>	<u>To</u>	Diversion Rate	Volume
IRRIGATION	4/01	10/31	0.010 CFS	
	<u>Total Di</u>	iversion	0.010 CFS	

Source and Point(s) of Diversion **GROUND WATER**

SESWNW

Sec. 15, Twp 05N, Rge 38E, MADISON County

Place Of Use **IRRIGATION** within MADISON County

NE						N	w			S	w		SE						
Twp	Rng	Sec	NE	NW	SW	SE	NE	NW	SW	SE	NE	NW	SW	SE	NE	NW	SW	SE	Totals
05N	38E	10									0.5					1.5			2 0

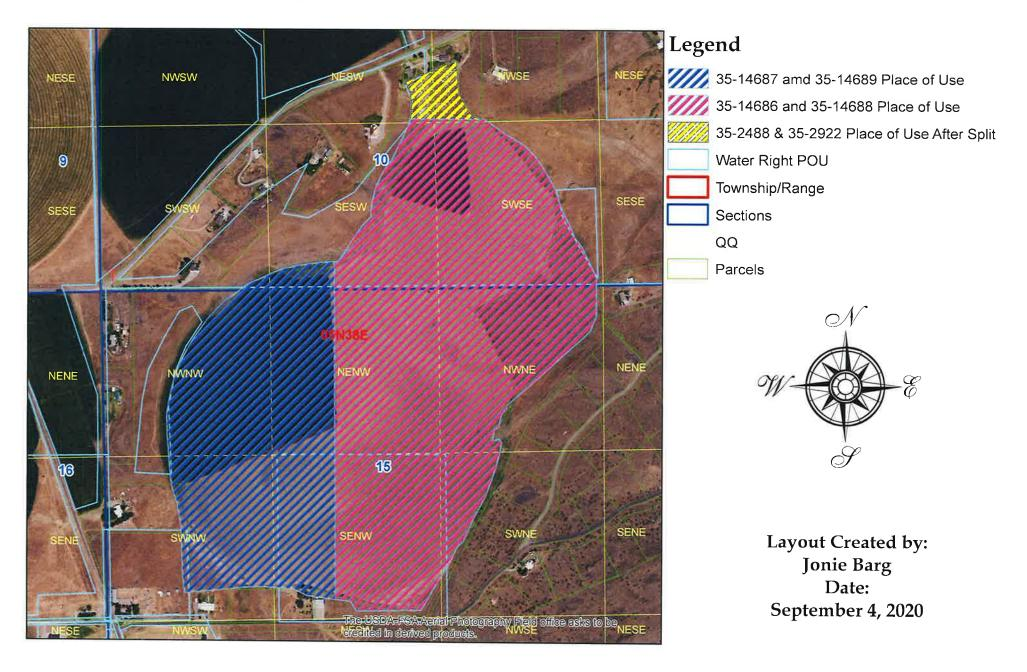
POU Total Acres: 2.0

Conditions of Approval:

1.	C18	THIS PARTIAL DECREE IS SUBJECT TO SUCH GENERAL PROVISIONS
		NECESSARY FOR THE DEFINITION OF THE RIGHTS OR FOR THE EFFICIENT
		ADMINISTRATION OF THE WATER RIGHTS AS MAY BE ULTIMATELY
		DETERMINED BY THE COURT AT A POINT IN TIME NO LATER THAN THE ENTRY
		OF A FINAL UNIFIED DECREE. SECTION 42-1412(6), IDAHO CODE.
2.		USE OF THIS RIGHT WITH RIGHT NO. 35-02488 IS LIMITED TO A TOTAL
		COMBINED DIVERSION RATE OF 0.03 CFS AND IS LIMITED TO A TOTAL
		COMBINED ANNUAL DIVERSION VOLUME OF 8 AF.
3.		USE OF THIS RIGHT WITH RIGHT NO. 35-02488 IS LIMITED TO THE IRRIGATION
		OF A COMBINED TOTAL OF 2 ACRES IN A SINGLE IRRIGATION SEASON.
4.		RIGHT NO. 35-02488, 35-14686, 35-14687, 35-14688 and 35-14689 IS ALSO
		DIVERTED THROUGH POINT OF DIVERSION DESCRIBED ABOVE.
Commen	its:	
	barg	9/4/2020 Ownership Change
Water riç	ght 35-	2922 was split into 35-2922, 35-14688 and 35-14689.

9/4/2020

Idaho Department of Water Resources



IDAHO DEPARTMENT OF WATER RESOURCES

9/4/2020

Proof Report

Water Right 35-2922 Before Split

<u>Owner Type</u> Current Owner	Name and Address SCHREINER FARMS IDAHO LLC 105 E 8TH OLYMPIA, WA 98501 (360) 943-7300									
Priority Date: 4/7 Basis: Decreed Status: Active	/1958									
<u>Source</u> GROUND WATER	र	<u>Trib</u>	<u>utary</u>							
Beneficial Use		<u>From</u> <u>To</u>	Diversion Ra	ite	Volume					
IRRIGATION		4/01 10/31	1.180 CI	FS						
		Total Diversion	1.180 Cl	FS						
Source and Poin	t(s) of Diversion									
GROUND WATER	R	SESWNW	Sec. 15, Twp 05N	I, Rge 38E,	MADISON County					
Place Of Use										
IRRIGATION with	nin MADISON Coun	ty								
	NE	NW	SW	SE						

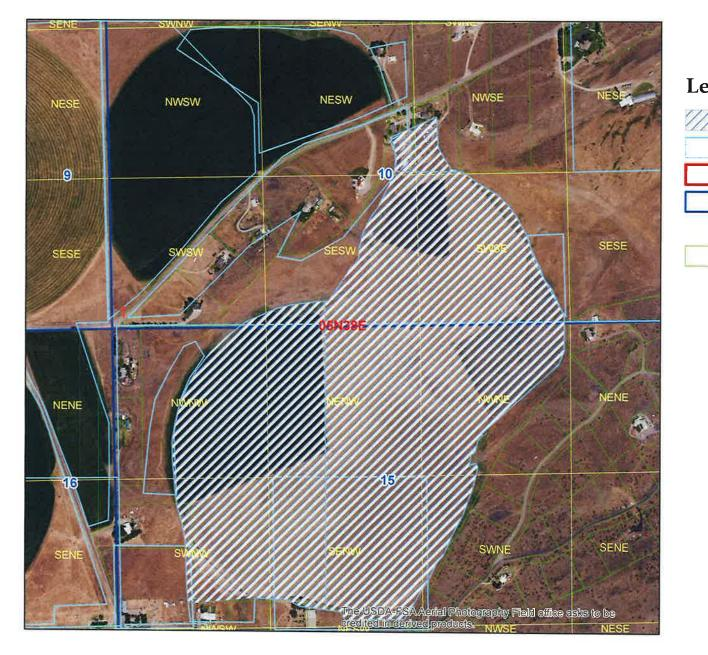
				N	E		NW				SW								
Twp	Rng	Sec	NE	NW	SW	SE	NE	NW	SW	SE	NE	NW	SW	SE	NE	NW	SW	SE	Totals
05N	38E	10									0.5			14.0		1.5	27.0		43.0
05N	38E	15		26.0	8.0		40.0	16_0	20_0	38.0									148.0

POU Total Acres: 191.0

Conditions of Approval:

1.	C18	THIS PARTIAL DECREE IS SUBJECT TO SUCH GENERAL PROVISIONS
		NECESSARY FOR THE DEFINITION OF THE RIGHTS OR FOR THE EFFICIENT
		ADMINISTRATION OF THE WATER RIGHTS AS MAY BE ULTIMATELY
		DETERMINED BY THE COURT AT A POINT IN TIME NO LATER THAN THE ENTRY
		OF A FINAL UNIFIED DECREE. SECTION 42-1412(6), IDAHO CODE.
2,		USE OF THIS RIGHT WITH RIGHT NO. 35-02488 IS LIMITED TO A TOTAL
		COMBINED DIVERSION RATE OF 3.14 CFS AND IS LIMITED TO A TOTAL
		COMBINED ANNUAL DIVERSION VOLUME OF 764 AF.
3.		USE OF THIS RIGHT WITH RIGHT NO. 35-02488 IS LIMITED TO THE IRRIGATION
		OF A COMBINED TOTAL OF 191 ACRES IN A SINGLE IRRIGATION SEASON.
4.		RIGHT NO. 35-02488 IS ALSO DIVERTED THROUGH POINT OF DIVERSION
		DESCRIBED ABOVE.


Idaho Department of Water Resources



Legend 35-2488 and 35-2922 Before Split Water Right POU Township/Range

Sections

QQ Parcels



Layout Created by: Jonie Barg Date: September 4, 2020