Permit to Appropriate Water

No. 97-7577

Priority: August 04, 2020 Maximum Diversion Rate: 0.14 CFS

This is to certify that

ANDREW FONTAINE 2118 S MEADOWVIEW RD GREENACRES WA 99016-8829

AND / OR

ANGELA FONTAINE 2118 S MEADOWVIEW RD GREENACRES WA 99016-8829

AND / OR

ERIC WODELMAN 19303 E INDIANA AVE SPOKANE VLY WA 99016-8574

AND / OR

NICOL WODELMAN 19303 E INDIANA AVE SPOKANE VLY WA 99016-8574

AND / OR

JASEN N HARADA 25963 SE 39TH PL ISSAQUAH WA 98029-7768

AND / OR

SHANNON N HARADA 25963 SE 39TH PL ISSAQUAH WA 98029-7768

have applied for a permit to appropriate water from:

Source: GROUND WATER

and a permit is APPROVED for development of water as follows:

Beneficial Use Period of Use Rate of Diversion

IRRIGATION 04/01 to 10/31 0.06 CFS DOMESTIC 01/01 to 12/31 0.08 CFS

Location of Point(s) of Diversion

GROUND WATER SW¼, NW¼, Sec. 15, Twp 59N, Rge 04W, B.M., BONNER County

Place of Use: IRRIGATION

Twp	Rng	Sec	NE				NW				SW				SE					Totals
			NE	NW	SW	SE	NE	NW	SW	SE	NE	NW	SW	SE	NE	NW	SW	SE	No QQ	
59N	04W	15							2.0						5.5					2.0

Total Acres: 2.0

Place of Use: DOMESTIC

	4000.	000.	DOIN			_								-					
Twp Rnd			NE				NW				SW				SE				Totals
Twp Rng	Sec	NE	NW	SW	SE	NE	NW	SW	SE	NE	NW	SW	SE	NE	NW	SW	SE	No QQ	
59N 04W	/ 15							Х											

Conditions of Approval

- 1. Proof of application of water to beneficial use shall be submitted on or before **September 01, 2025**.
- 2. Subject to all prior water rights.
- 3. This right does not grant any right-of-way or easement across the land of another.
- 4. Right holder shall comply with the drilling permit requirements of Idaho Code § 42-235 and applicable Well Construction Rules of the Department.
- 5. Domestic use is for 3 homes. Irrigation of lawn, garden and landscaping associated with the homes is authorized under the irrigation component of this right.
- 6. This right when combined with all other rights shall provide no more than 0.03 Cubic Feet per Second (CFS) per acre nor more than 3.0 Acre Feet (AF) per acre annually at the field headgate for irrigation of the place of use.

Permit to Appropriate Water

No. 97-7577

7. Place of use is located within Lot 6, Lot 7, and Lot 8 Merle's Estates subdivision.

This permit is issued pursuant to the provisions of Idaho Code § 42-204.

Signed this 14th day of September , 20 20.

ADAM FREDERICK

Water Rights Supervisor

Attachment to Permit to Appropriate Water 97-7577

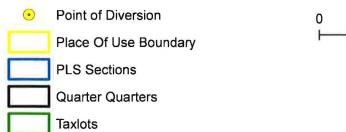
This map depicts the IRRIGATION place of use boundary for this water right at the time of this approval and is attached to the approval document solely for illustrative purposes.

04W



0.035

0.07



0.14 Miles

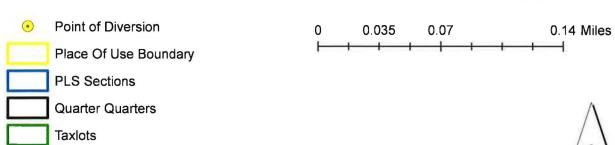
Tax parcel information provided by Bonner County.

Attachment to Permit to Appropriate Water

This map depicts the DOMESTIC place of use boundary for this water right at the time of this approval and is attached to the approval document solely for illustrative purposes.

04W





Tax parcel information provided by Bonner County.





State of Idaho DEPARTMENT OF WATER RESOURCES

Northern Region • 7600 N MINERAL DR STE 100 • COEUR D ALENE, ID 83815-7763 Phone: (208)762-2800 • Fax: (208)769-2819 • Website: www.idwr.idaho.gov

Gary Spackman

Director

September 14, 2020

SHANNON N HARADA JASEN N HARADA 25963 SE 39TH PL ISSAQUAH WA 98029-7768

ANDREW FONTAINE
ANGELA FONTAINE
2118 S MEADOWVIEW RD
GREENACRES WA 99016-8829

ERIC WODELMAN NICOL WODELMAN 19303 E INDIANA AVE SPOKANE VLY WA 99016-8574

RE: Permit No. 97-7577

Permit Approval Notice

Dear Permit Holders:

The Department of Water Resources ("Department") has issued the enclosed permit authorizing you to establish a new water right. Please be sure to thoroughly review all the conditions of approval listed on your permit. The conditions include requirements that you must accomplish, such as timely submittal of proof of beneficial use or installation of a measuring device, as well as information about how your water use may be administered, such as regulation by a watermaster in a water district. Failure to comply with the conditions of approval may result in your permit lapsing or being canceled.

The permit is a PRELIMINARY ORDER issued pursuant to Rule 730 of the Department's Rules of Procedure (IDAPA 37.01.01.730). It can and will become a final order without further action by the Department unless a party petitions for reconsideration, files exceptions, or requests a hearing as described in the enclosed information sheet.

The final step in the water right process is issuance of a water right license. To receive a water right license, you must first commence the excavation or construction of your diverting works within one year of the date the permit was issued, and you must

proceed diligently until the project is complete. In addition, you must divert and use water to the full extent intended and submit a *Statement of Completion for Submitting Proof of Beneficial Use* by the date shown in condition no. 1 of your permit. The Department will send you a *Proof Due Notice* approximately 60 days prior to the date listed in condition no. 1 of your permit.

You may also require approvals from other Department programs, such as Ground Water Protection, Safety of Dams, or Stream Channel Protection, to accomplish your proposed development. Please call or visit any Department office or see the Department's website at idwr.idaho.gov for more information about these programs.

Also, please note that permit holders are required to report any change of ownership and/or mailing address to the Department within 120 days of the change. Failure to report these changes could result in a \$100 late filing fee. Forms to assign ownership or update your address are available from any office of the Department or on the Department's website.

If you have any questions concerning the enclosed information, please contact the Northern Region Office at (208) 762-2800.

Sincerely,

Adam Frederick

Water Rights Supervisor

adam Frederick

Enclosure(s)

CERTIFICATE OF SERVICE

I hereby certify that on September 14, 2020, I served a true and correct copy of Permit to Appropriate Water No. 97-7577 by U.S. Mail, postage prepaid, to the following:

SHANNON N HARADA (Current Owner) 25963 SE 39TH PL ISSAQUAH WA 98029-7768

JASEN N HARADA (Current Owner) 25963 SE 39TH PL ISSAQUAH WA 98029-7768

ANDREW FONTAINE (Current Owner) 2118 S MEADOWVIEW RD GREENACRES WA 99016-8829

ANGELA FONTAINE (Current Owner) 2118 S MEADOWVIEW RD GREENACRES WA 99016-8829

ERIC WODELMAN (Current Owner) 19303 E INDIANA AVE SPOKANE VLY WA 99016-8574

NICOL WODELMAN (Current Owner) 19303 E INDIANA AVE SPOKANE VLY WA 99016-8574

Tammy Alleman

Administrative Assistant 1

EXPLANATORY INFORMATION TO ACCOMPANY A PRELIMINARY ORDER

(To be used in connection with actions when a hearing was **not** held)

(Required by Rule of Procedure 730.02)

The accompanying order or approved document is a "Preliminary Order" issued by the department pursuant to section 67-5243, Idaho Code. <u>It can and will become a final order without further action of the Department of Water Resources ("department") unless a party petitions for reconsideration, files an exception and brief, or requests a hearing as further described below:</u>

PETITION FOR RECONSIDERATION

Any party may file a petition for reconsideration of a preliminary order with the department within fourteen (14) days of the service date of this order. Note: the petition must be <u>received</u> by the department within this fourteen (14) day period. The department will act on a petition for reconsideration within twenty-one (21) days of its receipt, or the petition will be considered denied by operation of law. See Section 67-5243(3) Idaho Code.

EXCEPTIONS AND BRIEFS

Within fourteen (14) days after: (a) the service date of a preliminary order, (b) the service date of a denial of a petition for reconsideration from this preliminary order, or (c) the failure within twenty-one (21) days to grant or deny a petition for reconsideration from this preliminary order, any party may in writing support or take exceptions to any part of a preliminary order and may file briefs in support of the party's position on any issue in the proceeding with the Director. Otherwise, this preliminary order will become a final order of the agency.

REQUEST FOR HEARING

Unless a right to a hearing before the Department or the Water Resource Board is otherwise provided by statute, any person aggrieved by any final decision, determination, order or action of the Director of the Department and who has not previously been afforded an opportunity for a hearing on the matter may request a hearing pursuant to section 42-1701A(3), Idaho Code. A written petition contesting the action of the Director and requesting a hearing shall be filed within fifteen (15) days after receipt of the denial or conditional approval.

ORAL ARGUMENT

If the Director grants a petition to review the preliminary order, the Director shall allow all parties an opportunity to file briefs in support of or taking exceptions to the preliminary order and may schedule oral argument in the matter before issuing a final order. If oral arguments are to be heard, the Director will within a reasonable time period notify each party of the place, date and hour for the argument of the case. Unless the Director orders otherwise, all oral arguments will be heard in Boise, Idaho.

CERTIFICATE OF SERVICE

All exceptions, briefs, requests for oral argument and any other matters filed with the Director in connection with the preliminary order shall be served on all other parties to the proceedings in accordance with IDAPA Rules 37.01.01302 and 37.01.01303 (Rules of Procedure 302 and 303).

FINAL ORDER

The Director will issue a final order within fifty-six (56) days of receipt of the written briefs, oral argument or response to briefs, whichever is later, unless waived by the parties or for good cause shown. The Director may remand the matter for further evidentiary hearings if further factual development of the record is necessary before issuing a final order. The department will serve a copy of the final order on all parties of record.

Section 67-5246(5), Idaho Code, provides as follows:

Unless a different date is stated in a final order, the order is effective fourteen (14) days after its service date if a party has not filed a petition for reconsideration. If a party has filed a petition for reconsideration with the agency head, the final order becomes effective when:

- (a) The petition for reconsideration is disposed of; or
- (b) The petition is deemed denied because the agency head did not dispose of the petition within twenty-one (21) days.

APPEAL OF FINAL ORDER TO DISTRICT COURT

Pursuant to sections 67-5270 and 67-5272, Idaho Code, if this preliminary order becomes final, any party aggrieved by the final order or orders previously issued in this case may appeal the final order and all previously issued orders in this case to district court by filing a petition in the district court of the county in which:

- i. A hearing was held,
- ii. The final agency action was taken,
- iii. The party seeking review of the order resides, or
- iv. The real property or personal property that was the subject of the agency action is located.

The appeal must be filed within twenty-eight (28) days of this preliminary order becoming final. See section 67-5273, Idaho Code. The filing of an appeal to district court does not itself stay the effectiveness or enforcement of the order under appeal.

AFFIDAVIT OF PUBLICATION

)

CTATE OF IDAHO

) ss.	
County of Bonner)	
Darielle Rulmshottel, being first duly sworn on oath, deposes and states:	
1. I am a citizen of the United States of America, over the age of 18 years, a resident of Bonner County, Idaho, and am not a party to the proceedings referred to in the attached My business address is P.O. Box 159, Sandpoint, Idaho.	
2. I am the ODOKKeeper of the Bonner County Daily Bee, a newspaper of general publication in Bonner County, Idaho;	
3. Said newspaper has been continuously and uninterruptedly published in Bonner County, Idaho during a period of 12 months prior to the first publication of said Notice, and thereafter.	
4. The attached Notice was published in the regular and entire issue of the Bonner County Daily Bee for a period of a consecutive weeks, commencing on the 19 day of August, 200, and ending on the 26 day of Abrgust, 200.	
Baniel Le Ruhms hotte O	

State of Idaho, county of Bonner ss.

On this <u>26</u> day of <u>Hugust</u>, in the year of <u>Moo</u>, before me, Katrina George, Notary Public, personally

identified to me to be the person whose name is subscribed

to the within instrument, and acknowledged to me that he (or

Danielle Kulmshottel known

PUBLIC NOTICE

The following application(s) have been filed to appropriate the public waters of the State of Idaho: 96-9817 DELLAGO, LLC 1327 W SUPERIOR ST STE SANDPOINT, ID 83864-2742 Point of Diversion L1(NENE) S20 T56N R03W **BONNER County** Source PEND OREILLE RIV-Tributary COLUMBIA RIVER Use: DOMESTIC 04/01 to 10/31 Total Diversion: 0.04 CFS Date Filed: 08-03-2020 Place Of Use: DOMESTIC T56N R03W S20 L1(NENE)

96-9818
HEMKEN TRUST
4419 S PINEGROVE LN
SPOKANE, WA 99223-5059
Point of Diversion L1(SWSW)
S36 T56N R04W
BONNER County
Source PEND OREILLE RIVER
Tributary COLUMBIA RIVER
Use: DOMESTIC
04/01 to 10/31
Total Diversion: 0.04 CFS
Date Filed: 08-07-2020
Place Of Use: DOMESTIC
T56N R04W S36
L1(SWSW)

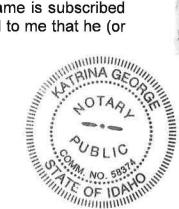
97-7577 JASEN N HARADA SHANNON N HARADA 25963 SE 39TH PL ISSAQUAH, WA 98029-7768 ANDREW FONTAINE ANGELA FONTAINE 2118 S MEADOWVIEW RD GREENACRES, 99016-8829 ERIC WODELMAN NICOL WODELMAN 19303 E INDIANA AVE SPOKANE VLY, WA 99016-8574 Point of Diversion SWNW S15 T59N R04W BONNER County Source GROUND WATER Use: DOMESTIC 01/01 to 12/31 0.08 CFS Use: IRRIGATION 04/01 to 10/31 0.06 CFS Total Diversion: 0.14 CFS Date Filed: 08-04-2020 Place Of Use: DOMESTIC, IRRIGATION T59N R04W S15 SWNW

Notary Public

Residing at: Kootenai County

they) executed the same.

My Commission Expires 8/29/23



AUG 3 1 2020

IDWR/NORTH

97-7579
LOEL FENWICK
100 WATERBIRD LNDG
COOLIN, ID 83821-9796
Point of Diversion NESE
S27 T60N RO4W
BONNER County
Source GROUND WATER
Point of Diversion L4(SENE)
S27 T60N RO4W
BONNER County
Source GROUND WATER
Point of Diversion NESE
S27 T60N RO4W
BONNER County
Source GROUND WATER
VIEW OF TOWN TO STORAGE
O1/01 to 10/31 0.13 CFS
USE: DIVERSION TO STORAGE
O1/01 to 10/31 0.13 CFS
USE: DOMESTIC STORAGE
O1/01 to 12/31 2.4 AF
USE: DOMESTIC FROM
STORAGE
O1/01 to 12/31 2 AF
USE: DOMESTIC
O1/01 to 12/31 0.09 CFS
USE: IRRIGATION FROM
STORAGE
O1/01 to 12/31 14 AF
USE: IRRIGATION STORAGE
O1/01 to 12/31 14 AF
Total Diversion: 0.13 CFS,
16.4 AF
Date Filed: 08-03-2020
Place Of Use: DOMESTIC
T60N R04W S27
L1(NWNE),L4(SENE)
Place Of Use: IRRIGATION
T60N R04W S27
NWNE,SWNE,SENE
Total Acres: 7

Permits will be subject to all prior water rights. For additional Information concerning the property location, contact the Northern office at (208)762-2800; or for a full description of the right(s), please see https://idwr.idaho.gov/apps/ExtSearch/WRApplicationResults/. Protests may be submitted based on the criteria of Idaho Code § 42-203A. Any protest against the approval of this application must be filed with the Director, Dept. of Water Resources, Northern Region, 7600 N MINERAL DR STE 100, COEUR D ALENE ID 83815-7763 together with a protest fee of \$25.00 for each application on or before 9/8/2020. The protestant must also send a copy of the protest to the applicant. GARY SPACKMAN, Director SNP LEGAL 7975 AD#401646 AUGUST 19, 26, 2020