WATER SUPPLY BANK LEASE CONTRACT No. 1236

This Lease Contract ("Lease") is between the Idaho Water Resource Board ("Board"), and

LESSOR: ATN HOLDINGS LLC

PO BOX 1201

BOISE, ID 83701

RECEIVED

SUPPORT DATA SEP 1 1 2020

IN FILE #2-2186

- 1. The Board is authorized under chapter 17, title 42, Idaho Code to operate a water supply bank and to contract with lessors to act as an intermediary in facilitating the rental of water.
- 2. The Lessor has filed a completed application to lease water rights described below into the Water Supply Bank on forms supplied by the Idaho Department of Water Resources and received by the Department on August 11, 2020.
- 3. The Director of the Idaho Department of Water Resources has reviewed the application for compliance with the Water Supply Bank rules and has approved the Lease subject to conditions listed below.

NOW, THEREFORE, in consideration of the mutual covenants and contracts herein contained, and other good and valuable consideration, the receipt of which is hereby acknowledged, the parties hereto agree as follows:

1. WATER RIGHTS: The Lessor shall lease and the Board shall accept into the Bank the Applicant's water rights described as follows:

Summary of Water Rights or Portions Leased to the Bank

Water Right No.	Priority Date	Source	Diversion Rate (CFS)	Diversion Volume (AF)	Acres (AC)
2-2186	1/9/1963	SNAKE RIVER, tributary to COLUMBIA RIVER	1.50	375.0	75.0
2-10477	2/20/1963	SNAKE RIVER, tributary to COLUMBIA RIVER	2.92	730.0	146.0
2-10035	5/6/1963	SNAKE RIVER, tributary to COLUMBIA RIVER	3.32	830.0	166.0
2-10034	5/6/1963	SNAKE RIVER, tributary to COLUMBIA RIVER	0.64	160.0	32.0
Combined L	ease Totals		8.38	2,095.0	419.0

2. COMPENSATION: The Lessor shall accept and the Board shall pay compensation determined by the amount of water rented under the following rental rate during such times as the water is rented from the Bank over the term of this Lease.

Minimum Payment Acceptable: Current Rental Rate

3. TERM OF LEASE: The term of this lease shall be January 1, 2020 to December 31, 2020. This Lease shall bind the parties and take effect when both parties have signed it.

WATER SUPPLY BANK LEASE CONTRACT No. 1236

- 4. WATER SUPPLY BANK CONDITIONS OF ACCEPTANCE: The Lessor shall abide by all terms and conditions contained in the Water Supply Bank Conditions of Acceptance, attached hereto as "Attachment A" and incorporated herein by this reference.
- 5. CHANGE OF WATER RIGHT: This lease specifies water right elements including but not limited to: diversion rates; diversion volumes; number of acres authorized to be irrigated; places of use; points of diversion; beneficial uses; and seasons of use. During the term of this lease, if a water right is administratively changed due to a water right split and renumbering, this lease may be reduced by an equal amount to reflect the water right elements as legally defined under the water right. If a lease contract cannot be reduced sufficient to reflect the legal definition of a water right as amended through a water right split and/or water right transfer, the Board may release the water right from the Water Supply Bank.
- 6. ASSIGNMENT OF CONTRACT: This lease is between the Board and the Lessor, who is the recognized owner or designated representative of the recognized owners of water rights described herein. Should ownership of any part of a water right herein described change during the term of this lease, either through a water right split, a water right transfer, sale of property to which the water right is appurtenant, or through any other recognized water right reassignment, the lease benefits and obligations to the conditions of acceptance for any such water rights will be assigned to the new owners.
- 7. **DUPLICATE ORIGINAL**: This Lease is executed in duplicate. Each of the documents with an original signature of each party shall be an original.

WATER SUPPLY BANK LEASE CONTRACT No. 1236

IN WITNESS WHEREOF, the parties have executed this Contract on the date following their respective signatures.

LESSOR:	ATN HOLDINGS LLC		
	PO BOX 1201		
2	BOISE, ID 83701		
By No	ero nom		
Title	mager		
Date <u>9-8</u>	-20		
IDAHO WATE 322 East Front P.O. Box 8372 Boise, ID 8372	0		1-1-
By	Atting Administrator	Date	09/15/20
Idaho Water R	Acting Administrator esource Board		
Lease approve	ed by IDWR	Date	09/15/20

WATER SUPPLY BANK LEASE CONTRACT No. 1236

ATTACHMENT A WATER SUPPLY BANK CONDITIONS OF ACCEPTANCE

The water rights or portions thereof leased to the bank are described as follows:

Source and Location of Point(s) of Diversion for Water Right No(s): 2-2186, 2-10035, 2-10477, 2-

SNAKE RIVER

L 4(NWNWSW)

Sec. 34

Twp 05S

Rge 09E ELMORE County

		Seas	on of	Use	Diversion	Volume	
Water Right	Beneficial Use	From	From		Rate (CFS)	(AF)	
2-2186	IRRIGATION	03/15	to	11/15	1.50 cfs	375.0 AF	
2-10035	IRRIGATION	03/15	to	11/15	3.32 cfs	830.0 AF	
2-10477	IRRIGATION	03/15	to	11/15	2.92 cfs	730.0 AF	
2-10034	IRRIGATION	03/15	to	11/15	0.64 cfs	160.0 AF	
				Totals:	8.38 cfs	2,095.0 AF	

PLACES OF USE TO BE IDLED UNDER THIS LEASE: IRRIGATION

Twp	Rng	Sec		N	E			N/	Ν			S	N			SI	Ē		Totals
TWP	Kilg	Sec	NE	NW	SW	SE	NE	NW	SW	SE	NE	NW	SW	SE	NE	NW	SW	SE	lotais
06S	09E	3		2.0 L2	5.0		2.0 L3	2.0 L4	3.0	2.0									16.0
06\$	09E	4	2.0 L 1	8.0 L2	8.0	8.0	8.0 L3		8.0	8.0					8.0	8.0	8.0	8.0	82.0
06S	09E	8									8.0	8.0	8.0	8.0	11.0	16.0	8.0	8.0	75.0
06S	09E	9	8.0	8.0	8.0	8.0					8.0	6.0	8.0	8.0					62.0
06S	09E	10	8.0	8.0	8.0	3.0	8.0	8.0	8.0	8.0				15.0			1.0	12.0	87.0
06S	09E	11					8.0	1.0		8.0	6.0			8.0					31.0
06S	09E	14					10.0	8.0											18.0
06S	09E	15	8.0			8.0					8.0	8.0	8.0	8.0					48.0

Total Acres: 419.0

ADDITIONAL CONDITIONS OF ACCEPTANCE


- 1. The water rights referenced above will be rented from the bank at the current rental rate.
- 2. There is no rental payment to the lessor of the water right if the right or a part thereof is not rented from the bank.
- 3. While a right is in the bank, the lessor may not use the right without approval of the Department even if the right is not rented from the bank. Any violation of the terms of this lease may result in enforcement procedures pursuant to Idaho Code § 42-351 for illegal diversion and use of water and may include civil penalties pursuant to Idaho Code § 42-1701B.

WATER SUPPLY BANK LEASE CONTRACT No. 1236


- 4. A right accepted into the bank stays in the bank until the Board releases it, or the lease term expires. A right may be released from the bank upon request, provided the Board approves the release. Unless approved by the Department, leased rights may not be immediately available for release.
- 5. While a water right is in the bank, forfeiture provisions are stayed pursuant to Idaho Code § 42-223(5).
- 6. Rental of water under this right is subject to the limitations and conditions of approval of the water right.
- 7. Failure of the right holder to comply with the conditions of acceptance is cause for the Director to rescind acceptance of the lease.
- 8. Acceptance of a right into the bank does not, in itself, confirm the validity of the right or any elements of the water right, or improve the status of the right including the notion of resumption of use. It does not preclude the opportunity for review of the validity of this water right in any other Department application process.
- 9. In accordance with Idaho Code § 42-248 and § 42-1409(6), all owners of water rights are required to notify the Department of any changes in mailing address or change in ownership of all or part of a water right. Notice must be provided within 120 days of the change.
- 10. If a water right leased into the Water Supply Bank is sold or conveyed during the lease term, and if the leased right was rented, the rental proceeds will be disbursed in the following manner regardless of any arrangements between the buyer(s) and seller(s) to the contrary:
 - a. Rental payments will go to the lessor(s) of record at the beginning of the rental season, even if the Department processes a Notice of Change in Water Right Ownership during the rental season.
 - b. New lessor(s) of record will receive payment for any subsequent rental seasons.
- 11. The water right(s) is leased to the bank subject to all prior water rights and shall be administered in accordance with Idaho law and applicable rules of the Department of Water Resources.
- 12. Place of use is within the area served by Sailor Creek Project.
- 13. This partial decree is subject to such general provisions necessary for the definition of the rights or for the efficient administration of the water rights as may be ultimately determined by the Court at a point in time no later than the entry of a final unified decree. Section 42-1412(6), Idaho Code.
- 14. Rights 2-2186, 2-2371, 2-10032, 2-10034, 2-10035 and 2-10477 are also diverted through the point of diversion described above.
- 15. Use of water under this right may be regulated by a watermaster with responsibility for the distribution of water among appropriators within a water district. At the time of this approval, this water right is within State Water District No. 2.

2-2186 Effective until December 31, 2020





2-10034 Effective until December 31, 2020






2-10035 Effective until December 31, 2020

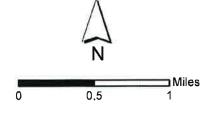




2-10477 Effective until December 31, 2020

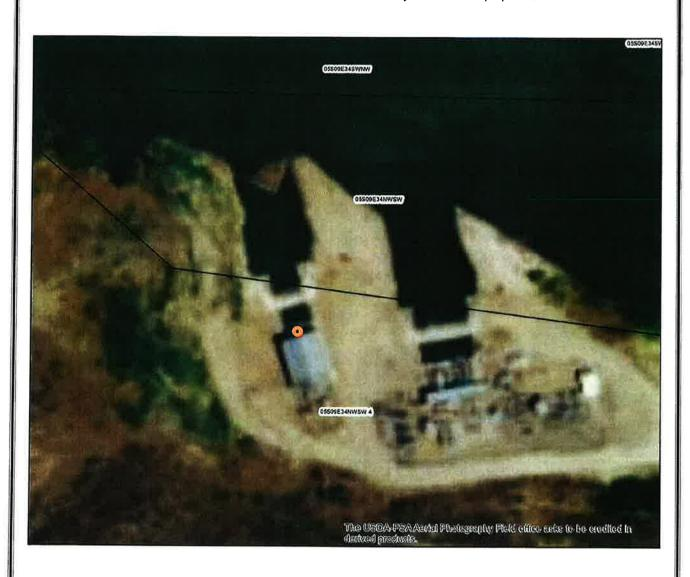






2-2186, 2-10034, 2-10035, 2-10477 Effective until December 31, 2020

This map depicts the**point of diversion** pursuant to the lease contract and is attached to the contract solely for illustrative purposes.



Approved Lease Point of DiversionTownship/Range		\bigwedge_{N}	
Sections			Feet
	0	100	200

Form 42-1761-1 10/15

STATE OF IDAHO WATER RESOURCE BOARD

AUG 11 2020 DEPARTMENT OF WATER RESOLUTION

APPLICATION TO SELL OR LEASE A WATER RIGHT TO THE WATER SUPPLY BANK

Designated Applicant		ATN	Holdings LLC	Water Right No.	2-10035			
D1019111111	pircuit	(Select	one owner - see item 1A on the application	n)	(One water right per application)			
Is this applicat	ion beir	ıg subr	nitted with a rental application a	s a lease/rental package?	Yes 🗌	No 🗸		
necessary docu	mentatio	on has	been provided. This checklist is do not meet the minimum requi	imum requirement checklist below. Use part of the lease application and must rements will not be processed and ma	st be incl	uded with the lease		
		All ite		REMENT CHECKLIST Attached (Yes) or Not Applicable	(N/A)			
		Yes						
		/	Completed Application to Sell or	Lease a Water Right to the Water Supp	ly Bank.			
		✓	application and the water rights he rate or volume, the total fee for a must be used to irrigate the same	00 per water right. If you are subminave an overlapping, common place of all water rights is \$500.00. For places of a lands in order to qualify for the joint is that share a common permissible place of use.	use, or a coof use, mu	common diversion ltiple water rights . Individual filing		
		✓	Confirmation this form has been	printed single sided , per requirement of	the Water	r Supply Bank.		
Attachment	N/A	Yes						
1A		7	Signatures and contact informati application.	on for all owners of the water right t	o be lease	ed or sold on this		
1B	\checkmark		An Internal Revenue Service (IRS	S) Form W-9 for the Designated Application	ant.			
1C	V		Notice of Change in Water Right	Ownership form (accessible from www	.idwr.idah	o.gov).		
1D			represent the Designated Applica	rized representative and documentary part on this application. If the Designational production or association, include documentary of the entity.	ted Applic	cant is a business,		
2		V	Description of a water right portion	on offered to the Water Supply Bank.				
3	A map that clearly outlines the specific location where irrigated acres will be dried up, or where a beneficial use of water will be suspended. You have the option of printing a map using the map tool on IDWR's website at: www.idwr.idaho.gov .							
4A	V		Written consent from irrigation d	istrict or water delivery company.				
4G		√	Evidence demonstrating the water Code.	r right has not been forfeited pursuant	to Section	42-222(2), Idaho		
Department Us	e Only							
Fee Amount \$	5a	8.5%(8)	Received By: Ku	Date Received: 8-11-2020 Rece	ipt# C	109130		
W-9 received?	Yes 🗌	No [(Route W-9 to Fiscal)	Name on W-9:				



APPLICATION TO SELL OR LEASE A WATER RIGHT

(Continued)

1. CONTACT INFORMATION

A.	This application must be completed by a Designated Application the Water Supply Bank. If there are additional current ov to represent them on this application by completing and sign	vners, tho	ose individu	als must authorize the D	esignated Ap			
	Designated Applicant ATN Holdings LLC							
	Mailing Address 575 W Bannock St, Boise, ID 83702							
	Street	City		State 200 2701	Zip Code			
	Email Address john@jmarshalllaw.com			umber 208-991-2701				
	✓ The Designated Applicant is the sole owner of the water	right be	ing sold or l	eased to the Water Suppl	ly Bank.			
	OR							
	☐ The Designated Applicant is representing additional wat	ter right l	holders who	have completed Attachn	nent 1A.			
В.	Has the Designated Applicant submitted an IRS Form W-9 to If no, complete the form and attach to this application (Attachment		partment wi	thin the last 2 years?	Yes 🗸	No 🗌		
C.	Are all applicants on this form listed in IDWR's records as ti If no, attach a Notice of Change in Water Right Ownership form al				Yes ✓ chment 1C).	No 🗌		
D.	Is this application being completed by an authorized represent If yes , representatives (includes employees of Designated Applicant of their authority to represent the Designated Applicant (Attachment	t compani	f the Designates) must com	ated Applicant? nplete this section and subm	Yes 🗸			
	Name of Representative Allen Noble	Organiz	zation ATN	Holdings LLC				
	Professional Title Manager	Email A	Address johi	n@jmarshalllaw.com				
	Mailing Address 575 W Bannock St, Boise ID 83702	Phone Number 208-991-2701						
	Send all correspondence for this application to the repre	sentative	and not to t	the Designated Applicant				
	OR							
	Send original correspondence to the Designated Applica	ant and co	opies to the	representative.				
DE	SCRIPTION OF WATER RIGHT OFFERED TO THE BA	ANK						
	The full water right is being offered to the Bank.							
	OR							
7	A part of the water right is being offered to the Bank. If a portion of the water right is being offered, complete Attachme	nt 2.						

3. MAP

2.

Attach a map of the point(s) of diversion and place(s) of use proposed to be idled by this lease application. Make sure the idled place of use is outlined and annotated with legal land descriptions (Township, Range, Section and Quarter-Quarters) or with GPS coordinates. For irrigation purposes, mark the number of acres you desire to idle. If the water right proposed for lease is located within a permissible place of use (PPU) and portions of the PPU will continue to receive water from non-leased water rights, clearly outline on a map the acres within the PPU that will continue to be irrigated, as well as acres that will be idled during the lease term. Label the map **Attachment 3**.

APPLICATION TO SELL OR LEASE A WATER RIGHT

(Continued)

4. GENERAL INFORMATION

GE	ENERAL INFORMATION
A.	Is the diversion works or system owned or managed by an irrigation district or water delivery company? Yes No If yes, provide written consent from the company, corporation or irrigation district authorizing the proposed sale or lease (Attachment 4A).
	If your water right is delivered through a canal, lateral or ditch operated by a canal company, irrigation district, or similar delivery entity, your lease request must include written consent from the company, district, or similar entity for your removal of water from its system pursuant to Section 42-108, Idaho Code and IDAPA WSB Rule 37.02.03.25.02e.
В.	Please provide a description of the current water diversion and delivery system.
	Pumps at river, penstock and mainlines.
C.	Describe any other water rights used for the same purpose at the same place of use as the water right being offered to the Bank. None
D.	Are any of the water rights identified in Section 4C stacked with the water right proposed for lease? Yes No V Stacked water rights are used together to achieve a common beneficial use, such as irrigation of the same lands. Stacked water rights cannot be separated and must be jointly leased to the Water Supply Bank. Stacked water rights qualify for the multiple fee payment of
_	#500. Will the present place of use continue to receive water from any other source? Yes □ No ✓
E.	
	If yes, explain the relationship between the different water sources and how enlargement of the authorized use will not occur if this water right is leased.
F.	Identify annual volumes and/or rates of water diverted in the last 5 years to accomplish the beneficial use authorized by this water right. This right was decreed in the SRBA in 2008. Since that time the right has either been used in full or
	placed in the Water Bank.
G.	Has any portion of this water right undergone a period of five or more consecutive years of non-use? Yes ☐ No ☑
	If yes, describe the circumstances and attach evidence to demonstrate how the water right has not been lost through forfeiture
	(Attachment 4G). See <u>Section 42-223, Idaho Code</u> for exceptions to forfeiture. Your application may be denied if forfeiture concerns are not addressed.
Н.	Is this water right involved in any other IDWR process, such as an application for transfer or a mitigation plan?
	If yes, describe.

APPLICATION TO SELL OR LEASE A WATER RIGHT

(Continued)

5.	SAL	E/LEASE AGREEMENT						
	A. 2	Is the water right, or portion thereof, offere	(IWRB) for sale ☐ or lease ✓?					
]	If lease, specify the years when the use of	water will be suspended: 2020 to (Year)	2020 (Year) (maximum lease period 5 calendar years).				
	В. З	Show the minimum payment acceptable to	the seller/lessor. The minimum payn	nent may be shown as the "current rental rate"				
		as established by the IWRB. Include the m Current rental rate	ayment if other than the current rental rate.					
		assert that the information contained es necessary to offer this water right for		est of my knowledge, and that I have the				
		Designated Applicant acknowledges the fo						
		Payment to the Designated Applicant	nt is contingent upon the sale or rental of the water right from the Bank.					
	2			ot use the water right, even if the water				
	3	 A water right accepted into the Ba confirmation from the Board or Water 		besignated Applicant receives written been released from the Bank.				
	4	4. While a water right is in the Bank, for	feiture is stayed.					
	-	Acceptance of a water right into the B of the water right.	ank does not, in itself, confirm the va	lidity of the water right or any element				
Og	00	en poble	Allen Noble	July 30, 2020				
Sign	ature	of Designated Applicant	Printed Name	Date				
Sign	ature	of Authorized Representative	Printed Name	Date				

Mail to:

Idaho Department of Water Resources P.O. Box 83720 Boise, ID 83720-0098


Complete Attachment 2 if only a portion of the water right is offered to the Bank.

ATTACHMENT 2

DESCRIPTION OF A WATER RIGHT PORTION OFFERED TO THE WATER SUPPLY BANK

	Water Right Numb			Nature of I			sed Rate (cfs) 3.49	Leased Volume (af) 1015	Leased Acres (ac) 203	
			Tota	l Amounts:		41 (
2. 5	Source of v	water		Snake Rive	er	tribu	itary to	Columbia I	River	
3.]	Point(s) of	diversion:								
ĺ	Twp	Rge	Sec	Lot	1/4	1/4	1/4	Count	у	
	58	9E	34	4		NW	SW	Elmore	e	
ļ										
-										
- 1										

T6S R9E S9 SE ¼, S10 and S11 SW ¼



Total acres in bank: 185



Total acres in bank: 18



State of Idaho DEPARTIMENT OF WATER RESCURCES

322 E Front Street, Suite 648 • PO Box 83720 • Boise ID 83720-0098

Phone: (208) 287-4800 • Fax: (208) 287-6700

Website: idwr.idaho.gov • Email: idwrinfo@idwr.idaho.gov

BRAD LITTLE
Governor

GARY SPACKMAN Director

September 15, 2020

ATN HOLDINGS LLC PO BOX 1201 BOISE ID 83701

RE: WATER SUPPLY BANK LEASE CONTRACT 1236

FOR WATER RIGHTS 63-2186, 2-10477, 2-10034 & 2-10035

Dear Lessor:

Water rights 63-2186, 2-10477, 2-10034 & 2-10035 were leased into the Water Supply Bank (Bank) as of January 1, 2020, in accordance with the enclosed executed lease contract. Your water rights, as described on the lease contract, are considered leased into the Bank and should remain unused until they are formally released from the Bank. More information and further restrictions placed on your water rights while leased can be found in conditions of acceptance of the lease contract. Read the conditions of acceptance carefully.

The rights will automatically be released from the Bank on **December 31**, **2021**, unless the rights are released earlier by the Water Resource Board (Board). On behalf of the Board, the Department of Water Resources (Department) can evaluate an early release of the lease contract upon your request. To release the water rights from the Bank prior to the release date, submit a written request on the Request to Release a Water Right from the Bank form. This form is available on our public website at www.idwr.idaho.gov. Please note your water rights may not be available for immediate release if they have been rented or are being considered for a future rental. Furthermore, it is at the discretion of the Department whether or not a water right can be released early from a lease contract.

If you have questions regarding this matter, please contact this office at bank@idwr.idaho.gov or 208-287-4800.

Sincerely,

or

Water Supply Bank

Enclosure: Executed Lease Contract

Amanda Johnson Veibell

c: IDWR- Western Region
Water District No. 2
John Marshall - John Marshall Law

John Marshall Law PLLC

575 W Bannock, Suite B Boise, ID 83702

phone 208-991-2701 fax 208-906-8043 john@jmarshalllaw.com

RECEIVED

WATER RESOURCES

September 11, 2020

Jean Hersley
Idaho Department of Water Resources
322 East Front Street
P.O. Box 83720
Boise, ID 83720-0098

Re: Sailor Creek Project Water Bank

Dear Jean:

Enclosed please find two copies of the ATN Holdings and MAN Farms water bank contracts executed by the applicants. Please send a fully executed copy of each to me once they are completed. Please let me know if you have any questions.

Thank you,

John M. Marshall



State of Idaho DEPAR's MENT OF WATER RESOURCES

322 E Front Street, Suite 648 • PO Box 83720 • Boise ID 83720-0098

Phone: (208) 287-4800 • Fax: (208) 287-6700

Website: idwr.idaho.gov • Email: idwrinfo@idwr.idaho.gov

BRAD LITTLE

GARY SPACKMAN Director

August 28, 2020

ATN HOLDINGS LLC PO BOX 1201 BOISE ID 83701

RE: APPLICATION TO LEASE WATER RIGHT 63-2186, 2-10477, 2-10034 & 2-10035 TO THE WATER SUPPLY BANK CONTRACT 1236

****TIME SENSITIVE RESPONSE REQUIRED***

Dear Applicant:

The Department of Water Resources has completed its review of your application to lease the above-mentioned water right to the Water Supply Bank. I have enclosed two original Water Supply Bank Lease Contracts for your review and signature. Please sign and return ALL Lease Contracts within 14 days. Upon signature and return of the contracts, the Department will also sign the original contracts and return an executed copy to you. The Lease Contract is not considered final until you and the Department have both signed.

The right will automatically be released from the Bank on **December 31, 2020,** unless the right is released earlier by the Board, or upon your request. To release the right from the Bank prior to the release date, submit a written request on the <u>Request to Release a Water Right from the Bank form.</u> To propose a new lease period, submit a new <u>Application to Sell or Lease a Water Right to the Water Supply Bank form along with applicable fees to the Department. These forms are available from any IDWR office or from our public website at http://www.idwr.idaho.gov. Please note your right may not be available for immediate release if it has been rented.</u>

Please review the conditions of acceptance listed on the Lease Contract, including #3 which says: "While a right is in the bank, **the lessor may not** use the right without approval of the department even if the right is not rented from the bank. Any violation of the terms of this lease may result in enforcement procedures pursuant to Idaho Code § 42-351 for illegal diversion and use of water and may include civil penalties pursuant to Idaho Code § 42-1701B."

If you have questions regarding this matter, please contact this office at bank@idwr.idaho.gov or 208-287-4800.

Sincerely.

Water Supply Bank

Enclosures: Proposed Lease Contracts

Hersley, Jean

From: Hersley, Jean

Sent: Friday, August 28, 2020 7:27 AM

To: Whitney, Rob; Miller, Nick

Subject: Lease contracts for ATN Holdings and MAN Farms

Attachments: Lease Application Review Checklist July 2017.xls; Report - Lease Contract - 1236.docx;

Lease Application Review MAN Farms.xls; Report - Lease Contract - 1234.docx

Please let me know within 7 days is you have any comments or concerns with the attached leases. Thank you.

Jean Hersley Technical Records Specialist II Idaho Dept Water Resources (208) 287-4942

Hersley, Jean

From:

Hersley, Jean

Sent:

Friday, August 28, 2020 7:27 AM

To:

'John Marshall'

Subject:

RE: ATN Holdings WSB Lease Application 2-10035

Attachments:

WSB Lease Contract 1234 20200828071300.pdf; WSB Lease Contract 1236

20200828071341.pdf

John.

Attached are the leases for ATN Holdings, LLC and MAN Farms, LLC. The applications indicated that I send these to you and not the Designated Applicant. Would you like me to put the hard copies in the mail to you? If not, please print 2 copies of each contract, sign and return to the Department within 14 days. Please let me know if you have any questions. Thank you.

Jean Hersley Technical Records Specialist II Idaho Dept Water Resources (208) 287-4942

From: John Marshall [mailto:john@jmarshalllaw.com]

Sent: Tuesday, August 25, 2020 4:45 PM

To: Hersley, Jean < Jean. Hersley@idwr.idaho.gov>

Subject: Re: ATN Holdings WSB Lease Application 2-10035

Jean, thanks for your diligent review of the applications. I agree on both accounts. The NE quarter of Section 9 is in 2-10477's POU, not 10035s, and I neglected to account for the unirrigated swale in the SENE of Section 10. Please proceed to process the applications with the changes indicated in your email. Thank you,

John

On Tue, Aug 25, 2020 at 12:53 PM Hersley, Jean < Jean. Hersley@idwr.idaho.gov> wrote:

I am in the process of reviewing the WSB Lease applications for ATN Holdings. On the map & application for 2-10035, there are acres located in T06S, R09E Section 9, NE quarter that are not a part of the POU of this water right. Those acres are listed on the application for 2-10477 so I subtracted the 32 acres from the total acres on the application for 2-10035.

Also, in the map for 2-10035,T06S, R09E Section 10, SENE, 8 acres were offered for lease. There are only a total of 33 acres in this QQ. It appears in the past, at least 30 acres have been irrigated which would leave only 3 acres for lease. This takes the number of acres offered for lease to 166.

Please let me know if these numbers make sense to you. I will hold processing until I hear from you. Thank you.

Jean Hersley

Technical Records Specialist II

Idaho Dept Water Resources

(208) 287-4942

	WATER SUPPLY BANK		Quick To	ols
	Lease Review Checklist	. '	Decreed Year	No Forfeiture Concerns Thru:
	Applicant(s) Name: ATN Holdings LLC		2011	2017
		_	2012	
	Memo Date: August 25, 2020		2013	
		_	2014	
	Water Right Number(s): 2-2186, 2-10034, 2-10035 & 2-10477	-	2015	2021
	Reviewers Name: Jean	·		
		Check box		COMMENTS/CONCERNS:
1	Fill out WSB Data Entry Checklist for Leases (Front of File)	X	Ew Witte	
	Reason for lease of water rights (Brief description of lease proposal in narrative)	W	See See The	
	Portion of right	х		
	All of right Check GWMA/CGWA/ADC and basin 63 areas of concern (note area in comments)		150	
3	Check GWMA/CGWA/ADC and basin 63 areas of concern (note area in comments)	-		
		Yes	No	
4	Rentable? (If no explain in comments or narrative)	х		
-5	Authority to file			F
3	Current owner or designated applicant	U	A-A-	
	SOS Web site checked for business entity	x	-	
-	Other (explain in comments)	X	-	
	Other (explain in comments)			l
6	Water Right validity			r
-	Decreed/Licensed/Statutory claim date (write in comments section)		The same	2000
	Past irrigation to ensure forfeiture is not an issue if decreed or licensed over 7 years ago	THE RESERVE		2009
	(consider transfers that changed the POU, rentals to the POU etc.)	5 7 3	150	
-	Has this right previously been leased to the bank or in CREP?	x	Contract of	
\dashv	Tras tills light previously been leased to the bank of in Orker:	^		l'
7	Injury to other water rights			
	If the POD is through a delivery entity, was consent provided?	-	na	
\neg		+-	lia	0/
	If the POD is through a delivery entity, was holdback required? (percentage in comments)	-		%
_	Any other concerns			
-		Chank		
B	Enlargement concerns	Check	La Hally	
<u> </u>	Complete a POU comparison overlap analysis	X	1001 300	
\dashv	Complete a combined limits review	x		
	Complete a combined limits review Complete POD overlap analysis (if there is an overlap add condition to lease)	x		
\dashv	Complete 1 Ob overlap analysis (in there is an overlap and condition to loade)	Yes	No	
\dashv	Are there overlapping rights that need to be placed in the bank also?	100	x	
\neg	Will the place of use continue to receive water? (if yes explain in comments)		x	
\dashv	The tropicos of and definition to receive the term of		سما	
9	Local Public Interest	STITION OF	S- 57	
Ť	Does the processor know of any problems this action will cause for the local public?		x	
\dashv	book the processor when of the problems the detail the court to the team passes.			
10	Have you contacted regional office and watermaster for comment/concerns?	x		
-	Send the watermaster comment request form or e-mail request	x		
	and the maternation comment request form of a men request	1^		
11	Area Headgate requirement (write in Comments)	10 20 110		4
\rightarrow	,		411.4	
12	Is water right involved in any other department action? Pull file and check database	T		
	() Ownership Change () Transfer () Mitigation () Other - Explain in comments	1 /	_x	
	Narrative: The Department received this application on August 11, 2020 for the 2020 season. The applications were signed by Allen Noble, owner of ATN Holdings LLC. The applicant wishes to place a total of 419 acres of these rights in the Bank. The acres are pivot corners. This rights were decreed in 2009 & 2011 and portions have either been in the Bank or irrigated since. None of the POU's overlap but have a limiting rate with water rights 2-2186, 2-2371, 2-10032, 2-10034, 2-10035, 2-10043 and 2-10477. This contract must be rented with contract 1234 due to combined rate conditions. These water rights is currently within WD 02.			
131				

John Marshall Law PLLC

575 W Bannock, Suite B Boise, ID 83702 phone 208-991-2701 fax 208-906-8043 john@jmarshalllaw.com

RECEIVED

DEPARTMENT OF

WATER RESOURCES

August 3, 2020

Idaho Department of Water Resources 322 East Front Street P.O. Box 83720 Boise, ID 83720-0098

Re: Sailor Creek Project Water Bank Applications

To Whom It May Concern:

On behalf of MAN Farms LLC and ATN Holdings LLC, I enclose executed Water Supply Bank Lease Applications for the following water rights: 02-2186, 2-2371, 2-10032, 2-10034, 2-10035 and 2-10477. Consistent with past practice, the filing fee for these applications is \$500 pursuant to a combined diversion limit that limits the total diversion under these rights to 71 cfs.

Thank you,

John M. Marshall