Rev. 07/18

#### STATE OF IDAHO DEPARTMENT OF WATER RESOURCES

Transfer No. 84365

RECEIVED

#### MINIMUM REQUIREMENTS CHECKLIST

TO BE SUBMITTED WITH APPLICATION FOR TRANSFER

SEP 08 2020

An application for transfer must be prepared in accordance with the minimum requirements listed below to be accordance by the Department. Incomplete applications will be returned. The instructions, fee schedule, Part 2A reports and additional Part 2B forms are available from any Department office or on the Department's website at idwr.idaho.gov.

Name of Applicant(s) Melanie Gonsales and Rodney Gonsales

		Check whether each item below is attached (Yes) or not applicable (N/A) for the proposed transfer.
Yes	N/A	* Means the item is <u>always required</u> and must be included with the application.
1	*	Completed Application for Transfer of Water Right form, Part 1.
	*	Signature of applicant(s) or applicant's authorized representative on Application for Transfer Part 1. Include evidence of authority labeled Attachment #3 (see below) if signed by representative.
✓	*	Application for Transfer Part 2A. Attach a Part 2A report describing each water right in the transfer as currently recorded.
<b>✓</b>		Complete and attach an Application for Transfer Part 2B for each water right for which only a portion is proposed to be changed through this transfer application.
$\checkmark$	*	Application for Transfer Part 3A is always required (see Attachment #7a below); Parts 3B and 3C must be completed for transfer applications proposing to change the nature of use of the water right(s) or proposing changes to supplemental right(s).
	*	Correct fee submitted with transfer application form. (Fee schedule is on website and instructions for application for transfer.)
		Attachments to Application - Label each attachment with the corresponding number shown below as Attachment #1-10.
	<b>✓</b>	#1 If the applicant is a business, partnership, organization, or association, and <u>not</u> currently registered in the State of Idaho as a business entity, attach documentation identifying officers authorized to sign or act on behalf of right holder. (See Part 1.)
$\checkmark$		#2a Water Right ownership documentation if Dept. records do not show the applicant as the current water right owner. **
<b>✓</b>		#2b If the ownership of the water right will change as a result of the proposed transfer to a new place of use, attach documentation showing land and water right ownership at the new place of use. Include documentation for all affected land and owner(s).**  ** Additional fee(s) required for water right ownership changes; see fee schedule.
	✓	#3 Documentation of authority to make the change if the applicant is not the water right owner.
	✓	#4 Power of Attorney or documentation providing authority to sign or act on the applicant's behalf. (See Part 1.)
	<b>✓</b>	#5 If the transfer application proposes to change the point of diversion for a water right affecting the Eastern Snake Plain Aquifer (ESPA), attach the results of an ESPA analysis and a detailed mitigation plan to offset any depletions to hydraulically connected reaches of the Snake River. ESPA transfer spreadsheet and model grid labeled cells are available on the Department's website at <a href="idwr.idaho.gov/water-rights/transfers/resources.html">idwr.idaho.gov/water-rights/transfers/resources.html</a> .
	7	Which was a statement of a statement on official letterhead signed by an authorized representative from each lien holder or other entity with financial interest in the water right(s) or land affected by the proposed transfer. (See Part 1.5.c.)
<b>√</b>	*	#7a Attach a map identifying the proposed point(s) of diversion, place(s) of use, and water diversion and distribution system details as described on the application. Include legal description labels. If only a portion of the right is proposed to be changed, identify the current location of the part of the existing right(s) proposed to be changed. (See Part 3A.)
V		#7b If the transfer application proposes to change the place or purpose of use of an irrigation right attach a Geographic Information System (GIS) shape file, or an aerial photo or other image clearly delineating the location and extent of existing acres and changes to the place of use. If some or all of any right is leased to the Water Supply Bank, you must also show the the specific location and/or acres to be idled at the new, proposed place of use to satisfy lease requirements.
V		#8a If the transfer application proposes to change the nature of use or period of use for one or more rights, provide documentation describing the extent of historic beneficial use for the water rights proposed to be transferred and document how enlargement will be avoided. (See Part 3B.) Additional fee required for proposed changes to nature of use; see <u>fee schedule</u> .
	<b>✓</b>	#8b If the transfer application proposes to change the place of use of a supplemental irrigation right, provide documentation regarding the historic use of the supplemental right(s) and availability or reliability of the primary right(s) being supplemented, both before and after the proposed change. (See Part 3C.)
<b>V</b>		#9 Water Supply Bank information for all rights proposed for transfer and currently leased to the Bank. (Attachment WSB)
	1	#10 Other. Please describe:

RECEIVED

SEP 08 2020

DEPT OF WATER RESOURCES SOUTHERN REGION

## APPLICATION FOR TRANSFER OF WATER RIGHT PART 1

Mailing address Box 131 Fairfield, Idaho 83327    Email	☐ If a auth ☐ Atta own	oplicant is not an individual and not registered to do business in the State of Idaho, attach norized to sign or act on behalf of the applicant. Label it Attachment #1. such water right ownership documentation if Department records do not show the transfer her. Label it Attachment #2a.	documentat	tion identifying officers									
authorized to sign or act on behalf of the applicant. Label it Attachment #1.  Attach water right ownership documentation if Department records do not show the transfer applicant as the current water right owner. Label it Attachment #2a.  If the ownership of the water right will change as a result of the proposed transfer to a new place of use, attach documentation showing land and water right ownership at the new place of use. Include documentation for all affected land and owner(s). Label it Attachment #2b.  Attach documentation of authority to make the proposed change if the applicant is not the water right owner. Label it Attachment #2b.  Provide contact information below if a consultant, attorney, or any other person is representing the applicant in this transfer process.  No Representative  No Representative  No Representative Greg Sullivan @ Brockway Engineering  Phone 208-736-8543  Mailing address 2016 North Washington St Ste 4 Twin Falls, Idaho 83301  Email greg sullivan@brockwayeng.com  Send all correspondence for this application to the representative and not to the applicant.  OR  Send original correspondence to the applicant and copies to the representative.  The representative may submit information for the applicant but is not authorized to sign for the applicant.  OR  The representative is authorized to sign for the applicant. Attach a Power of Attorney or other documentation providing authorit to sign for the applicant and label it Attachment #4.  I hereby assert that no one will be injured by the proposed changes and that the proposed changes do not constitute enlargement in use of the original right(s). The information contained in this application is true to the best of my knowledge understand that any willfull misrepresentations made in this application may result in rejection of the applicant or authorized Representative  Print Name and Title if applicable  Date  Date  A. PURPOSE OF TRANSFER  1. [Z Change point of diiversion	auth Atta own	norized to sign or act on behalf of the applicant. Label it Attachment #1.  ach water right ownership documentation if Department records do not show the transfer ter. Label it Attachment #2a.		tion identifying officers									
owner. Label it Attachment #2a.  If the ownership of the water right will change as a result of the proposed transfer to a new place of use, attach documentation showing land and water right ownership at the new place of use. Include documentation for all affected land and owner(s). Label it Attachment #2b.  Attachment #2b.  Attach documentation of authority to make the proposed change if the applicant is not the water right owner. Label it Attachment # Provide contact information below if a consultant, attorney, or any other person is representing the applicant in this transfer process.  No Representative  None of Representative  Name of Representative  Greg Sullivan Brockway Engineering  Phone 208-736-8543  Mailing address 2016 North Washington St Ste 4 Twin Falls, Idaho 83301  Email Greg sullivan@brockwayeng.com  Send all correspondence for this application to the representative and not to the applicant.  OR  Send original correspondence to the applicant and copies to the representative.  The representative may submit information for the applicant but is not authorized to sign for the applicant.  OR  The representative is authorized to sign for the applicant. Attach a Power of Attorney or other documentation providing authority to sign for the applicant and label it Attachment #4.  I hereby assert that no one will be injured by the proposed changes and that the proposed changes do not constitute ealargement in use of the original right(s). The/information contained in this application is true to the best of my knowledge understand that any willful misrepresentation made in this application may result in rejection of the application or cancellation of an approval.  Signature of Applicant or Authorized Representative  Print Name and Title if applicable  Date  Print Name and Title if applicable  Date  Attach place of use	owı ✓ Iftl	er. Label it Attachment #2a.	41 /										
showing land and water right ownership at the new place of use. Include documentation for all affected land and owner(s). Label it Attachment #2b.  Attach documentation of authority to make the proposed change if the applicant is not the water right owner. Label it Attachment #  Provide contact information below if a consultant, attorney, or any other person is representing the applicant in this transfer process.  No Representative  None of Representative Greg Sullivan & Brockway Engineering  Phone 208-736-8543  Mailling address 2016 North Washington St Ste 4 Twin Falls, Idaho 83301  Send all correspondence for this application to the representative and not to the applicant.  OR  Send original correspondence to the applicant and copies to the representative.  The representative may submit information for the applicant but is not authorized to sign for the applicant.  OR  The representative is authorized to sign for the applicant. Attach a Power of Attorney or other documentation providing authority to sign for the applicant and label it Attachment #4.  I hereby assert that no one will be injured by the proposed changes and that the proposed changes do not constitute enlargement in use of the original right(s). The information contained in this application is true to the best of my knowledge understand that any willful misrepresentation made in this application may result in rejection of the application or cancellation and application or Authorized Representative  Print Name and Title if applicable  Date  Mel 2 1 2 0  Date  A. PURPOSE OF TRANSFER  1.  Change point of diversion  Add diversion point(s)													
Provide contact information below if a consultant, attorney, or any other person is representing the applicant in this transfer process.  No Representative Name of Representative Greg Sullivan & Brockway Engineering Phone 208-736-8543  Mailing address 2016 North Washington St Ste 4 Twin Falls, Idaho 83301  Send all correspondence for this application to the representative and not to the applicant.  OR Send original correspondence to the applicant and copies to the representative.  The representative may submit information for the applicant but is not authorized to sign for the applicant.  OR The representative is authorized to sign for the applicant. Attach a Power of Attorney or other documentation providing authority to sign for the applicant and label it Attachment #4.  I hereby assert that no one will be injured by the proposed changes and that the proposed changes do not constitute enlargement in use of the original right(s). The information contained in this application is true to the best of my knowledge understand that any willful misrepresentations made in this application may result in rejection of the application or cancellation approved.  Signature of Applicant or Authorized Representative  Print Name and Title if applicable  Date  Me 2 2 1 2 0 2 2 2 2 2 2 2 2 2 2 2 2 2 2 2		showing land and water right ownership at the new place of use. Include documentation for all affected land and owner(s). Label it											
No Representative   Name of Representative   Greg Sullivan   Brockway   Engineering   Phone   208-736-8543     Mailing address   2016   North   Washington   St Ste 4   Twin   Falls,   Idaho   83301   Email   greg sullivan@brockwayeng.com     Send all correspondence for this application to the representative and not to the applicant.   OR   Send original correspondence to the applicant and copies to the representative.   The representative may submit information for the applicant but is not authorized to sign for the applicant.   OR   The representative is authorized to sign for the applicant. Attach a Power of Attorney or other documentation providing authority to sign for the applicant and label it Attachment #4.  I hereby assert that no one will be injured by the proposed changes and that the proposed changes do not constitute enlargement in use of the original right(s). The information contained in this application is true to the best of my knowledge understand that any willful misrepresentations made in this application may result in rejection of the application or cancellation of an approval.	☐ Atta	Attach documentation of authority to make the proposed change if the applicant is not the water right owner. Label it Attachment #3.											
Name of Representative Greg Sullivan	Provide	contact information below if a consultant, attorney, or any other person is representing th	ne applicant i	in this transfer process.									
Mailing address 2016 North Washington St Ste 4 Twin Falls, Idaho 83301  Email		_											
Send all correspondence for this application to the representative and not to the applicant.  ✓ Send original correspondence to the applicant and copies to the representative.  ✓ The representative may submit information for the applicant but is not authorized to sign for the applicant.  OR  ☐ The representative is authorized to sign for the applicant. Attach a Power of Attorney or other documentation providing authorit to sign for the applicant and label it Attachment #4.  I hereby assert that no one will be injured by the proposed changes and that the proposed changes do not constitute enlargement in use of the original right(s). The information contained in this application is true to the best of my knowledge understand that any willful misrepresentations made in this application may result in rejection of the application or cancellation and approval.  Signature of Applicant or Authorized Representative  Print Name and Title if applicable  Date  Melance Gonseles  B 21 20  Date  A. PURPOSE OF TRANSFER  1. ✓ Change point of diversion	Name o	Representative Greg Sullivan & Brockway Engineering	Phone 208	-736-8543									
Send original correspondence to the applicant and copies to the representative.  ✓ The representative may submit information for the applicant but is not authorized to sign for the applicant.  OR  ☐ The representative is authorized to sign for the applicant. Attach a Power of Attorney or other documentation providing authorit to sign for the applicant and label it Attachment #4.  I hereby assert that no one will be injured by the proposed changes and that the proposed changes do not constitute enlargement in use of the original right(s). The information contained in this application is true to the best of my knowledge understand that any willful misrepresentations made in this application may result in rejection of the application or cancellation an approval.  Signature of Applicant or Authorized Representative  Print Name and Title if applicable  Date  Melanic Consolute  B 2b 20  Date  A. PURPOSE OF TRANSFER  1. ✓ Change point of diversion	Mailing	address 2016 North Washington St Ste 4 Twin Falls, Idaho 83301	Email greg	g.sullivan@brockwayeng.com									
The representative is authorized to sign for the applicant. Attach a Power of Attorney or other documentation providing authority to sign for the applicant and label it Attachment #4.  I hereby assert that no one will be injured by the proposed changes and that the proposed changes do not constitute enlargement in use of the original right(s). The information contained in this application is true to the best of my knowledge understand that any willful misrepresentations made in this application may result in rejection of the application or cancellation an approval.  Signature of Applicant or Authorized Representative  Print Name and Title if applicable  Date  Melanic Gonsels  Black  Black  Black  Date  Add diversion point(s)  Change place of use		OR	t.										
The representative is authorized to sign for the applicant. Attach a Power of Attorney or other documentation providing authority to sign for the applicant and label it Attachment #4.  I hereby assert that no one will be injured by the proposed changes and that the proposed changes do not constitute enlargement in use of the original right(s). The information contained in this application is true to the best of my knowledge understand that any willful misrepresentations made in this application may result in rejection of the application or cancellation an approval.  Signature of Applicant or Authorized Representative  Print Name and Title if applicable  Date  A. PURPOSE OF TRANSFER  1. Change point of diversion  Add diversion point(s)  Change place of use	<b>✓</b>	<u> </u>	for the appl	licant.									
I hereby assert that no one will be injured by the proposed changes and that the proposed changes do not constitute enlargement in use of the original right(s). The information contained in this application is true to the best of my knowledge understand that any willful misrepresentations made in this application may result in rejection of the application or cancellation an approval.  Signature of Applicant or Authorized Representative  Print Name and Title if applicable  Date  Melanic Gonsolus B 26 20  Date  A. PURPOSE OF TRANSFER  1. Change point of diversion		VA.	other docum	nentation providing authority									
enlargement in use of the original right(s). The information contained in this application is true to the best of my knowledge understand that any willful misrepresentations made in this application may result in rejection of the application or cancellation of an approval.  Signature of Applicant or Authorized Representative  Print Name and Title if applicable  Date  Melanic Consols B 26 20  Print Name and Title if applicable  Date  A. PURPOSE OF TRANSFER  1. Change point of diversion													
Signature of Applicant or Authorized Representative Print Name and Title if applicable Date  A. PURPOSE OF TRANSFER  1. ✓ Change point of diversion ☐ Add diversion point(s) ✓ Change place of use	enlarge underst of an ar	ment in use of the original right(s). The information contained in this application and that any willful misrepresentations made in this application may result in rejective.  Solve   Ray   Contained   Ray   Contained in this application may result in rejective.  From Applicant or Authorized Representative   Print Name and Title if applicable.	is true to the section of the	the best of my knowledge. I e application or cancellation $8/26/20$									
A. PURPOSE OF TRANSFER  1. ✓ Change point of diversion	Signatu		2										
1.													
	1.	✓ Change point of diversion       ☐ Add diversion point(s)       ✓ Change period of use         ☐ Change period of use       ☐ Other period of use											
<ol> <li>Is this a transfer for changes pursuant to <u>Idaho Code § 42-221.O.8</u>?</li> <li>If yes, □ attach an explanation and any supporting documentation labeled as Part1A.2.</li> </ol>	2.												
<ol> <li>Describe your proposal in narrative form, including a detailed description of non-irrigation uses to justify amounts transferred (i.e. number of stock, etc.), and provide additional explanation of any other items on the application. Attach additional pages if necessary and label it Part 1A.3.</li> </ol>	3.	(i.e. number of stock, etc.), and provide additional explanation of any other items on the necessary and label it Part 1A.3.	e application	n. Attach additional pages if									
The transfer proposes to move 3.0 acres of irrigation water from 37-7295B to an existing well currently owned by		Melanie Gonsales and Rodney Gonsales. A 13.2 acre portion of 37-7295B is le	ased into the	he Idaho Water Supply									
		Bank. The 3.0 acre portion to be transferred is identified as a portion of the 13.2	2 acres.										

#### APPLICATION FOR TRANSFER OF WATER RIGHT PART 1 Continued

B. DESCRIPTION OF RIGHTS <u>AFTER</u> THE REQUESTED CHANGES. IF THE RIGHTS ARE BEING SPLIT, DESCRIBE PORTIONS TO BE CHANGED AS THEY WOULD APPEAR <u>AFTER</u> THE REQUESTED CHANGES.

						nount /ac-ft)		Nature of Use	Per	od of Use	Source & Tributary
All or Pa		37-7	7295B		0.0	4/7.8		Irrigation	4/01	to 11/01	Ground Water
	] _										
	-										
	]									_to	
										_ to	
				-	l:					_to	
							-		-	_ to	
										to	
							-			to	
To 2.				_			cfs and	orac	re-feet.		
	Total	l amou t(s) of l No cha	nt of w Diversinges to Easter	rater prion:  point( n Snak	oposed (s) of di	to be tra	cfs and nsferred	or changed 0.04	re-feet.  cubic feet	per second and/or	7.8 acre-feet per year
2.	Total	l amour t(s) of l No cha Attach	nt of w Diversinges to Easter	rater prion:  point( n Snak	oposed (s) of di	to be tra	cfs and nsferred	or changed 0.04	re-feet.  cubic feet	per second and/or	7.8 acre-feet per year
2. 3.	Total	l amou t(s) of l No cha Attach Label i	nt of w Diversi nges to Easter t Attac	rater prion: point( n Snak chmen	oposed (s) of di e Plain t #5.	to be tra version a Aquifer	cfs and nsferred are propo analysis	or changed 0.04 according to the following changed proposed	re-feet. cubic feet nart is there es to chang	per second and/or fore not completed e a point of divers	7.8 acre-feet per year d. (Proceed to #4.) ion affecting the ESPA.
2. 3.	Total	l amou t(s) of l No cha Attach Label i	nt of w Diversinges to Easter t Attac	rater proint(on: o point(on Snakehmen	oposed (s) of di e Plain t #5.	to be tra version a Aquifer	cfs and nsferred are proposanalysis	or changed 0.04 according to the following changed changed County	re-feet. cubic feet nart is there es to chang	per second and/or fore not completed a point of divers	7.8 acre-feet per year d. (Proceed to #4.) ion affecting the ESPA.
2. 3.	Total	l amou t(s) of l No cha Attach Label i	nt of w Diversinges to Easter t Attac	rater proint(on: o point(on Snakehmen	oposed (s) of di e Plain t #5.	to be tra version a Aquifer	cfs and nsferred are proposanalysis	or changed 0.04 according to the following changed changed County	re-feet. cubic feet nart is there es to chang	per second and/or fore not completed a point of divers	7.8 acre-feet per year d. (Proceed to #4.) ion affecting the ESPA.
2. 3.	Total	l amou t(s) of l No cha Attach Label i	nt of w Diversinges to Easter t Attac	rater proint(on: o point(on Snakehmen	oposed (s) of di e Plain t #5.	to be tra version a Aquifer	cfs and nsferred are proposanalysis	or changed 0.04 according to the following changed changed County	re-feet. cubic feet nart is there es to chang	per second and/or fore not completed a point of divers	7.8 acre-feet per year d. (Proceed to #4.) ion affecting the ESPA.

Twp	Rge	Sec		NE	1/4			NW ¼			SW 1/4				SE 1/4				Acre
IWP		rge	360	NE	NW	SW	SE	NE	NW	SW	SE	NE	NW	SW	SE	NE	NW	SW	SE
01S	13E	27											3.0						3.0
	,																		

No changes to place of use are proposed - the following chart is therefore not completed. (Proceed to #5.)

Total Acres (for irrigation use)

#### APPLICATION FOR TRANSFER OF WATER RIGHT PART 1 Continued

_		T C	. •
5.	General	Informa	ation:

a.	Describe the complete diversion system, including how you will accommodate a measuring device and lockable controlling works should they be required now or in the future:  Existing well and delivery system
b.	Who owns the property at the point(s) of diversion? Melanie Gonsales and Rodney Gonsales
	If other than the applicant, describe the arrangement enabling the applicant to access the property for the diversion system:
c.	Are the lands from which you propose to transfer the water right subject to any liens, deeds of trust, mortgages, or contracts? If yes,  attach a notarized statement from the holder of the lien, deed of trust, mortgage or contract agreeing to the proposed changes on official letterhead signed by an authorized representative. Label it Attachment #6. List the name of the entity and type of lien:  N/A
	It is the applicant's responsibility to provide notice to lien holder, trustee, mortgagor, or contract holder of the proposed changes that may impact or change the value of the water rights or affected real property. Any misrepresentation of legal encumbrance on this application may result in rejection of the application or cancellation of an approval.
d.	Are any of the water rights proposed for transfer currently leased to the Water Supply Bank?
	If yes, ✓ complete Attachment WSB.
e.	Describe the effect on the land now irrigated if the place or purpose of use is changed pursuant to this transfer:  3.0 acres of irrigation will no longer be able to be irrigated under 37-7295B.
f.	Describe the use of any other water right(s) for the same purpose or land, or the same diversion system as right(s) proposed to be transferred at both the existing and proposed point(s) of diversion and place(s) use:  Water right 37-13068 and 37-13069.
g.	To your knowledge, has/is any portion of the water right(s) proposed to be changed:  Yes No  undergone a period of five or more consecutive years of non-use, currently leased to the Water Supply Bank, currently used in a mitigation plan limiting the use of water under the right, or currently cnrolled in a Federal set-aside program limiting the use of water under the rights?
	If yes, describe:
	A 13.2 acre portion of 37-7295B is leased into the Water Supply Bank. As soon as the 3.0 acres is split from
	37-7295B, it will be requested of the Water Supply Bank to release the 3.0 acres. There are currently no rental
	contracts requiring that the entire 13.2 acres of 37-7295B remain under lease contract.

## APPLICATION FOR TRANSFER OF WATER RIGHT PART 2

#### A. DESCRIPTION OF RIGHT(S) AS RECORDED

For each water right listed in Part 1B.1 of the application, attach a Part 2A report obtained from any Department office or from the Department's website @ idwr.idaho.gov, Water Right Transfers, Step 1.

Insert Part 2A reports into the application following Part 1.

## B. IF ONLY A PORTION OF THE RIGHT IS PROPOSED TO BE CHANGED, DESCRIBE THE PORTION BEING CHANGED AS IT APPEARS BEFORE THE REQUESTED CHANGES

Complete and attach one copy of Part 2B for each right for which only a portion is proposed to be changed. If the entire right is proposed to be changed, Part 2B is not applicable. Additional copies of the **Part 2B** form can be obtained from any Department office or from the Department's website @ idwr.idaho.gov, Water Right Transfers, Step 3, or Water Right Forms, Changes in Use. Insert completed Part 2B forms into the application following Part 2A of the same water right.

Rig	ght Number:	37-7295B	<b>—</b> ;					
1.	amount	0.04/7.8	(cfs/ac-ft) for	Irrigation	purposes from	4/01	to_	11/01
	amount		_(cfs/ac-ft) for		purposes from		to	
	amount		(cfs/ac-ft) for		purposes from		_to	
	amount		(cfs/ac-ft) for		purposes from		to	
	amount		_(cfs/ac-ft) for		purposes from		to	
	amount		_(cfs/ac-ft) for		purposes from		_ to	
	amount		_(cfs/ac-ft) for		purposes from		_to	
	amount		_(cfs/ac-ft) for		purposes from		to	

2. Lands irrigated or place of use: (If irrigation, identify with number of acres irrigated per 1/4 1/4 tract.)

Twp	Rge	Sec		NE	1/4			NW	1 1/4			SV	V 1/4			SE	1/4		Acre
ıwp	ivae	Sec	NE	NW	SW	SE	NE	NW	SW	SE	NE	NW	SW	SE	NE	NW	SW	SE	Totals
018	14E	31	1.8	1.2															3.0
																		-	
																		-	
															_				
			_																
															,———				
																		-	
																		-	
			_				L									s (for in			3.0

Total Acres (for irrigation use)

	(0		
Page_	Ψ	of	

#### **IDAHO DEPARTMENT OF WATER RESOURCES APPLICATION FOR TRANSFER OF WATER RIGHT PART 2A**

Current Water Right No.: 37-7295B

Current Owner:

SV RANCH LLC

Priority Date:

11/7/1973

Origin:

Water Right

Status:

Water Supply Bank

Active

Basis:

Decreed

Source

**Tributary** 

**GROUND WATER** 

Beneficial Use IRRIGATION

From To

**Diversion Rate** 

**Annual Volume** 240 AF

04/01 to 11/01

1.05 CFS

**Total Diversion** 

1.05 CFS

240 AF

Location of Point(s) of Diversion

**GROUND WATER** 

SE1/4SE1/4SE1/4

Sec. 30, Twp 01S, Rge 14E B.M.

37.00

11.00

**CAMAS** County

Place of Use

IRRIGATION Within CAMAS County

T01S R14E S31 T01S R14E S31 NENE SWNE 39.00 5.00

T01S R14E S31 T01S R14E S31

NWNE

SENE

Total Acres: 92

Conditions of Approval:

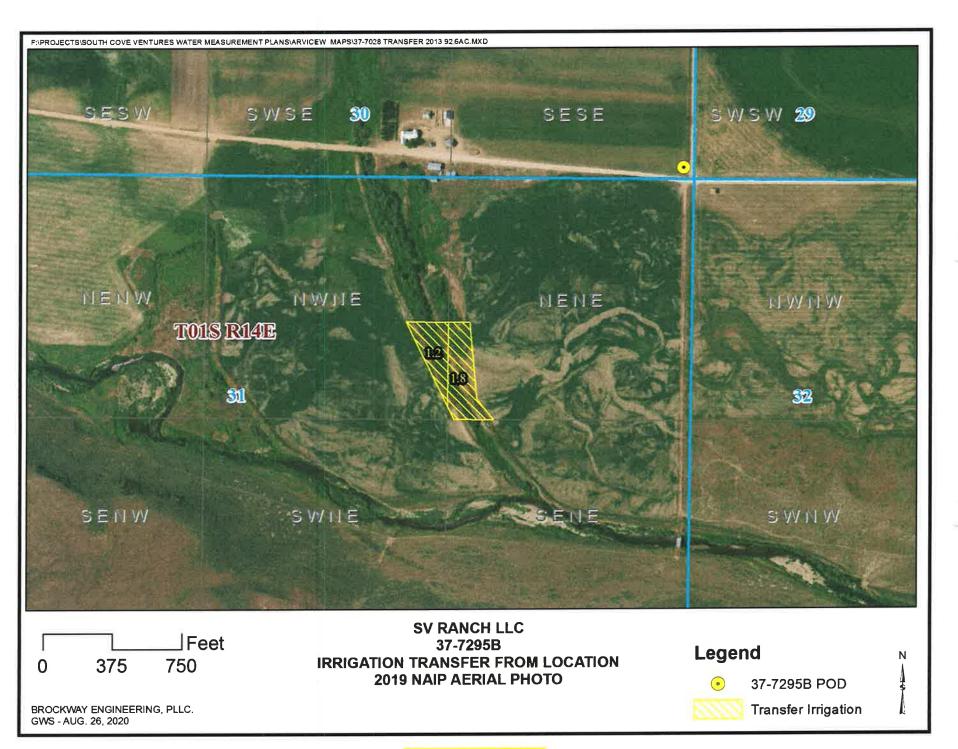
C18 1.

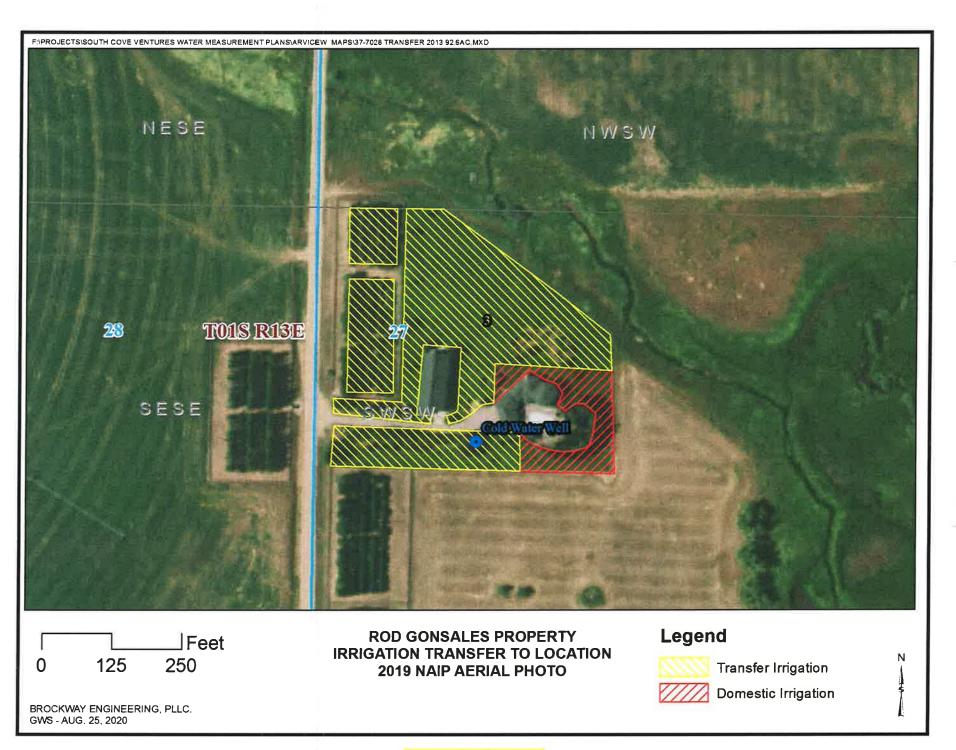
This partial decree is subject to such general provisions necessary for the definition of the rights or for the efficient administration of the water rights as may be ultimately determined by the Court at a point in time no later than the entry of a final unified decree. Sention 42 1412(6), Idohn Code

Decreed Date: 6/24/2008

## APPLICATION FOR TRANSFER OF WATER RIGHT PART 3

A.	PLAT MAP (See Part 3A of Instructions for application for transfer for complete requirements.)
	Attach a map of the diversion, measurement, control, and distribution system. Label it <b>Attachment #7a</b> .  If the transfer application proposes to change the place or purpose of use of an irrigation right attach a Geographic Information System (GIS) shape file, or an aerial photo or other image clearly delineating the location and extent of existing acres and changes to the place of use. Label it <b>Attachment #7b</b> .
	If the place of use currently consists of a permissible place of use, then the attachment is not required if the application contains a clear statement that the boundaries for the place of use are not proposed to be changed by the transfer and the total number of irrigated acres within the place of use before and after the transfer is clearly stated.
	If any part of the irrigation water right is leased to the Water Supply Bank, you must also specify the location and number of acres that will remain idled for the duration of the lease contract at the new, proposed place of use.
В.	CHANGES IN NATURE OF USE (Water Balance)
	If you propose to change the nature of use or period of use of all or part of the rights(s) listed in this application, attach documentation describing the extent of historic beneficial use of the portion of the right(s) proposed to be changed. Also attach documentation showing that the portion of the right(s) to be changed will not be enlarged in rate, volume, or consumptive use through the proposed change. Label it <b>Attachment #8a</b> .
C.	PLACE OF USE CHANGES TO SUPPLEMENTAL IRRIGATION RIGHTS
	If you propose to change the place of use of a supplemental irrigation right, answer below and attach supporting documentation. Label it <b>Attachment #8b</b> .
	Describe how the supplemental water rights have been used historically in conjunction with other water rights at the <u>existing</u> place of use. Describe the time during the irrigation season that the supplemental rights have been used. Include information about the availability or reliability of the primary right(s) being supplemented, both before and after the change. If the applicant is proposing to change a supplemental irrigation right to a primary right, provide the information required on Part 3B above:
	FOR DEPARTMENT USE ONLY
Tra	ansfer contains pages and attachments.
Re	ceived by Date
Fee	e paid \$325 Date 4/8/20 Receipted by S6 Receipt # S038/27
	d'I fee paid Date Receipted by Receipt #
Ch	eck all that apply: Attachment WSB [ (copy sent to state office) Lessor Designation form [ &/or W-9 [ (originals to state office)





Transfer	No.	
----------	-----	--

## APPLICATION FOR TRANSFER OF WATER RIGHT ATTACHMENT WSB:

#### TRANSFERRING WATER RIGHTS LEASEDTO THE WATER SUPPLY BANK

Approval of a transfer application will not impact the terms of a Water Supply Bank Lease Contract. Any transferred water right or portion of a water right that is leased to the Water Supply Bank (Bank) shall remain unused while the lease is active.

If the transfer proposes to relocate the place of use of an irrigation water right, and the relocated acres include land currently idled due to a Bank lease contract, the applicant is required to identify the areas that will be idled at the new place of use for the duration of the lease contract. The acres to be idled should be clearly identified on the map created for Attachment 7B of the transfer application. The applicant should confirm the map is attached when completing the table below. If the leased portion of the place of use is not proposed to be relocated, a map is not required.

A Bank lease contract shall remain in effect until it expires, a new lease proposal is processed to replace it, or the water right is released from the Bank through written confirmation issued by the Water Resource Board. If the proposed transfer is approved, the water right owner will be provided sufficient time to allow the lease contract to expire before beneficial use of water at the new place of use will be expected. Meanwhile, water rights leased to the Bank are protected from forfeiture for the duration of the lease contract.

Water right owners who would like to adjust the terms of their lease contracts can either submit a new lease proposal on an Application to Lease a Water Right to the Water Supply Bank form, or they can request early termination of their lease contracts by completing a Request to Release a Water Right from the Water Supply Bank form. If a water right is leased to the Bank, and it is currently being rented from the Bank, the lease cannot be reduced or terminated until the rental agreement concludes. A request to release a water right or to submit a new lease application should be sent to the Department's state office. To find out if there are any rentals associated with a leased water right, please call a Bank representative at the Department at 208-287-4800.

In the table below, please provide the requested information for any water right that is both proposed for transfer and leased to the Bank. The information needed to complete this table can be found in your Bank lease contract. A copy of your lease contract can be obtained using the 'Search Water Rights' option on the Department's internet page at <a href="https://www.idwr.idaho.gov">www.idwr.idaho.gov</a> or by contacting any Department office.

	Water Right	Lease Contract	Water Right (	Quantities Leased	to the Bank	Map Attachment 7B Clearly Identifies						
	Number	Expiration Date	Rate (cfs)	Volume (AF)	Acres	Idled Place of Use at New Location						
	37-7295B	12/31/2022	0.15	34.4	13.2	Attached? 🗸 or No Change 🗌						
						Attached? Or No Change						
						Attached? Or No Change						
						Attached? Or No Change						
						Attached? Or No Change						
						Attached? Or No Change						
						Attached? Or No Change						
Is th	Is the ownership of the water right(s) leased to the Bank being changed?  Yes V No											
		there are multiple or										
	If yes, the individual owner or designated lessor must complete, sign and attach an IRS Form W-9.											

Additional Information:	
A 3.0 acre portion of 37-7295B will be transferred, the ownership will change and a request to	release the 3.0 acres from the
water supply bank will be submitted to IDWR.	

**Agency Use Only:** Personnel processing transfer applications should forward a copy of this attachment, the original Lessor Designation form and/or IRS Form W-9, if received, to the State Office.

Attachment #9 (WSB)

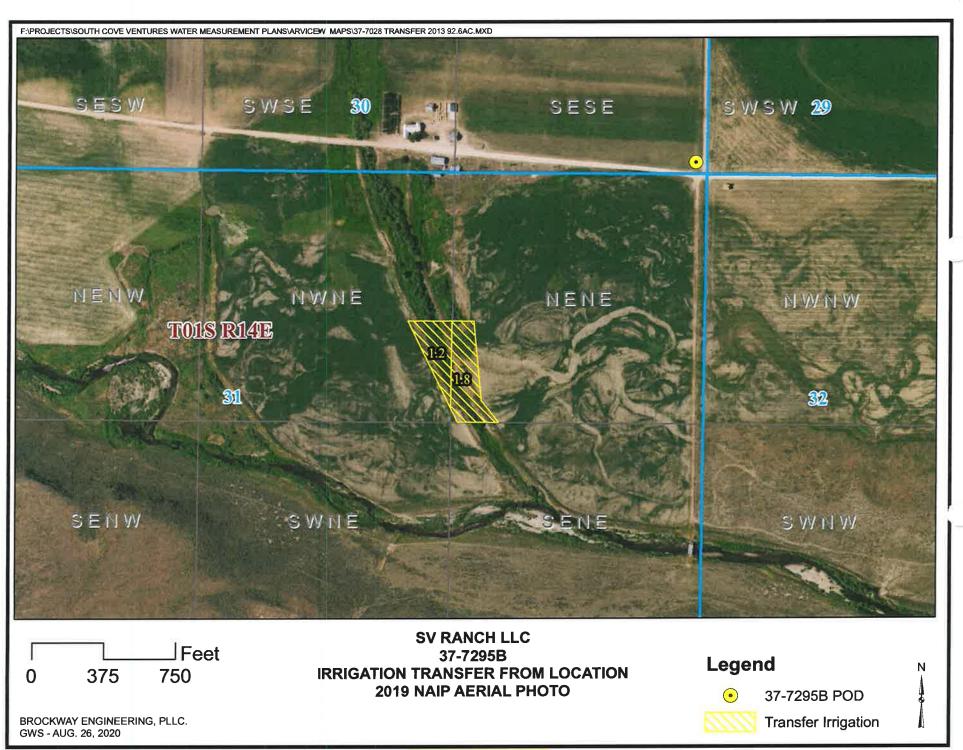
#### **QUITCLAIM DEED**

For value received, SV Ranch LLC, as grantor hereby quitclaims unto Melanie Gonsales and Rodney Gonsales the grantee whose current mailing address is Box 131 Fairfield, Idaho 83327 and physical address is 274 South 600 West Corral, Idaho 83322, all of the grantor's right, title, and interest in and to the following described water rights situated in Camas County, Idaho.

All of water right 37-7295B priority date 11/7/1973, 0.04 cfs, 7.8 acre feet annually and 3.0 acres of irrigation water.

See the attached IDWR water right report and aerial map for details of the place of use of irrigation water to be transferred in Township 01 South Range 14 East Section 31 NENE and NWNE in Camas County, Idaho.

Grantor has caused this quitclaim d	eed to be executed this <u>27</u> day of
By: CANTOR>	By: <a href="#">GRANTOR&gt;</a>
VP SV Reach LIC <title>&lt;/td&gt;&lt;td&gt;&lt;TITLE&gt;&lt;/td&gt;&lt;/tr&gt;&lt;tr&gt;&lt;td&gt;State of WA ) S.S  County of KING ) S.S&lt;/td&gt;&lt;td&gt;&lt;/td&gt;&lt;/tr&gt;&lt;tr&gt;&lt;td&gt;Public, personally appeared CHE the basis of satisfactory evidence to instrument, and acknowledged that&lt;/td&gt;&lt;td&gt;, in the year of 20 0, before me, a Notary proved to me on be the person whose name is subscribed to the within he executed the same.&lt;/td&gt;&lt;/tr&gt;&lt;tr&gt;&lt;td&gt;S E A L L L L L L L L L L L L L L L L L L&lt;/td&gt;&lt;td&gt;Notary Public In and for said State and County  NANCY WKACS 4-29-24  My Commission Expires on&lt;/td&gt;&lt;/tr&gt;&lt;/tbody&gt;&lt;/table&gt;</title>	



# IDAHO Water Resources



IDWR offices are open to the public and following the CDC guidelines for wearing masks and observing social distancing. For in-person visits, we encourage you to <u>call ahead for an appointment</u>.

Home / Water Rights / Research / Search Water Rights

#### WATER RIGHT REPORT

8/26/2020
IDAHO DEPARTMENT OF WATER RESOURCES
Water Right Report
WATER RIGHT NO. 37-7295B

Owner Type Current Owner	GREG VIK PO BOX 1607
	BELLEVUE, WA 98009-1607 4254602542
Attorney	JAMES P SPECK SPECK & AANESTAD PC PO BOX 987 KETCHUM, ID 83340-0998 2087264421
Original Owner	LYNN E STEVENSON PO BOX 100 FAIRFIELD, ID 83327 2087642310

Priority Date: 11/07/1973

Basis: Decreed Status: Active

Water Supply Bank Status: Active

Source GROUND WATER Tributary

Beneficial Use<br/>IRRIGATIONFrom<br/>04/01To<br/>11/01Diversion Rate<br/>1.05 CFSVolume<br/>240 AFATotal Diversion1.05 CFS240 AFA

Location of Point(s) of Diversion:

GROUND WATER SESESE Sec. 30 Township 015 Range 14E CAMAS County

Place(s) of use:

Place of Use Legal Description: IRRIGATION CAMAS County

<b>Township</b>	<u>Range</u>	<b>Section</b>	<u>Lot</u>	<b>Tract</b>	Acres	<u>Lot</u>	<b>Tract</b>	<u>Acres</u>	Lot	Tract	Acres	Lot	Tract	Acres
015	14E	31		NENE	39		NWNE	37		SWNE	5		SENE	11

**Total Acres: 92** 

Conditions of Approval:

1. C18 This partial decree is subject to such general provisions necessary for the definition of the rights or for the efficient administration of the water rights as may be ultimately determined by the Court at a point in time no later than the entry of a final unified decree. Section 42-1412(6), Idaho Code.

Dates:

Licensed Date:

Decreed Date: 06/24/2008

**Enlargement Use Priority Date:** 

**Enlargement Statute Priority Date:** 

Water Supply Bank Enrollment Date Accepted:

Water Supply Bank Enrollment Date Removed:

Application Received Date:

Protest Deadline Date:

Number of Protests: 0

Other Information:

State or Federal: S

Owner Name Connector:

Water District Number: TBD

Generic Max Rate per Acre:

Generic Max Volume per Acre:

Civil Case Number:

Old Case Number:

Decree Plantiff:

Decree Defendant:

Swan Falls Trust or Nontrust:

Swan Falls Dismissed:

**DLE Act Number:** 

Cary Act Number:

Mitigation Plan: False

Water Supply Bank:

Lessor Name(s): SV RANCH LLC

Lease Status: Active

Lease Amount: .15

Rental Availability: .15

Date Received: 6/26/2013

Lease Begin Date: 6/26/2013

Expiration Date: 12/31/2017

#### SV RANCH LLC

#### Manager Delegation of Authority Effective September 23, 2016

SV Ranch LLC (the "Company") is managed by a Manager as provided in the Company's Limited Liability Company Agreement (the "Agreement"). For efficient administration of the Company's affairs, however, the Manager is executing this document to appoint certain officers to assist in the administration of the Company's affairs. The Manager retains the right to manage the affairs of the Company as provided in the Company's Agreement. The Manager shall have the right to revoke this Delegation of Authority at any time, or to overrule any decision of any officer.

#### 1. Officers.

Minmag

1.529 <u>Number, Election and Term</u>. Officers of the Company shall be a President, a Vice President, a Secretary and a Treasurer, and may include such other officers as the Company may designate from time to time. Officers shall be appointed by the Manager from time to time. Each officer shall hold office until removed as provided below. Any one person may hold more than one office if it is deemed advisable by the manager.

1.530 <u>Appointment of Officers.</u> The Manager appoints the following persons to the offices designated below:

Name	Office
Greg Vik	President
Chris J. Pollak	Vice President
Jeff Anderson	Secretary and Treasurer

Office

1.531 Resignation or Removal: Any officer or agent of the Company may resign from such position by delivering written notice of the resignation to the Company, but such resignation shall be without prejudice to the contract rights, if any, of the Company. Any officer or agent of the Company may be removed by the Manager, but such removal shall be without prejudice to the contract rights, if any, of the person so removed. Election or appointment of an officer or agent shall not of itself create contract rights. Vacancies in any office caused by any reason may be filled by the manager by selecting a suitable and qualified person to act during the unexpired term.

- 1.532 <u>Salaries</u>. The compensation of all the officers, agents and other employees of this Company shall be fixed by the Manager and may be changed from time to time by the Manager.
- 1.533 President. The President shall have general charge and control of the day to day affairs of the Company subject to the ultimate control of the Manager of the Company, shall perform all duties as may be delegated from time to time by the Manager of the Company and shall make such reports to the Manager and the Members of the Company as may be required. The President shall be authorized to execute all documents on behalf of the Company.
- 1.534 <u>Vice Presidents</u>. The Vice President shall perform such duties as shall be assigned by the president or Manager of the Company. In the case of absence, disability or death of the President, the Vice Presidents shall perform and be vested with all the duties and powers of the President, until the President shall have resumed such duties or the President's successor is elected. In the event there is more than one Vice President, the Manager of the Company may designate one of the Vice Presidents as a Senior Vice President, who, in event of the absence, disability or death of the President shall perform such duties as shall be delegated by the Manager of the Company. Each Vice President shall also have authority to execute documents on behalf of the Company and bind the Company.
- 1.535 Secretary. The Secretary shall keep a record of the proceedings at the meetings of the Members of the Company, shall have custody of all the books, records and papers of the Company, except such as shall be in charge of the Treasurer or some other person authorized to have custody or possession thereof, shall from time to time make such reports to the Manager, the officers and the Members of the Company as may be required, and shall perform such other duties as the Manager of the Company may from time to time delegate. In addition, if no Treasurer is elected, the Secretary shall perform all the duties required of the Office of Treasurer.
- 1.536 <u>Treasurer</u>. The Treasurer shall keep accounts of all monies of the Company received or disbursed, shall from time to time make such reports to the Manager, the officers and the Members of the Company as may be required, and shall perform such other duties as the Managers of the Company may from time to time delegate. The Treasurer shall have authority to execute banking documents required for the operation of the business of the Company.

Liability; Indemnification. None of the Company's officers or agents shall be liable to the Company, the Manager or the Members for any act or omission based upon errors of judgment, negligence, or other fault in connection with the business or affairs of the Company so long as the person against whom the liability is asserted acted in good faith on behalf of the Company and in a manner reasonably believed by such person to be within the scope of his or her authority under this Agreement and in the best interests of the Company, but only if such action or failure to act does not constitute gross negligence or willful misconduct. The Company agrees to indemnify the Company's officers and agents to the fullest extent permitted by law and to save and hold them harmless from and in respect of all (a) fees, costs, and expenses incurred in connection with or resulting from any claim, action, or demand against the company or any of its agents that arise out of or in any way relate to the Company, its properties, business, or affairs and (b) such claims actions and demands and any losses or damages resulting from such claims, actions and demands, including amounts paid in settlement or compromise (if recommended by attorneys for the Company) of any such claim, action or demand; provided, however, that this indemnification shall apply only so long as the person against whom a claim, action or demand is asserted has acted in good faith on behalf of the Company and in a manner reasonably believed by such person to be within the scope of its authority and in the best interests of the Company, but only if such action or failure to act does not constitute gross negligence or willful misconduct. The termination of any action, suit, or proceeding by judgment, order, settlement, or upon a plea of nolo contender or its equivalent, shall not of itself create a presumption that any person acted with gross negligence or willful misconduct. The rights of any officer or agent under this paragraph are in addition to any rights such person may have under any other agreement with the Company or any affiliate of the Company.

The Manager of the Company hereby approves this Manager Delegation of Authority.

MANAGER:

INVESTMENTS MANAGER LLC

Greg Vik, President



# State of Idaho DEPARTMENT OF WATER RESOURCES

SOUTHERN Region • 650 ADDISON AVE W STE 500 • TWIN FALLS, ID 83301-5858 Phone: (208)736-3033 • Fax: (208)736-3037 • Website: www.idwr.idaho.gov

Gary Spackman Director

October 1, 2020

RODNEY R GONSALES MELANIE J GONSALES PO BOX 131 FAIRFIELD, ID 83327-0131

RE: Transfer No. 84365

Water Right No(s). 37-7295B

Dear Applicant(s):

The Department of Water Resources has received your water right transfer application. Please refer to the transfer number referenced above in all future correspondence regarding this transfer.

A legal notice of the application has been prepared and is scheduled for publication in the **CAMAS COURIER on 10/7/2020 and 10/14/2020**. Protests to this application may be submitted for a period ending ten (10) days after the second publication. Any protest against this application must be filed with the Department of Water Resources, together with a protest fee of \$25.00 for each application, on or before **October 26, 2020**.

If the application is protested, you will be sent a copy of each protest. All protests must be resolved before the application can be considered for approval. If the protest(s) cannot be resolved voluntarily, the Department will conduct a conference and/or hearing on the matter.

If the application is not protested, the Department will process your application and notify you of any action taken on the application. If your application is approved, the Department will send you a copy of the approval document.

Please contact this office if you have any questions regarding the application.

Sincerely,

Administrative Assistant

c: Brockway Engineering PLLC



# State of Idaho DEPARTMENT OF WATER RESOURCES

SOUTHERN Region • 650 ADDISON AVE W STE 500 • TWIN FALLS, ID 83301-5858 Phone: (208)736-3033 • Fax: (208)736-3037 • Website: www.idwr.idaho.gov

Gary Spackman Director

October 1, 2020

WATER DISTRICT 37B RUSTY KRAMER 246B S HIGHWAY 46 FAIRFIELD ID 83327-5560

RE: Application for Transfer No. 84365 (Rodney & Melanie Gonsales)

#### Dear Rusty:

The Idaho Department of Water Resources (IDWR) is seeking written comment and/or recommendations from you regarding the above referenced water right application. You can find a copy of the application at:

https://idwr.idaho.gov/apps/ExtSearch/WRAJSearch/WRADJSearch.aspx . Please review the application, then complete the enclosed recommendation form and return it to this office within 21 days of the date of this letter.

If the application is approved, IDWR will include appropriate standard conditions of approval for a water right located within a water district, such as regulation by the watermaster, lockable controlling works, and/or measuring devices. Any special conditions or other concerns you have related to this application should be specifically addressed in your recommendation.

IDWR can finish reviewing an unprotested application as soon as the protest period has past. Your prompt response to this request will ensure that your recommendation can be considered. If IDWR has not received your written recommendation within 21 days from the date of this letter, IDWR will presume that you do not oppose approval of the application and that you have no comments for IDWR to consider.

Sincerely,

Denise Maline

Denise Maline Administrative Assistant 1

Enclosure(s)

#### Maline, Denise

From:

Maline, Denise

Sent:

Thursday, October 01, 2020 10:17 AM

To: Subject:

Camas Courier LEGAL NOTICE

Attachments:

Camas Courier cover letter.docx; Camas Courier Ad.docx

Attached please find **(1)** legal notice being submitted for publication on October 7<sup>th</sup> & 14<sup>th</sup>, 2020. Please let me know if there are any questions or if you are not able to run the ad on the dates requested.

Thank you in advance,

#### Denise @ IDWR Twin Falls

Denise Maline

Administrative Assistant I
Idaho Dept of Water Resources, Southern Region
650 Addison Ave W, Ste 500
Twin Falls, ID 83301
(208) 293–9908
denise.maline@idwr.idaho.gov

#### NOTICE OF PROPOSED CHANGE OF WATER RIGHT TRANSFER NO. 84365

RODNEY R GONSALES and MELANIE J GONSALES, PO BOX 131, FAIRFIELD, ID 83327-0131 has filed Application No. 84365 for changes to the following water rights within CAMAS County(s): Right No(s). 37-7295B; to see a full description of these rights and the proposed transfer, please see <a href="https://research.idwr.idaho.gov/apps/waterrights/querynewtransfers">https://research.idwr.idaho.gov/apps/waterrights/querynewtransfers</a>. The purpose of the transfer is to change a portion of the above rights as follows: Application proposes to transfer 0.04 cfs and a 3.0 acre portion of a ground water irrigation right and change the point of diversion to an existing well. The proposed place of use and proposed point of diversion is located approximately 2.7 miles south and 5.9 miles west of the intersection of Hwy 20 and Soldier Rd in Fairfield. The current authorized place of use and point of diversion is located approximately 3.1 miles south and 2.2 miles west of the intersection of Hwy 20 and Soldier Rd in Fairfield.

For additional information concerning the property location, contact Southern Region office at (208)736-3033. Protests may be submitted based on the criteria of Idaho Code Sec. 42-222. Any protest against the proposed change must be filed with the Department of Water Resources, Southern Region, 650 ADDISON AVE W STE 500, TWIN FALLS ID 83301-5858 together with a protest fee of \$25.00 for each application on or before **October 26, 2020**. The protestant must also send a copy of the protest to the applicant.

GARY SPACKMAN, Director Published on October 7<sup>th</sup> & 14<sup>th</sup>, 2020

# State of Idaho DEPARTMENT OF WATER RESOURCES

SOUTHERN Region • 650 ADDISON AVE W STE 500 • TWIN FALLS, 1D 83301-5858 Phone: (208)736-3033 • Fax: (208)736-3037 • Website: www.idwr.idaho.gov

Gary Spackman Director

October 1, 2020

LEGAL NOTICE DEPARTMENT CAMAS COURIER PO BOX 339 FAIRFIELD, ID 83327

RE: Transfer No. 84365 Water Right No(s). 37-7295B

Dear Legal Notice Department:

Please publish the enclosed legal notice on the dates indicated (once a week for two consecutive weekly issues). If you cannot publish the notice on the proposed dates, please contact us immediately.

An affidavit of publication must be submitted to the Department along with the publication bill. Please send the affidavit and bill to this office before October 26, 2020. Your cooperation is appreciated.

Sincerely,

Denise Maline

Denise Maline Administrative Assistant

Enclosure(s)

#### MEMORANDUM

Date:

September 30, 2020

To:

Transfer 84365 File

From:

Benny Walker

Re:

Transfer Synopsis

Application proposes to transfer 0.04 cfs and a 3.0 acre portion of a ground water irrigation right and change the point of diversion to an existing well. The proposed place of use and proposed point of diversion is located approximately 2.7 miles south and 5.9 miles west of the intersection of Hwy 20 and Soldier Rd in Fairfield. The current authorized place of use and point of diversion is located approximately 3.1 miles south and 2.2 miles west of the intersection of Hwy 20 and Soldier Rd in Fairfield. The application also proposes to change the ownership of the portion being transferred to the applicant. The right involved with the application is located within Water District 37B and watermaster comments will be solicited. The application will be subject to notice and protest.

#### **MEMORANDUM**

TO: Transfer 84365 File

FROM: Benny Walker

DATE: September 30, 2020

SUBJECT: Filing Fee

The filing fee of, \$300.00, for this transfer is based on the amount of water proposed to be transferred or changed, 0.04 cfs. The transfer fee schedule for a transfer involving 0.00-0.20 cfs indicates that the filing fee is \$200.00. The transfer also required a fee of \$100.00 for a right requiring to be divided with an ownership change, for a combined total of \$300.00. The applicants' representative submitted a fee of \$300.00 for this transfer. (Receipt \$038127).



Hydraulics

Hydrology

Water Resources

September 2, 2020

Corey Skinner Idaho Department of Water Resources 650 Addison Ave. W., Ste. 500 Twin Falls, ID 83301 RECEIVED

SEP 0 8 2020

DEPT OF WATER RESOURCES SOUTHERN REGION

Re: Melanie Gonsales and Rodney Gonsales 37-7295B

Dear Mr. Skinner:

Melanie Gonsales and Rodney Gonsales have recently purchased 3.0 acres from water right 37-7295B. They desire to transfer the 3.0 acres to the property in which they own.

A 13.2 acre portion of 37-7295B is under lease contract from 2018-2022 into the Idaho Water Supply Bank. The 3.0 acres involved in the attached transfer is a portion of the 13.2 acres leased into the Water Supply Bank. The 3.0 acre will be requested to be released from the Water Supply Bank as soon as the transfer is approved by IDWR. There have been no rental agreements for the 13.2 acres of 37-7295B.

The irrigation place of use, the point of diversion and ownership of the 3.0 acres will be changing with this transfer. The transfer fee will be \$300.00

An additional \$25.00 will be included in the check for the change of ownership of water right 37-13068.

Please contact me if you have any questions.

CHARLES E. BROCKWAY, Ph.D., P.E.

CHARLES G. BROCKWAY, Ph.D., P.E.

2016 North Washington Street • Suite 4

> TWIN FALLS, IDAHO 83301

208 • 736 • 8543

FAX: 736 • 8506

Greg Sullivan, M.S., Engineer

Cc: Rod Gonsales

Sincerely.

Enc: Transfer Application 37-7295B, Aerial Maps, Quit Claim Deeds, Change of Ownership

37-13068, Brockway Engineering Check # 1 6033 for \$325.00