STATE OF IDAHO DEPARTMENT OF WATER RESOURCES

RECEIVED

Notice of Change in Water Right Ownership DEPARTMENT OF WATER RESOURCES

1. List the numbers of all water rights and/or adjudication claim records to be changed. If you only acquired a portion of the water right or adjudication claim, check "Yes" in the "Split?" column. If the water right is leased to the Water Supply Bank, check "Yes". If you are not sure if the water right is leased to the Water Supply Bank, see #6 of the instructions.

	Water Right/Claim No.	Split?	Leased to Water Supply Bank?	Water Right/Clair	m No. Split?	Leased to Water Supply Bank?
	61-12138	Yes 🗌	Yes 🛛 No		Yes [☐ Yes ☐
		Yes 🗌	Yes 🗌		Yes [☐ Yes ☐
		Yes 🗌	Yes 🗌		Yes [Yes 🗀
		Yes 🗌	Yes 🗆		Yes [☐ Yes ☐
		Yes 🗌	Yes 🗌		Yes [Yes 🗆
2.	Previous Owner's Name:	BURNETT, CONNIE J; BURNETT, JOEL D Name of current water right holder/claimant				
3.	New Owner(s)/Claimant(s):	Davis, Jason M New owner(s) as listed on the conveyance document Name connector and or and/or				
	690 S 3rd W	New owner(ntain Home	Name connector	and or and/or 83647
	Mailing address 208-590-4462		City	untyrepair76@gma	State	ZIP
	Telephone		Email			
	If the water rights and/or adjudication claims were split, how did the division occur? The water rights or claims were divided as specifically identified in a deed, contract, or other conveyance document. The water rights or claims were divided proportionately based on the portion of their place(s) of use acquired by the new owner. Date you acquired the water rights and/or claims listed above: 06/30/2020					
5.	Date you acquired the water	rights and/or	claims listed above: Ub	130/2020		
	ompleted <u>IRS Form W-9</u> for payment to be issued to an owner. A new owner for a water right under lease shall supply a W-9. Waights with multiple owners must specify a designated lessor, using a completed <u>Lessor Designation</u> form. Beginning in the calender following an acknowledged change in water right ownership, compensation for any rental will go to the new owner(s).					
•	document must include Relat map, survey map	ance docume a legal descr	ent – warranty deed, quription of the property or	uitclaim deed, court		of sale, etc. The conveyanc
	Filing fee (see instructi	we (if necessa ons for furthered water right ater right. and for pending and to the Wa	ery to clarify division of er explanation): g adjudication claims. ter Supply Bank AND th	water rights or comp	se and point of olex property descriptions, a Lessor Design	diversion for each water righ riptions).
	Filing fee (see instructi	we (if necessa ons for furthered water right ater right. and for pending and to the Wa	ery to clarify division of er explanation): g adjudication claims. ter Supply Bank AND th	water rights or comp tere are multiple owne lividual owner or desi	se and point of olex property descriptions, a Lessor Design	diversion for each water right priptions). gnation form is required. at complete, sign and submit an
	Filing fee (see instructi \$25 per undivide \$100 per split we No fee is require If water right(s) are leas If water right(s) are leas IRS Form W-9. Signature: Signature of new	ove (if necessations for further distance right. The sed for pendings and to the Wassed to the Wasse	ery to clarify division of er explanation): g adjudication claims. ter Supply Bank AND the ter Supply Bank, the independent of the supply Bank and th	water rights or comp	se and point of olex property descriptions, a Lessor Design	diversion for each water righ triptions). gnation form is required.
	Filing fee (see instructi \$25 per undivide \$100 per split we No fee is require If water right(s) are leas If water right(s) are leas IRS Form W-9. Signature: Signature:	ove (if necessations for further distance right. In the distance of the water right and for pending and to the Water to t	ery to clarify division of er explanation): g adjudication claims. ter Supply Bank AND the ter Supply Bank, the independent of the control o	water rights or comp here are multiple owner lividual owner or desi owner.	se and point of olex property descriptions, a Lessor Design	gnation for each water righteriptions). gnation form is required. It complete, sign and submit at the submit at t
	Filing fee (see instructi	ove (if necessations for further distance right. In the distance of the water right. In the distance of the water right. In the distance of the water right. In the water rig	ery to clarify division of er explanation): g adjudication claims. ter Supply Bank AND the ter Supply Bank, the independent of the terms of the te	water rights or comp here are multiple owner lividual owner or desi Owner e, if applicable e, if applicable	se and point of alex property describes, a Lessor Designated lessor must	tiversion for each water right priptions). gnation form is required. It complete, sign and submit an
or.	Signature: Filing fee (see instructi \$25 per undivide \$100 per split we No fee is require If water right(s) are leas IRS Form W-9. Signature: Signature of new Signature of new Signature of new	ove (if necessations for further distance right. It is a for pending and to the Wassed	ery to clarify division of er explanation): g adjudication claims. ter Supply Bank AND the ter Supply Bank, the independent of the supply Bank and the supply Bank a	water rights or complete are multiple owner lividual owner or desi	se and point of elex property descriptions, a Lessor Designated lessor must 436	gnation form is required. It complete, sign and submit an 7-6-200 Date
or.	Filing fee (see instructi	ove (if necessations for further distributed water right. and for pending seed to the Wassed to the	ery to clarify division of er explanation): g adjudication claims. ter Supply Bank AND the industry and the supply Bank, the industry and the supply Bank and the supply Bank, the industry and the supply Bank and the supply B	water rights or comp here are multiple owner lividual owner or desi Owner e, if applicable e, if applicable	se and point of alex property descriptions, a Lessor Designated lessor must be seen as a seen as	gnation for each water righteriptions). gnation form is required. It complete, sign and submit at the submit at t

NOV 0 2 2020 DEPARTMENT OF WATER RESOURCES

WARRANTY DEED

20580

For Value Received.

JOEL D BURNETT AND CONNIE J BURNETT, HUSBAND AND WIFE

the Grantors do hereby grant, bargain, sell, convey and warrant unto

JASON M DAVIS, A SINGLE MAN

the Grantee whose current address is: 690 South 3rd West, Mountain Home, ID 83647

the following described real property in Elmore County, State of Idaho more particularly described as follows, to-wit:

Township 3 South, Range 6 East, Boise Meridian, Elmore County, Idaho

Section 1: W1/2S1/2N1/2SE1/4SE1/4

TO HAVE AND TO HOLD the said premises, with their appurtenances unto the said Grantee, his heirs and assigns forever. And the said Grantors do hereby covenant to and with the said Grantee, that they are the owners in fee simple of said premises; that said premises are free from all encumbrances, EXCEPT those to which this conveyance is expressly made subject and those made, suffered or done by the Grantee(s); and subject to reservations, restrictions, dedications, easements, rights of way and agreements, (if any) of record, and general taxes and assessments, (including irrigation and utility assessments, if any) for the current year, which are not yet due and payable, and that they will warrant and defend the same from all lawful claims whatsoever, except those of record.

Date: June 29, 2020

State of Idaho County of Elmore

On this 2nd day of July, 2020, before me, the undersigned, a Notary Public, in and for said State, personally appeared JOEL D BURNETT AND CONNIE J BURNETT, known to me, and/or identified to me on the basis of satisfactory evidence, to be the persons whose names are subscribed to the within instrument and acknowledged to me that they executed the same.

WITNESS MY HAND AND OFFICIAL SEAL

Notary Public

Notary Public Residing at: min blom Commission Expires: ,5-26-

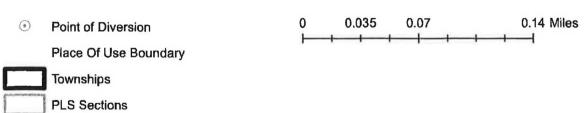
State of Idaho Department of Water Resources

Water Right 61-12138

IRRIGATION

The map depicts the place of use for the water use listed above and point(s) of diversion of this right as currently derived from interpretations of the paper records and is used solely for illustrative purposes. Discrepancies between the computer representation and the permanent document file will be resolved in favor of the actual water right documents in the water right file.








Quarter Quarters

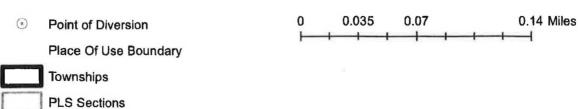
State of Idaho Department of Water Resources

Water Right 61-12138

STOCKWATER

The map depicts the place of use for the water use listed above and point(s) of diversion of this right as currently derived from interpretations of the paper records and is used solely for illustrative purposes. Discrepancies between the computer representation and the permanent document file will be resolved in favor of the actual water right documents in the water right file.







Quarter Quarters



State of Idaho DEPARTMENT OF WATER RESOURCES

322 E FRONT ST STE 648 PO BOX 83720 • BOISE, ID 83720-0098

Phone: (208)287-4800 • Fax: (208)287-6700 • Website: www.idwr.idaho.gov

Gary Spackman Director

November 03, 2020

JASON M DAVIS 690 S 3RD W MOUNTAIN HOME ID 83647-3407

Re: Change in Ownership for Water Right No(s): 61-12138

Dear Water Right Holder(s):

The Department of Water Resources (Department) acknowledges the receipt of correspondence changing ownership of the above referenced water right(s) to you. The Department has modified its records and has enclosed a computer-generated report for you.

Updating the ownership record for a water right does not reconfirm the validity of the right. When processing a Notice of Change in Water Right Ownership, the Department does not review the history of water use to determine if the right has been forfeited or deliberately abandoned through five years or more of non-use. To read more about water right forfeiture, including how to protect a water right from forfeiture, please see Idaho Code §§ 42-222 and 42-223.

Please note, water right owners are required to report any change of water right ownership and any change of mailing address to the Department within 120 days of the change. Reporting forms are available from any office of the Department, or from the Department's website.

If you have any questions concerning the enclosed information, please contact me at (208) 287-4942.

Sincerely.

Technical Records Specialist 2

Enclosure(s)

c: Water District No. 161