Page 1 of 6

# STATE OF IDAHO DEPARTMENT OF WATER RESOURCES

#### TRANSFER OF WATER RIGHT TRANSFER NO. 84332

This is to certify that:

MICKELSEN PROPERTIES LLC

**PO BOX 438** 

RIGBY, ID 83442-0438

has requested a change to the water right(s) listed below. This change in water right(s) is authorized pursuant to the provisions of Section 42-222, Idaho Code. A summary of the changes is also listed below. The authorized change for each affected water right, including conditions of approval, is shown on the following pages of this document.

# Summary of Water Rights Before the Proposed Changes

Water Right	Origin/Basis	Priority Date	Diversion Rate	<u>Diversion</u> <u>Volume</u>	Acre Limit	<u>Total</u> <u>Acres</u>	Source
31-11975	WR/DECREED	4/1/1980	0.680 cfs	144.9 af	48.3	48.3	GROUND WATER
31-12028	WR/DECREED	6/8/1970	4.480 cfs	877.8 af	N/A	250.8	GROUND WATER

#### Purpose of Transfer (Changes Proposed)

Current Number	Split	POD	POU	Add POD	Period of Use	Nature of Use
31-11975	YES	YES	YES	NO	NO	NO
31-12028	NO	NO	YES	NO	NO	NO

# Summary Of Water Rights After the Approved Change

Existing Right 31-11975	(Changed Portion) 31-12485	Transfer Rate 0.380 cfs	Transfer Volume 81.0 af	Acre Limit 27.0	Total Acres 277.8	New No. (remaining portion) 31-11975	Remaining Rate	Remaining Volume 63.9 af	Acre Limit N/A	Remaining Total Acres
31-12028	31-12028	4.480 cfs	877.8 af	250.8	277.8	N/A	N/A	N/A	N/A	21.3 N/A
COMBINED	TOTALS	4.480 cfs	958.8 af	277.8	277.8		N/A	N/A	N/A	N/A

This water right(s) is subject to all prior water rights and shall be administered in accordance with Idaho law and applicable rules of the Department of Water Resources. Detailed Water Right Description(s) attached.

Dated this 30th day of October 202

Regional Marager

Support Data In File #31-11975

## As Modified by Transfer No. 84332

In accordance with the approval of Transfer No. 84332, Water Right No. 31-11975 is now described as follows:

Right Holder:

MICKELSEN PROPERTIES LLC

**PO BOX 438** 

RIGBY, ID 83442-0438

**Priority Date:** 

4/1/1980

Source:

**GROUND WATER** 

**BENEFICIAL USE** 

IRRIGATION

**From** 04/01

To to 10/31 **Diversion Rate** 

0.300 cfs

0.300 cfs

**Diversion Volume** 

63.9 af

63.9 af

#### LOCATION OF POINT(S) OF DIVERSION

GROUND WATER

SWNENW

Sec 23 Twp 08N Rge 37E FREMONT County

#### PLACE OF USE: IRRIGATION

C=					E		NW				SW					Ĺ			
Twp	Rng	Sec	NE	NW	SW	SE	NE	NW	SW	SE	NE	NW	SW	SE	NE	NW	SW	SE	Totals
08N	37E	22				3.8				17905		-05	Te V		0.4				12
D8N	37E	23							13.9	10.10		3.2			0.7			_	17.4

POU Total Acres:

21.3

#### **CONDITIONS OF APPROVAL**

- 1. This right is for an enlargement of 21.3 acres within the place of use described for this right.
- 2. Right Nos. 31-7229 and 31-11975 are limited to a total combined diversion rate of 1.72 cfs.
- 3. Right No. 31-7229 is also diverted through point of diversion described above.
- 4. This water right is subordinate to all water rights with a priority date earlier than April 12, 1994, that are not decreed as enlargements pursuant to Section 42-1426, Idaho Code. As between water rights decreed as enlargements pursuant to Section 42-1426, Idaho Code, the earlier priority right is the superior right.
- 5. This right is based upon an enlargement of Right No. 31-7229 pursuant to Section 42-1426, Idaho Code.
- This partial decree is subject to such general provisions necessary for the definition of the rights or
  for the efficient administration of the water rights as may be ultimately determined by the Court at a
  point in time no later than the entry of a final unified decree. Section 42-1412(6), Idaho Code.

## As Modified by Transfer No. 84332

In accordance with the approval of Transfer No. 84332, Water Right No. 31-12485 is now described as follows:

Right Holder:

MICKELSEN PROPERTIES LLC

**PO BOX 438** 

RIGBY, ID 83442-0438

**Priority Date:** 

4/1/1980

Source:

GROUND WATER

BENEFICIAL USE

From **IRRIGATION** 04/01

**Diversion Rate** 0.380 cfs

0.380 cfs

**Diversion Volume** 81.0 af

81.0 af

#### LOCATION OF POINT(S) OF DIVERSION

**GROUND WATER** 

SESENW

Sec 31 Twp 08N Rge 37E FREMONT County

To

10/31

#### PLACE OF USE: IRRIGATION

				N	ΙE		NW			SW					ĺ				
Twp	Rng	Sec	NE	NW	SW	SE	NE	NW	SW	SE	NE	NW	SW	SE	NE	NW	SW	SE	Totals
07N	37E	6		1.9			0.8					- dist	g/ 6						2.7
				L 2			L3					NAME OF							
08N	37E	31	1.3	35.0	35,0	1.3	27.0		-1-7	27.0	33.0	-		32.0	3.5	39.0	38.0	3.0	275.1

Right Acre Limit:

27.0

POU Total Acres:

277.8

#### CONDITIONS OF APPROVAL

- 1. This right is for an enlargement of 27 acres within the place of use described for this right.
- Rights 31-12028 and 31-12485 when combined shall not exceed a total diversion rate of 4.48 cfs and the irrigation of 277.8 acres.
- This right is based upon an enlargement of Right No. 31-12028 pursuant to Section 42-1426, Idaho Code.
- 4. This water right is subordinate to all water rights with a priority date earlier than April 12, 1994, that are not decreed as enlargements pursuant to Section 42-1426, Idaho Code. As between water rights decreed as enlargements pursuant to Section 42-1426, Idaho Code, the earlier priority right is the superior right.
- Use of water under this right may be regulated by a watermaster with responsibility for the distribution of water among appropriators within a water district. At the time of this approval, this water right is within State Water District No. 110.

## As Modified by Transfer No. 84332

#### CONDITIONS OF APPROVAL

- 6. Prior to the diversion and use of water under Transfer approval 84332 the right holder shall install and maintain acceptable measuring device(s) at the authorized point(s) of diversion in accordance with Department specifications, or shall obtain an approved variance from the Department to determine the amount of water diverted from power records or to maintain an existing measuring device.
- 7. Upon specific notification of the Department, the right holder shall install and maintain data loggers to record water usage information at the authorized point(s) of diversion in accordance with Department specifications.
- 8. This right when combined with all other rights shall provide no more than 0.02 cfs per acre nor more than 3.5 afa per acre at the field headgate for irrigation of the place of use.
- 9. The right holder shall accomplish the change authorized by this transfer within one year of the date of this approval.
- 10. Failure of the right holder to comply with the conditions of this transfer is cause for the Director to rescind approval of the transfer.
- 11. Pursuant to Idaho Code § 42-1412(6), this water right is subject to such general provisions necessary for the definition of the rights or for the efficient administration of water rights as determined by the Snake River Basin Adjudication court in the final unified decree entered 08/26/2014.

#### As Modified by Transfer No. 84332

In accordance with the approval of Transfer No. 84332, Water Right No. 31-12028 is now described as follows:

Right Holder:

MICKELSEN PROPERTIES LLC

PO BOX 438

RIGBY, ID 83442-0438

**Priority Date:** 

6/8/1970

Source:

**GROUND WATER** 

**BENEFICIAL USE** 

IRRIGATION

From 04/15

To to 11/15 Diversion Rate

4.480 cfs

4.480 cfs

**Diversion Volume** 

877.8 af

877.8 af

#### LOCATION OF POINT(S) OF DIVERSION

GROUND WATER

SESENW

Sec 31 Twp 08N Rge 37E FREMONT County

#### PLACE OF USE: IRRIGATION

			N	IE .		NW				SW								
Rng	Sec	NE	NW	SW	SE	NE	NW	SW	SE	NE	NW	SW	SE	NE	NW	SW	SE	Totals
37E	6		1.9			0.8		AND	KOUL:			1						2.7
			L 2			L 3		150	150	160								
37E	31	1.3	35.0	35.0	1.3	27.0	BU	TO ST	27.0	33.0		Maria A	32.0	3.5	39.0	38.0	3.0	275.1
	37E	37E 6	37E 31 13	Rng         Sec         NE         NW           37E         6         1.9           L 2         2	37E 6 1.9 L 2	Rng         Sec         NE         NW         SW         SE           37E         6         1.9         L2         L2	Rng         Sec         NE         NW         SW         SE         NE           37E         6         1.9         0.8         0.8           L 2         L 3         L 3	Rng         Sec         NE         NW         SW         SE         NE         NW           37E         6         1.9         0.8         0.8         1.3	Rng         Sec         NE         NW         SW         SE         NE         NW         SW           37E         6         1.9         0.8         <	Rng         Sec         NE         NW         SW         SE         NE         NW         SW         SE           37E         6         1.9         0.8 <t< td=""><td>Rng         Sec         NE         NW         SW         SE         NE         NW         SW         SE         NE           37E         6         1.9         0.8         W         SE         NE           L 2         L 3         L 3         W         SE         NE</td><td>Rng         Sec         NE         NW         SW         SE         NE         NW         SW         SE         NE         NW           37E         6         1.9         0.8         0.8         E         NE         NW           4         L 2         L 3         L 3         E         NE         NW</td><td>Rng         Sec         NE         NW         SW         SE         NE         NW         SW         SE         NE         NW         SW           37E         6         1.9         0.8         W</td><td>Rng         Sec         NE         NW         SW         SE         NE         NW         SW         SE         NE         NW         SW         SE           37E         6         1.9         0.8         0.</td><td>Rng         Sec         NE         NW         SW         SE         NE         NW         SW         SE         NE         NW         SW         SE         NE         NW         SW         SE         NE           37E         6         1.9         0.8<td>Rng         Sec         NE         NW         SW         SE         NW         SW         SE         N</td><td>Rng         Sec         NE         NW         SW         SE         NE         NW         SW         SE         NE         NW         SW         SE         NE         NW         SW         SE         NE         NW         SW         SW         SE         NE         NW         SW         SW         SE         NE         NW         SW         S</td><td>Rng         Sec         NE         NW         SW         SE           37E         6         1.9         0.8         -         <t< td=""></t<></td></td></t<>	Rng         Sec         NE         NW         SW         SE         NE         NW         SW         SE         NE           37E         6         1.9         0.8         W         SE         NE           L 2         L 3         L 3         W         SE         NE	Rng         Sec         NE         NW         SW         SE         NE         NW         SW         SE         NE         NW           37E         6         1.9         0.8         0.8         E         NE         NW           4         L 2         L 3         L 3         E         NE         NW	Rng         Sec         NE         NW         SW         SE         NE         NW         SW         SE         NE         NW         SW           37E         6         1.9         0.8         W	Rng         Sec         NE         NW         SW         SE         NE         NW         SW         SE         NE         NW         SW         SE           37E         6         1.9         0.8         0.	Rng         Sec         NE         NW         SW         SE         NE         NW         SW         SE         NE         NW         SW         SE         NE         NW         SW         SE         NE           37E         6         1.9         0.8 <td>Rng         Sec         NE         NW         SW         SE         NW         SW         SE         N</td> <td>Rng         Sec         NE         NW         SW         SE         NE         NW         SW         SE         NE         NW         SW         SE         NE         NW         SW         SE         NE         NW         SW         SW         SE         NE         NW         SW         SW         SE         NE         NW         SW         S</td> <td>Rng         Sec         NE         NW         SW         SE           37E         6         1.9         0.8         -         <t< td=""></t<></td>	Rng         Sec         NE         NW         SW         SE         NW         SW         SE         N	Rng         Sec         NE         NW         SW         SE         NE         NW         SW         SE         NE         NW         SW         SE         NE         NW         SW         SE         NE         NW         SW         SW         SE         NE         NW         SW         SW         SE         NE         NW         SW         S	Rng         Sec         NE         NW         SW         SE           37E         6         1.9         0.8         - <t< td=""></t<>

Right Acre Limit:

250.8

POU Total Acres:

277.8

#### CONDITIONS OF APPROVAL

- 1. This right is limited to the irrigation of 250.8 acres within the authorized place of use in a single irrigation season.
- 2. Rights 31-12028 and 31-12485 when combined shall not exceed a total diversion rate of 4.48 cfs and the irrigation of 277.8 acres.
- 3. The period of use for the irrigation described in this approval may be extended to a beginning date of 4/1 provided that beneficial use of the water can be shown and other elements of the right are not exceeded. The use of water before 4/15 and is subordinate to all water rights having no subordinated early or late irrigation use and a priority date earlier than 2/22/2002
- 4. Use of water under this right may be regulated by a watermaster with responsibility for the distribution of water among appropriators within a water district. At the time of this approval, this water right is within State Water District No. 110.


#### As Modified by Transfer No. 84332

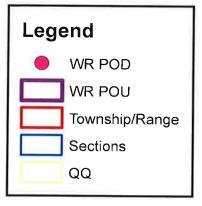
#### **CONDITIONS OF APPROVAL**

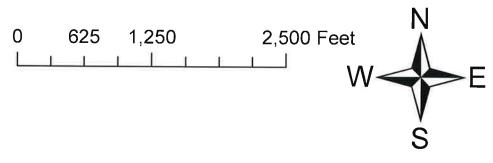
- 5. Prior to the diversion and use of water under Transfer approval 84332 the right holder shall install and maintain acceptable measuring device(s) at the authorized point(s) of diversion in accordance with Department specifications, or shall obtain an approved variance from the Department to determine the amount of water diverted from power records or to maintain an existing measuring device.
- 6. Upon specific notification of the Department, the right holder shall install and maintain data loggers to record water usage information at the authorized point(s) of diversion in accordance with Department specifications.
- 7. This right when combined with all other rights shall provide no more than 0.02 cfs per acre nor more than 3.5 afa per acre at the field headgate for irrigation of the place of use.
- 8. The right holder shall accomplish the change authorized by this transfer within one year of the date of this approval.
- 9. Failure of the right holder to comply with the conditions of this transfer is cause for the Director to rescind approval of the transfer.
- 10. Pursuant to Section 42-1412(6), Idaho Code, this water right is subject to such general provisions necessary for the definition of the rights or for the efficient administration of water rights as may be determined by the Snake River Basin Adjudication court at a point in time no later than the entry of the final unified decree.

# Attachment to Transfer Approval 84332

This map depicts the place of use boundary at the time of this transfer approval and is attached to the approval document solely for illustrative purposes.







Date: 10/30/2020



# State of Idaho DEPARTMENT OF WATER RESOURCES

Eastern Region • 900 N Skyline Drive, Suite A • Idaho Falls ID 83402-1718

Phone: (208) 525-7161 • Fax: (208) 525-7177

Website: idwr.idaho.gov • Email: easterninfo@idwr.idaho.gov

BRAD LITTLE Governor

GARY SPACKMAN
Director

October 30, 2020

MICKELSEN PROPERTIES LLC PO BOX 438 RIGBY ID 83442-0438

Re: Transfer No: 84332

Water Right No(s).: 31-11975, 31-12028

#### **Transfer Approval Notice**

Dear Water Right Holder:

The Department of Water Resources has issued the enclosed approved Transfer of Water Right(s). Please be sure to thoroughly review the conditions of approval and remarks listed on the approval document.

The Transfer of Water Right(s) is a PRELIMINARY ORDER issued by the Department pursuant to section 67-5243, Idaho Code. It can and will become a final order without further action by the Department unless the APPLICANT petitions for reconsideration or files an exception and/or brief within fourteen (14) days of the service date as described in the enclosed information sheet.

ANY PERSON aggrieved by any decision, determination, order or action of the Department and who has not previously been afforded an opportunity for a hearing on the matter may request a hearing pursuant to section 42-1701A(3), Idaho Code. A written petition contesting the action of the Department and requesting a hearing shall be filed within fifteen (15) days after receipt of the denial or conditional approval.

If the transfer approval includes a condition requiring measuring and recording devices, such devices shall comply with specifications established by the

Department. Detailed specifications are available on the Department's home page on the Internet, or you can request a copy by contacting any office of the Department. Please be sure to thoroughly review the specifications to avoid unnecessary costs for reinstallation or modification due to non-conforming or improperly installed devices.

Please note that water right owners are required to report any change of water right ownership and/or mailing address to the Department within 120 days of the change. Failure to report these changes could result in a \$100 late filing fee. Contact any office of the Department or visit the Department's homepage on the Internet to obtain the proper forms and instructions.

If you have any questions, please contact me at (208) 525-7161.

Sincerely,

Christina Henman

**Administrative Assistant** 

Enclosure

CC:

RABO AGRIFINANCE LLC ATTN: TANYA BYONTE

14767 NORTH OUTER 40 RD STE 400

CHESTERFIELD MO 63017-2003

#### **CERTIFICATE OF SERVICE**

I hereby certify that on October 30, 2020 I mailed a true and correct copy, postage prepaid, of the foregoing PRELIMINARY ORDER (Approved Transfer) to the person(s) listed below:

Re: Transfer No.: 84332

Water Right No(s).: 31-11975, 31-12028

MICKELSEN PROPERTIES LLC PO BOX 438 RIGBY ID 83442-0438

RABO AGRIFINANCE LLC ATTN: TANYA BYONTE 14767 NORTH OUTER 40 RD STE 400 CHESTERFIELD MO 63017-2003

Christina Henman
Administrative Assistant

# EXPLANATORY INFORMATION TO ACCOMPANY A PRELIMINARY ORDER

(To be used in connection with actions when a hearing was **not** held)

(Required by Rule of Procedure 730.02)

The accompanying order or approved document is a "Preliminary Order" issued by the department pursuant to section 67-5243, Idaho Code. It can and will become a final order without further action of the Department of Water Resources ("department") unless a party petitions for reconsideration, files an exception and brief, or requests a hearing as further described below:

# PETITION FOR RECONSIDERATION

Any party may file a petition for reconsideration of a preliminary order with the department within fourteen (14) days of the service date of this order. **Note: the petition must be received by the department within this fourteen (14) day period.** The department will act on a petition for reconsideration within twenty-one (21) days of its receipt, or the petition will be considered denied by operation of law. See Section 67-5243(3) Idaho Code.

#### **EXCEPTIONS AND BRIEFS**

Within fourteen (14) days after: (a) the service date of a preliminary order, (b) the service date of a denial of a petition for reconsideration from this preliminary order, or (c) the failure within twenty-one (21) days to grant or deny a petition for reconsideration from this preliminary order, any party may in writing support or take exceptions to any part of a preliminary order and may file briefs in support of the party's position on any issue in the proceeding with the Director. Otherwise, this preliminary order will become a final order of the agency.

# REQUEST FOR HEARING

Unless a right to a hearing before the Department or the Water Resource Board is otherwise provided by statute, any person aggrieved by any final decision, determination, order or action of the Director of the Department and who has not previously been afforded an opportunity for a hearing on the matter may request a hearing pursuant to section 42-1701A(3), Idaho Code. A written petition contesting the action of the Director and requesting a hearing shall be filed within fifteen (15) days after receipt of the denial or conditional approval.

#### **ORAL ARGUMENT**

If the Director grants a petition to review the preliminary order, the Director shall allow all parties an opportunity to file briefs in support of or taking exceptions to the preliminary order and may schedule oral argument in the matter before issuing a final order. If oral arguments are to be heard, the Director will within a reasonable time period notify each party of the place, date and hour for the argument of the case. Unless the Director orders otherwise, all oral arguments will be heard in Boise, Idaho.

#### CERTIFICATE OF SERVICE

All exceptions, briefs, requests for oral argument and any other matters filed with the Director in connection with the preliminary order shall be served on all other parties to the proceedings in accordance with IDAPA Rules 37.01.01302 and 37.01.01303 (Rules of Procedure 302 and 303).

## FINAL ORDER

The Director will issue a final order within fifty-six (56) days of receipt of the written briefs, oral argument or response to briefs, whichever is later, unless waived by the parties or for good cause shown. The Director may remand the matter for further evidentiary hearings if further factual development of the record is necessary before issuing a final order. The department will serve a copy of the final order on all parties of record.

Section 67-5246(5), Idaho Code, provides as follows:

Unless a different date is stated in a final order, the order is effective fourteen (14) days after its service date if a party has not filed a petition for reconsideration. If a party has filed a petition for reconsideration with the agency head, the final order becomes effective when:

- (a) The petition for reconsideration is disposed of; or
- (b) The petition is deemed denied because the agency head did not dispose of the petition within twenty-one (21) days.

# APPEAL OF FINAL ORDER TO DISTRICT COURT

Pursuant to sections 67-5270 and 67-5272, Idaho Code, if this preliminary order becomes final, any party aggrieved by the final order or orders previously issued in this case may appeal the final order and all previously issued orders in this case to district court by filing a petition in the district court of the county in which:

- i. A hearing was held,
- ii. The final agency action was taken,
- iii. The party seeking review of the order resides, or
- iv. The real property or personal property that was the subject of the agency action is located.

The appeal must be filed within twenty-eight (28) days of this preliminary order becoming final. See section 67-5273, Idaho Code. The filing of an appeal to district court does not itself stay the effectiveness or enforcement of the order under appeal.