DEPARTMENT OF

WATER SUPPLY BANK LEASE CONTRACT No. WYEASESOURCES

This Lease Contract ("Lease") is between the Idaho Water Resource Board ("Board"), and

LESSOR:

DARRIN TEETER

153 N 4663 E

RIGBY, ID 83442

RECITALS

- 1. The Board is authorized under chapter 17, title 42, Idaho Code to operate a water supply bank and to contract with lessors to act as an intermediary in facilitating the rental of water.
- 2. The Lessor has filed a completed application to lease water rights described below into the Water Supply Bank on forms supplied by the Idaho Department of Water Resources and received by the Department on October 13, 2020.
- 3. The Director of the Idaho Department of Water Resources has reviewed the application for compliance with the Water Supply Bank rules and has approved the Lease subject to conditions listed below.

NOW, THEREFORE, in consideration of the mutual covenants and contracts herein contained, and other good and valuable consideration, the receipt of which is hereby acknowledged, the parties hereto agree as follows:

1. WATER RIGHTS: The Lessor shall lease and the Board shall accept into the Bank the Applicant's water rights described as follows:

Summary of Water Rights or Portions Leased to the Bank

Water Right No.	Priority Date	Source	Diversion Rate (CFS)	Diversion Volume (AF)	Acres (AC)
22-13916	10/31/1977	GROUND WATER	0.66	98.4	32.8
Lease Total	S		0.66	98.4	32.8

2. **COMPENSATION**: The Lessor shall accept and the Board shall pay compensation determined by the amount of water rented under the following rental rate during such times as the water is rented from the Bank over the term of this Lease.

Minimum Payment Acceptable: Current Rental Rate

- 3. TERM OF LEASE: The term of this lease shall be January 1, 2021 to December 31, 2025. This Lease shall bind the parties and take effect when both parties have signed it.
- 4. WATER SUPPLY BANK CONDITIONS OF ACCEPTANCE: The Lessor shall abide by all terms and conditions contained in the Water Supply Bank Conditions of Acceptance, attached hereto as "Attachment A" and incorporated herein by this reference.

WATER SUPPLY BANK LEASE CONTRACT No. 1245

- 5. CHANGE OF WATER RIGHT: This lease specifies water right elements including but not limited to: diversion rates; diversion volumes; number of acres authorized to be irrigated; places of use; points of diversion; beneficial uses; and seasons of use. During the term of this lease, if a water right is administratively changed due to a water right split and renumbering, this lease may be reduced by an equal amount to reflect the water right elements as legally defined under the water right. If a lease contract cannot be reduced sufficient to reflect the legal definition of a water right as amended through a water right split and/or water right transfer, the Board may release the water right from the Water Supply Bank.
- 6. ASSIGNMENT OF CONTRACT: This lease is between the Board and the Lessor, who is the recognized owner or designated representative of the recognized owners of water rights described herein. Should ownership of any part of a water right herein described change during the term of this lease, either through a water right split, a water right transfer, sale of property to which the water right is appurtenant, or through any other recognized water right reassignment, the lease benefits and obligations to the conditions of acceptance for any such water rights will be assigned to the new owners.
- 7. **DUPLICATE ORIGINAL**: This Lease is executed in duplicate. Each of the documents with an original signature of each party shall be an original.

WATER SUPPLY BANK LEASE CONTRACT No. 1245

IN WITNESS WHEREOF, the parties have executed this Contract on the date following their respective signatures.

LESSOR: DARRIN TEETER	
153 N 4663 E	
RIGBY, ID 83442	
By Lanis Cetts	
Title Owney	
Date	
IDAHO WATER RESOURCE BOARD	
322 East Front Street	
P.O. Box 83720 Boise, ID 83720-0098	
25.55, 12.55, 25.55	
72 .	
By Tallo	Date 11/16/70
Brian Patton, Acting Administrator	Date
Idaho Water Resource Board	
	6 6
Lease approved by IDWR	Date 11 16 70

WATER SUPPLY BANK LEASE CONTRACT No. 1245

ATTACHMENT A WATER SUPPLY BANK CONDITIONS OF ACCEPTANCE

The water rights or portions thereof leased to the bank are described as follows:

Source and Location of Point(s) of Diversion for Water Right No(s): 22-13916

GROUND WATER SWNENW Sec. 12 Twp 04N Rge 45E TETON County

		Seas	Season of Use		Diversion	Volume	
Water Right	Beneficial Use	From To		Rate (CFS)	(AF)		
22-13916	IRRIGATION	04/01	to	11/01	0.66 cfs	98.4 AF	
			0,	Totals:	0.66 cfs	98.4 AF	

PLACES OF USE TO BE IDLED UNDER THIS LEASE: IRRIGATION

Twp Rng Sec		Sac	Sec NE			NW		SW		SE			1						
TWP	Titing	060	NE	NW	SW	SE	NE	NW	SW	SE	NE	NW	SW	SE	NE	NW	SW	SE	Totals
04N	45E	12					20.0		5.0	7.8									32.8

Total Acres: 32.8

ADDITIONAL CONDITIONS OF ACCEPTANCE

- 1. The water rights referenced above will be rented from the bank at the current rental rate.
- 2. There is no rental payment to the lessor of the water right if the right or a part thereof is not rented from the bank.
- 3. While a right is in the bank, the lessor may <u>not</u> use the right without approval of the Department even if the right is not rented from the bank. Any violation of the terms of this lease may result in enforcement procedures pursuant to Idaho Code § 42-351 for illegal diversion and use of water and may include civil penalties pursuant to Idaho Code § 42-1701B.
- 4. A right accepted into the bank stays in the bank until the Board releases it, or the lease term expires. A right may be released from the bank upon request, provided the Board approves the release. Unless approved by the Department, leased rights may not be immediately available for release.
- 5. While a water right is in the bank, forfeiture provisions are stayed pursuant to Idaho Code § 42-223(5).
- 6. Rental of water under this right is subject to the limitations and conditions of approval of the water right.
- 7. Failure of the right holder to comply with the conditions of acceptance is cause for the Director to rescind acceptance of the lease.
- 8. Acceptance of a right into the bank does not, in itself, confirm the validity of the right or any elements of the water right, or improve the status of the right including the notion of resumption of use. It does not preclude the opportunity for review of the validity of this water right in any other Department application process.

WATER SUPPLY BANK LEASE CONTRACT No. 1245

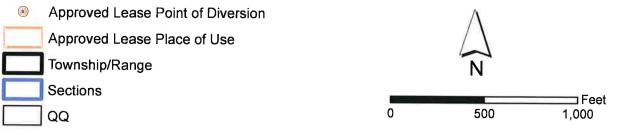
- In accordance with Idaho Code § 42-248 and § 42-1409(6), all owners of water rights are required to notify the Department of any changes in mailing address or change in ownership of all or part of a water right. Notice must be provided within 120 days of the change.
- 10. If a water right leased into the Water Supply Bank is sold or conveyed during the lease term, and if the leased right was rented, the rental proceeds will be disbursed in the following manner regardless of any arrangements between the buyer(s) and seller(s) to the contrary:
 - a. Rental payments will go to the lessor(s) of record at the beginning of the rental season, even if the Department processes a Notice of Change in Water Right Ownership during the rental season.
 - b. New lessor(s) of record will receive payment for any subsequent rental seasons.
- 11. The water right(s) is leased to the bank subject to all prior water rights and shall be administered in accordance with Idaho law and applicable rules of the Department of Water Resources.
- 12. Use of this right is combined with water from Garden Water Company.
- 13. Rental of this water right can only occur on lands covered by shares in Garden Water Company.

Idaho Water Resource Board Water Supply Bank Lease Contract No. 1245

22-13916 Effective until December 31, 2025

This map depicts the **place of use to be idled** pursuant to the lease contract and is attached to the contract solely for illustrative purposes.





RECEIVED

OCT 13 2020

APPLICATION TO SELL OR LEASE A WATER RIGHT TO THE WATER SUPPLY BANK

DEF	PARTI	4EN	TC	F
WATE Desig	RRE	SOL	JRC	ES

WATER RESOURCES Designated Applicant	Darrin Teeter	Water Right No.	22-13916
	(Select one owner – see item 1A on the application)		(One water right per application)
s this application bein	σ submitted with a rental annlication as a lease/rental no	ekogo?	Vac IV No I

This application must be prepared in accordance with the minimum requirement checklist below. Use this checklist to ensure all necessary documentation has been provided. This checklist is part of the lease application and must be included with the lease

application. Applications that do not meet the minimum requirements will not be processed and may be returned or denied.

MIMUMUM REQUIREMENT CHECKLIST All items must be checked as either Attached (Yes) or Not Applicable (N/A) Yes Completed Application to Sell or Lease a Water Right to the Water Supply Bank, Application filing fee of \$250.00 per water right. If you are submitting more than one lease application and the water rights have an overlapping, common place of use, or a common diversion rate or volume, the total fee for all water rights is \$500.00. For places of use, multiple water rights must be used to irrigate the same lands in order to qualify for the joint filing fee. Individual filing fees are required for water rights that share a common permissible place of use but which cover separate acres within the permissible place of use. Confirmation this form has been printed single sided, per requirement of the Water Supply Bank. Attachment N/A Yes W 1A Signatures and contact information for all owners of the water right to be leased or sold on this application. An Internal Revenue Service (IRS) Form W-9 for the Designated Applicant. 1**B** 1C Notice of Change in Water Right Ownership form (accessible from www.idwr.idaho.gov). 1D Contact information for an authorized representative and documentary proof they are authorized to represent the Designated Applicant on this application. If the Designated Applicant is a business, partnership, municipality, organization or association, include documents identifying officers authorized to sign or act on behalf of the entity. 2 V Description of a water right portion offered to the Water Supply Bank. W 3 A map that clearly outlines the specific location where irrigated acres will be dried up, or where a beneficial use of water will be suspended. You have the option of printing a map using the map tool on IDWR's website at: www.idwr.idaho.gov. 4A Written consent from irrigation district or water delivery company. M 4G Evidence demonstrating the water right has not been forfeited pursuant to Section 42-222(2), Idaho Code. **Department Use Only** Received By: Fee Amount \$ Date Received: 10.13.2020 W-9 received? Yes 🗹 No 🔲 (Route W-9 to Fiscal) Name on W-9:



APPLICATION TO SELL OR LEASE A WATER RIGHT

(Continued)

1. CONTACT INFORMATION

A.	This application must be completed by a Designated Applican to the Water Supply Bank. If there are additional current own to represent them on this application by completing and signing	ers, those individuals mus g Attachment 1A of this ap	t authorize the Des	signated Applicant
	Designated Applicant <u>Darrin</u> Teeter			
	Mailing Address 153 N 4663 E F Email Address 4+3 mark & hotmail. con	Rigby	D	83442
	Street	City	State	Zip Code
	The Designated Applicant is the sole owner of the water rior	ght being sold or leased to	the Water Supply	Bank.
	☐ The Designated Applicant is representing additional water	right holders who have co	ompleted Attachmen	nt IA.
В.	Has the Designated Applicant submitted an IRS Form W-9 to t If no, complete the form and attach to this application (Attachment 11)	his Department within the 3).	last 2 years?	Yes 🗌 No 🗗
C.	Are all applicants on this form listed in IDWR's records as the If no, attach a Notice of Change in Water Right Ownership form along	current owners of the wat g with the required document	er right? ation and fee (Attach	Yes No ment 1C).
D.	Is this application being completed by an authorized representatives, representatives (includes employees of Designated Applicant of their authority to represent the Designated Applicant (Attachment 1)	ompanies) must complete thi	plicant? s section and submit of	Yes No Wood documentary proof
	Name of Representative	Organization		···
	Professional Title F	Email Address		
	Mailing Address	Phone	Number	
	Send all correspondence for this application to the representation	ntative and not to the Desi	gnated Applicant.	
	OR			
	Send original correspondence to the Designated Applicant	and copies to the represen	tative.	
DE	ESCRIPTION OF WATER RIGHT OFFERED TO THE BAN	IV		
	The full water right is being offered to the Bank.	in.		
	OR			
	A part of the water right is being offered to the Bank.			
	If a portion of the water right is being offered, complete Attachment	2.		
84.0	A.D.			

3. MAP

2.

Attach a map of the point(s) of diversion and place(s) of use proposed to be idled by this lease application. Make sure the idled place of use is outlined and annotated with legal land descriptions (Township, Range, Section and Quarter-Quarters) or with GPS coordinates. For irrigation purposes, mark the number of acres you desire to idle. If the water right proposed for lease is located within a permissible place of use (PPU) and portions of the PPU will continue to receive water from non-leased water rights, clearly outline on a map the acres within the PPU that will continue to be irrigated, as well as acres that will be idled during the lease term. Label the map Attachment 3.

APPLICATION TO SELL OR LEASE A WATER RIGHT

(Continued)

4. GENERAL INFORMATION

A.	Is the diversion works or system owned or managed by an irrigation district or water delivery company? Yes No Very If yes, provide written consent from the company, corporation or irrigation district authorizing the proposed sale or lease (Attachment 4A).
	If your water right is delivered through a canal, lateral or ditch operated by a canal company, irrigation district, or similar delivery entity, your lease request must include written consent from the company, district, or similar entity for your removal of water from its system pursuant to Section 42-108, Idaho Code and IDAPA WSB Rule 37.02.03.25.02e.
B.	Please provide a description of the current water diversion and delivery system.
	From any water delivery company.
C.	Describe any other water rights used for the same purpose at the same place of use as the water right being offered to the
	Bank. The Ironwood subdivision holds ownership of the same water rights.
	Water right 22-13916 was split off from the original water right when
	the acreage was converted from farm ground to a subdivision
D.	Are any of the water rights identified in Section 4C stacked with the water right proposed for lease? Yes No Yes
	Stacked water rights are used together to achieve a common beneficial use, such as irrigation of the same lands. Stacked water rights cannot be separated and must be jointly leased to the Water Supply Bank. Stacked water rights qualify for the multiple fee payment of \$500.
E.	Will the present place of use continue to receive water from any other source?
	If yes, explain the relationship between the different water sources and how enlargement of the authorized use will not occur
	if this water right is leased. The Garden / Darby water company provides irrigation water
	to the property. The property is no longer farmed as it is a subdivision
F.	Identify annual volumes and/or rates of water diverted in the last 5 years to accomplish the beneficial use authorized by this
	water right. Annual volumes or rates are unknown. In recent years, migation
	was applied to this property via well water pump system of a pivot. The
	corners of the property was wrighted by hand lines from the Garden/Darby pipe line.
G.	Has any portion of this water right undergone a period of five or more consecutive years of non-use? Yes No
	If yes, describe the circumstances and attach evidence to demonstrate how the water right has not been lost through forfeiture
	(Attachment 4G). See Section 42-223, Idaho Code for exceptions to forfeiture. Your application may be denied if forfeiture
	concerns are not addressed. Water right 22-13916 was used to irrigate approx. 33 acres
	Substantial costs were incurred to do this. No crop was planted as the
	Substantial costs were incurred to do this. No crop was planted as the
	location is an active subdavision.
Н.	Is this water right involved in any other IDWR process, such as an application for transfer or a mitigation plan?
	If yes, describe.

APPLICATION TO SELL OR LEASE A WATER RIGHT

(Continued)

5.	SA	H These in to the	weder rights are for sale, but need water bank until sold.	to be placed
	A.		to the Idaho Water Resource Board (IWRB) for sale	
		If lease, specify the years when the use of w	rater will be suspended: 2021 to 2026 (maximum (Year)	lease period 5 calendar years).
	B.	Show the minimum payment acceptable to the	he seller/lessor. The minimum payment may be show	n as the "current rental rate"
		as established by the IWRB. Include the met Current rentel rate	thod of determining the minimum payment if other th	an the current rental rate.
		9		
I he	hori	y assert that the information contained in ties necessary to offer this water right for s Designated Applicant acknowledges the follow	this application is true to the best of my know ale or lease to the Idaho Water Resource Board.	ledge, and that I have the
		1. Payment to the Designated Applicant is	contingent upon the sale or rental of the water right f	rom the Bank.
			eller/lessor of the water right may not use the water ri	
		3. A water right accepted into the Ban confirmation from the Board or Water S	k stays in the Bank until the Designated Applic supply Bank that the water right has been released from	cant receives written m the Bank.
		4. While a water right is in the Bank, forfe		
		5. Acceptance of a water right into the Bar of the water right.	nk does not, in itself, confirm the validity of the water	r right or any element
4	<u>/</u>	Duris Kank	Darron Teeter	9-28-20
Sign	atur	e of Designated Applicant	Printed Name	Date
Sign	atur	e of Authorized Representative	Printed Name	Date

Mail to:

Idaho Department of Water Resources P.O. Box 83720 Boise, ID 83720-0098

Form 42-1761-1 10/15

RECEIVED

WATER RESOURCES

STATE OF IDAHO WATER RESOURCE BOARD

Remington,
Please review this
application and let me

ATTACHMENT 1A

OCT 13 2020 DEPARTMENT OF

Additional Water Right Holders Party to the Lease Application

Know if you are missing


For the water right on this application, list all owners (individuals or business entities) of the right or the property to which it is appurtenant. All water right holders must sign a Water Supply Bank Lease Application. However, only the Designated Applicant needs to provide a completed IRS Form W-9 (Attachment 1B). All correspondence and any financial payment associated with the rental of this water right will be directed to the Designated Applicant. If additional space is needed to list any other water right holders, attach a second copy of Attachment 1A.

If submitting multiple applications, it is only necessary to complete one Attachment 1A for the group of applications. List each water right below.

* Video footage of the efforts to water the Ironwood subdivision Water Right No(s). Applicant #2 **Designated Applicant** Applicant #3 Name Mailing Address Phone Number **Email Address** As Desig ie Designated Applicant to I authorize the Designated Applicant to **Applicant** lease app pplication on my behalf. submit this application on my behalf. Declaration water rig Signature Applicant #5 Applicant #6 Name Mailing Address Phone Number Email Address **Applicant** I authorize the Designated Applicant to I authorize the Designated Applicant to I authorize the Designated Applicant to Declaration submit this application on my behalf. submit this application on my behalf. submit this application on my behalf. Signature

Attach ment 3a Irrigation Place of Use Authorized Under Water Right 22-13916

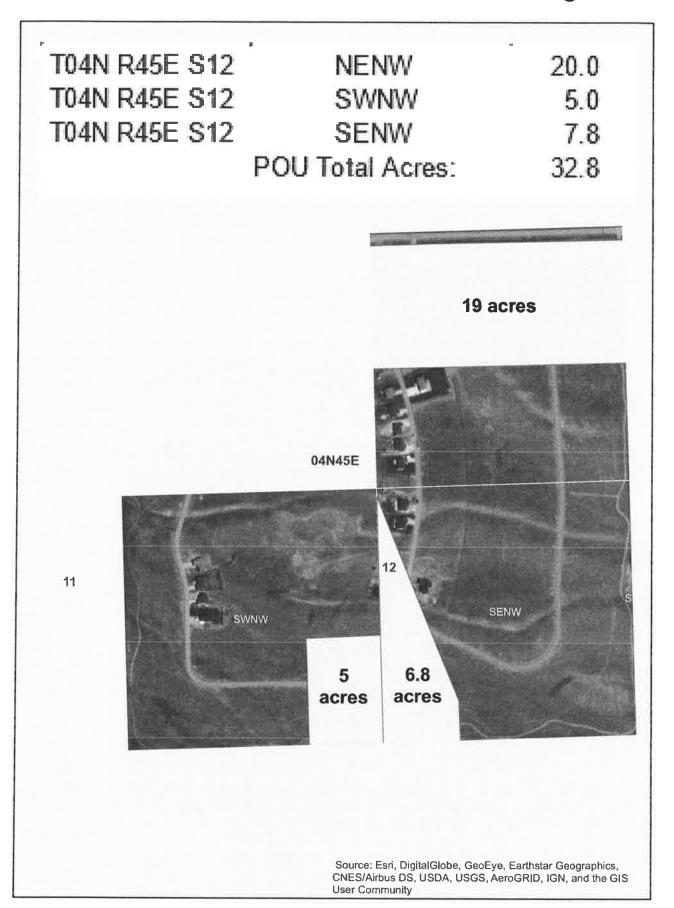
T04N R45E S12 NENW 20.0
T04N R45E S12 SWNW 5.0
T04N R45E S12 SENW 7.8
POU Total Acres: 32.8



11

Source: Esri, DigitalGlobe, GeoEye, Earthstar Geographics, CNES/Airbus DS, USDA, USGS, AeroGRID, IGN, and the GIS User Community

Irrigation Place of Use Authorized Under Water Right 22-13916





State of Idaho

DEPAI MENT OF WATER RESOURCES

322 E Front Street, Suite 648 • PO Box 83720 • Boise ID 83720-0098

Phone: (208) 287-4800 • Fax: (208) 287-6700

Website: idwr.idaho.gov • Email: idwrinfo@idwr.idaho.gov

BRAD LITTLE Governor

GARY SPACKMAN Director

November 17, 2020

DARRIN TEETER 153 N 4663 E RIGBY ID 83422

RE:

WATER SUPPLY BANK LEASE CONTRACTS 1245

FOR WATER RIGHTS 22-13916

Dear Lessor:

Water right 22-13916 will be leased into the Water Supply Bank (Bank) as of January 1, 2021, in accordance with the enclosed executed lease contract. Your water rights, as described on the lease contract, are considered leased into the Bank and should remain <u>unused</u> until they are formally released from the Bank. More information and further restrictions placed on your water rights while leased can be found in conditions of acceptance of the lease contract. Read the conditions of acceptance carefully.

The Department added condition #13 to page 5 of the contract. Your water right may only be rented and used on lands that have shares of Garden Water Company to avoid enlargement of the right.

The rights will automatically be released from the Bank on **December 31**, **2024**, unless the rights are released earlier by the Water Resource Board (Board). On behalf of the Board, the Department of Water Resources (Department) can evaluate an early release of the lease contract upon your request. To release the water rights from the Bank prior to the release date, submit a written request on the Request to Release a Water Right from the Bank form. This form is available on our public website at www.idwr.idaho.gov. Please note your water rights may not be available for immediate release if they have been rented or are being considered for a future rental. Furthermore, it is at the discretion of the Department whether or not a water right can be released early from a lease contract.

If you have questions regarding this matter, please contact this office at bank@idwr.idaho.gov or 208-287-4800.

Sincerely,

for

Water Supply Bank

Jean Hersley

Enclosure: Executed Lease Contract

c: IDWR- Eastern Region

Hersley, Jean

From:

Cefalo, James

Sent:

Wednesday, November 4, 2020 9:03 AM

To:

Hersley, Jean

Subject:

RE: WSB Lease Application 22-13916

Jean,

If water right 22-13916 is accepted into the WSB, the right must be conditioned to only be available for use on land covered by shares in Garden Creek Water Company. Water right 22-13916 and the shares in Garden Creek Water Company represent a combined beneficial use of water (the irrigation of 32.8 acres), regardless of whether the two sources have been comingled in the past. If we allow the ground water to be used on acres without Garden Water Company shares, then the water rights will be enlarged. This question of enlargement is the primary issue in the Duffin case, currently before Judge Wildman. If the WSB is not interested in including a condition on the lease, requiring any renter to have shares in Garden Water Company, then perhaps you should hold off on processing this lease application until Judge Wildman issues a decision in the Duffin case.

James

From: Hersley, Jean

Sent: Tuesday, November 3, 2020 7:33 AM

To: Cefalo, James < James. Cefalo@idwr.idaho.gov>

Subject: WSB Lease Application 22-13916

Please let me know within 7 days if you have any comments or concerns with the attached lease. Thank you.

Jean Hersley Technical Records Specialist II Idaho Dept Water Resources (208) 287-4942



State of Icho DEPAR'I MENT OF WATER RESOURCES

322 E Front Street, Suite 648 • PO Box 83720 • Boise ID 83720-0098

Phone: (208) 287-4800 • Fax: (208) 287-6700

Website: idwr.idaho.gov . Email: idwrinfo@idwr.idaho.gov

BRAD LITTLE
Governor

GARY SPACKMAN Director

November 2, 2020

DARRIN TEETER 153 N 4663 E RIGBY ID 83442

RE: APPLICATION TO LEASE WATER RIGHT 22-13916 TO THE WATER SUPPLY BANK CONTRACT 1245

****TIME SENSITIVE RESPONSE REQUIRED***

Dear Applicant:

The Department of Water Resources has completed its review of your application to lease the above-mentioned water right to the Water Supply Bank. I have enclosed two original Water Supply Bank Lease Contracts for your review and signature. Please sign and return ALL Lease Contracts within 14 days. Upon signature and return of the contracts, the Department will also sign the original contracts and return an executed copy to you. The Lease Contract is not considered final until you and the Department have both signed.

The right will automatically be released from the Bank on **December 31**, **2025**, unless the right is released earlier by the Board, or upon your request. To release the right from the Bank prior to the release date, submit a written request on the <u>Request to Release a Water Right from the Bank</u> form. To propose a new lease period, submit a new <u>Application to Sell or Lease a Water Right to the Water Supply Bank</u> form along with applicable fees to the Department. These forms are available from any IDWR office or from our public website at http://www.idwr.idaho.gov. Please note your right may not be available for immediate release if it has been rented.

Please review the conditions of acceptance listed on the Lease Contract, including #3 which says: "While a right is in the bank, **the lessor may <u>not</u> use the right** without approval of the department even if the right is not rented from the bank. Any violation of the terms of this lease may result in enforcement procedures pursuant to Idaho Code § 42-351 for illegal diversion and use of water and may include civil penalties pursuant to Idaho Code § 42-1701B."

If you have questions regarding this matter, please contact this office at bank@idwr.idaho.gov or 208-287-4800.

Sincerely,

Jean Hersley

for

Water Supply Bank

Enclosures:

Proposed Lease Contracts

Receipt # C109355

Hersley, Jean

From:

Hersley, Jean

Sent:

Tuesday, November 3, 2020 7:33 AM

To:

Cefalo, James

Subject:

WSB Lease Application 22-13916

Attachments:

067576e7-f71e-4f66-9f86-723c6fbc7f53-7A - Report - Lease Contract - Template.docx;


Idled Acres.pdf; Lease Application Review.xls

Please let me know within 7 days if you have any comments or concerns with the attached lease. Thank you,


Jean Hersley Technical Records Specialist II Idaho Dept Water Resources (208) 287-4942

	WATER SUPPLY BANK		Quick To	ols
	Lease Review Checklist		Decreed Year	No Forfeiture Concerns Thru:
	Applicant(s) Name: Darrin Teeter		2011	
		The same of	2012	
	Memo Date: october 30, 2020)	2013	2019
			2014	
	Water Right Number(s): 22-13916	_	2015	2021
	Reviewers Name: Jean			
		Check box		COMMENTS/CONCERNS:
1	Fill out WSB Data Entry Checklist for Leases (Front of File)	х	TOTAL	
			873	
2	Reason for lease of water rights (Brief description of lease proposal in narrative)		T 65-613	
	Portion of right		STREET	
ليــا	All of right	х		
3	Check GWMA/CGWA/ADC and basin 63 areas of concern (note area in comments)		7	
ب		Yes	No	
4	Rentable? (If no explain in comments or narrative)	х		
5	Authority to file			
	Current owner or designated applicant	х		
	SOS Web site checked for business entity			
	Other (explain in comments)			
_				
6	Water Right validity	1	Water and	
-	Decreed/Licensed/Statutory claim date (write in comments section)	(C) (C)	The Mark	2009
	Past irrigation to ensure forfeiture is not an issue if decreed or licensed over 7 years ago (consider transfers that changed the POU, rentals to the POU etc.)			
	Has this right previously been leased to the bank or in CREP?		x	
7	Injury to other water rights	TOWNER.	SALES III	
	If the POD is through a delivery entity, was consent provided?		na	
	If the POD is through a delivery entity, was holdback required? (percentage in comments)			%
	Any other concerns			
		-		
_		Check	o-cons	
8	Enlargement concerns	box	30-m2	
-	Complete a POU comparison overlap analysis	x		
-	Complete a combined limits review	X	W 113	
\dashv	Complete POD overlap analysis (if there is an overlap add condition to lease)	X	STREET, STREET,	
\rightarrow	Are there overlapping rights that need to be placed in the bank also?	Yes	No	
	Will the place of use continue to receive water? (if yes explain in comments)	×	x	
+	with the place of use continue to receive water: (ii yes explain in comments)	<u> </u> x		
9	Local Public Interest	18-18-11	100	
	Does the processor know of any problems this action will cause for the local public?		х	
\exists				
10	Have you contacted regional office and watermaster for comment/concerns?	x		
	Send the watermaster comment request form or e-mail request	1	na	
1				
11	Area Headgate requirement (write in Comments)	State of		3.5
12				
	Is water right involved in any other department action? Pull file and check database	1		
-+'	() Ownership Change () Transfer () Mitigation () Other - Explain in comments	\perp	X	
	Narrative: The Department received this application on October 13, 2020. This is for the 2021- 2025			


Narrative: The Department received this application on October 13, 2020. This is for the 2021- 2025 seasons. The application was signed by the current owner, Darrin Teeter. Mr Teeter would like to place the entire right in the Bank. This right was decreed in 2009. This water right was originally for irrigation for farm land before it was subdivided. Aerial imagery suggests some irrigation took place in 2018. There is a SD card in the file that shows attempts to irrigate the land in 2020. There is no crop planted, just sage brush. According to ArcMap, Water right 22-13808 has the same POD. The POU overlaps with water rights owned by the Ironwood Subdivision and Garden Water Co. LTD, but I don't believe it has been co-mingled. These entities supply the water for the lots in the subdivision. Mr. Teeter was quitclaimed the water right in 2011, no land was conveyed. This water right is currently NOT within a WD.




2020 Sentinel Imagery June 11




June 2, 2019




July 4, 2020




July 14, 2020




June 27, 2019



July 20, 2019




May 6, 2018




May 26, 2018



June 2, 2018



June 12, 2018



July 2, 2018